

West Hayden Island Annexation Public Hearing

Planning and Sustainability Commission November 15, 2012

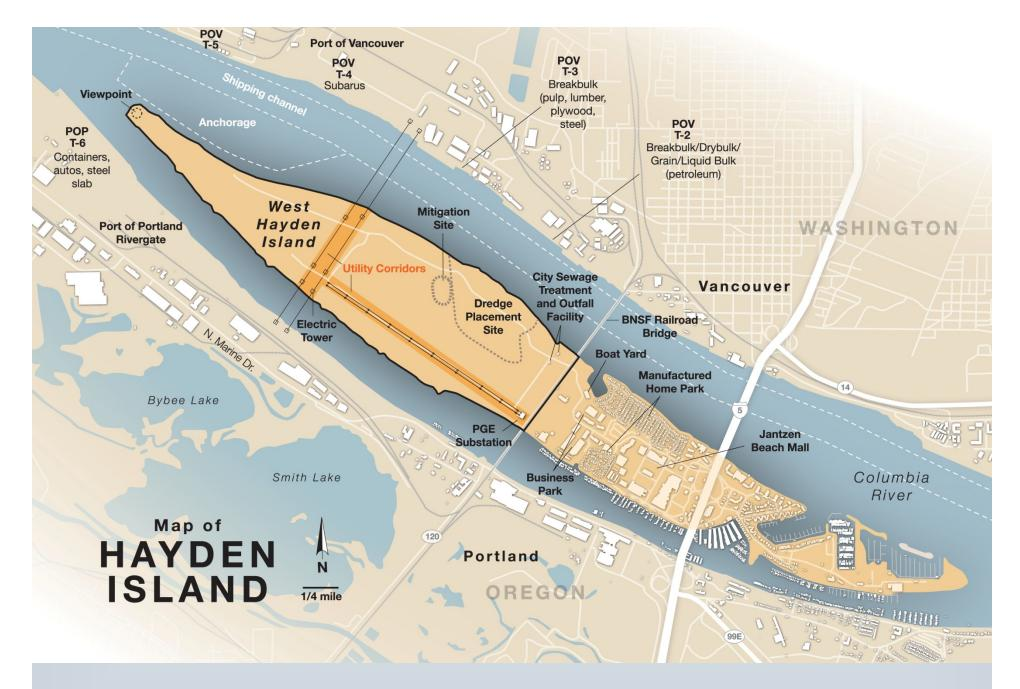




Public hearing to consider annexation of West Hayden Island, adoption of related Comprehensive Plan and Zoning, and IGA











Project Process

- 2008: City initiated project due to CRC and Hayden Island Plan, project scoping
- 2009: IGA with Port, Community Working Group
- **2010:** Foundation Studies, Resolution 36805, Revised IGA, WHI AC formed, public involvement summit meeting
- 2011: WHI AC meetings, additional study scopes and consultant hiring, Concept Plan, open houses, Council briefing
- **2012:** Additional studies completed (Cost/benefit, harbor lands inventory, natural resources, health report etc.), WHI AC meetings, open houses, PSC briefings, draft annexation proposal per Resolution 36805





Public Involvement & Input

- 22 Advisory Committee meetings
- 40 neighborhood group and homeowner association meetings
- 15 meetings with other interest groups
- 9 open houses and on-island open office hour days
- 20 other public staff presentations, briefings, technical work sessions, tours, etc.





Advisory Committee

- Susan Barnes, Oregon Department of Fish and Wildlife
- Andrew Colas, Colas Construction, NAMC
- Andy Cotugno, METRO
- Pam Ferguson, Island Resident
- Don Hanson, BPS Planning & Sustainability Commission
- Chris Hathaway, Lower Columbia River Estuary Partnership
- Brian Owendoff, Portland Business Alliance
- Emily Roth, Portland Parks and Recreation
- Sam Ruda, Port of Portland
- Bob Sallinger, Audubon Society (resigned 6/12)
- Bob Tackett, NW Labor Council
- Victor Viets, Island Resident



Resolution 36805

- Directed BPS to develop a proposal for annexation of WHI
- Directed BPS to develop a concept plan to protect at least 500 acres of open space, and identify no more than 300 acres for future deep water marine terminal





Resolution 36805


Directed additional studies, including:

- Access plans and traffic impacts
- Land management options (for open space)
- International operational/site design best practices (to reduce the footprint)
- Port-to-Port coordination opportunities
- Benefit-Cost Analysis
- Harbor Land Inventory



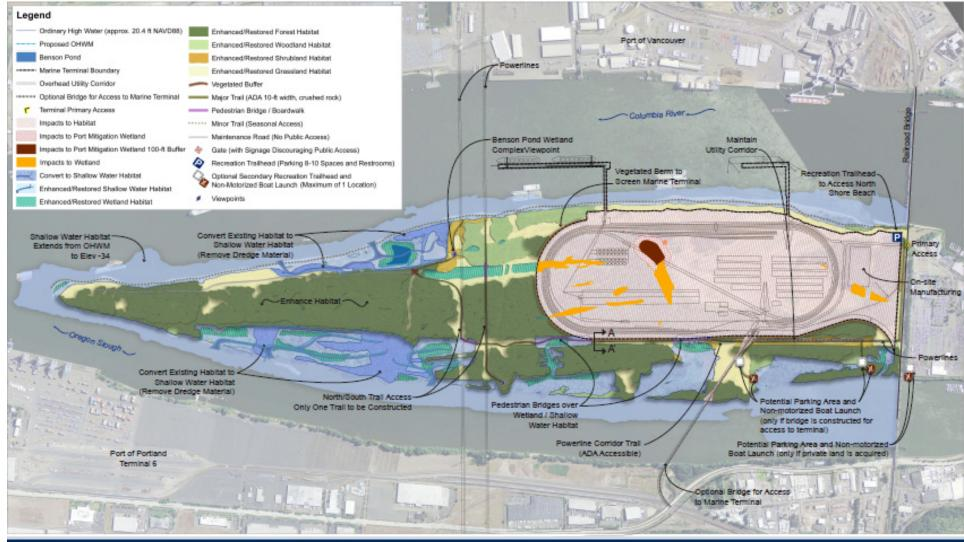








WHI Concept Plan





What will the Proposed Plan include?

1)Zoning (Plan District)

2)Comprehensive Plan Designations

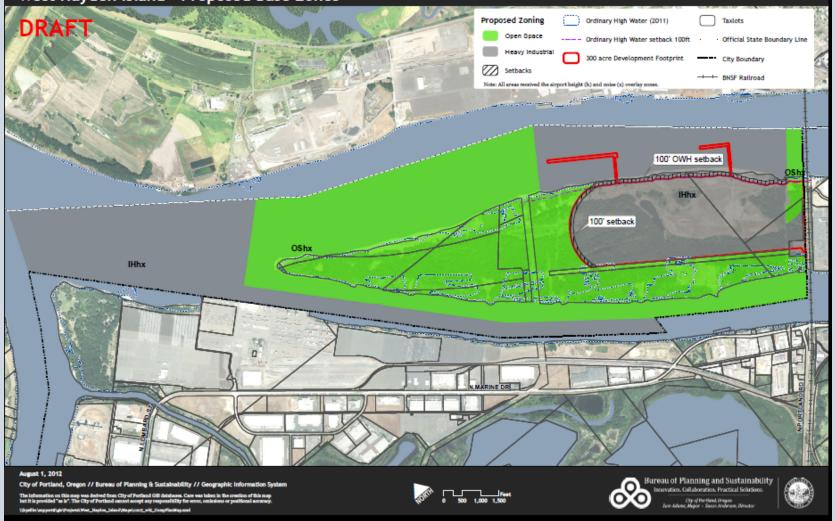
- 3) Transportation Systems Plan Amendments
- 4) Ordinance for Annexation
 - (including boundaries and legal description)
- 5)Intergovernmental Agreement
- 6)Technical Reports





Zoning Map

West Hayden Island - Proposed Base Zones







Zoning Proposal

- Industrial designation (IH) on 300 acres
- Use limited: "Deep Water Marine Terminal"
- Open Space designation on 500+ acres
- Limited parks/open space uses per concept plan (trails, trailhead, non-motorized boat launch
- Natural area focus, future mitigation projects anticipated
- Utility corridors allowed w/in existing easements, maintenance roads to serve utility corridors/uses





Zoning Proposal

- Special setbacks & buffers
- Cap on the number of heavy trucks at 175/day
- Special environmental standards





Intergovernmental Agreement

Transportation

- North Hayden Island Drive reclassification and reconstruction
- City cost sharing up to \$5.25 million
- Port obligation for remainder
- Re-open agreement if no CRC
- Advocate for regional freight rail improvements





Transportation Impacts





Intergovernmental Agreement

Natural Resources Mitigation:

- Agreement to retain OS zoning in the future
- Shallow Water and Wetlands identify next steps and City/Port roles for state/federal permit discussion (minimum mitigation stated in IGA)
- Forest Planting on Government Island and invasive species control on both Government Island and WHI
- Grassland Contribution to Western Meadowlark conservation
- Follow-up additional master planning for 500 acres





Intergovernmental Agreement

Community Impacts:

- Commitment to on-site Best Management Practices (BMPs)
- Additional security services
- Community benefit grant fund
- Sequence for future health analysis/HIA
- Forested buffer between residential/industrial
- Recreational improvements, trails (\$1.7 million)
- Street improvements buffers, sidewalk, bike corridors, crosswalks
- Ongoing Good Neighbor Committee/AC





What has happened since the release of the Proposed Draft on August 14?

- Four AC work sessions: Transportation, Finance, Natural Resources and Health
- Two open houses and one general AC meeting
- Health report completed + PSC discussion on 11/13
- Mayor's proposal
 - 1. \$20.5M forest mitigation package
 - 2. \$3.6M program for manufactured home park
 - 3. Acquisition of additional park land on Hayden island
 - 4. Community Fund increase to \$100k/yr





Next Steps

- Advisory Committee final report
- Planning and Sustainability Commission Work Session 11/27
- Discuss recommended revisions to proposal
- PSC recommendation to Council







