

# N/NE QUADRANT & I-5 BROADWAY/WEIDLER PLANS Planning and Sustainability Commission Hearing September 11, 2012



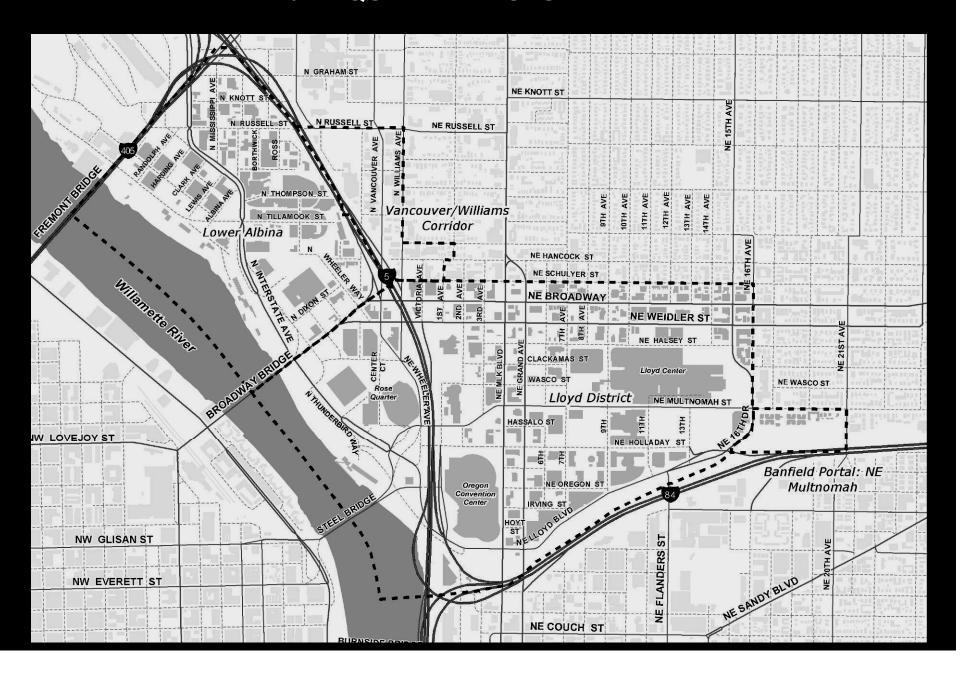




#### **AGENDA**

- 1. Introduction and Request of Commission
- 2. N/NE Quadrant Highlights and Amendment
- 3. I-5 Broadway/Weidler Interchange Facility Plan Highlights
- 4. Stakeholder Advisory Committee Recommendations
- 5. Commission Q and A
- 6. Public Testimony
- 7. Close Record Commission Discussion
- 8. Action or postpone to 9/25 Work Session

### **N/NE QUADRANT STUDY AREA**



#### **PURPOSE: UPDATE 1988 CENTRAL CITY PLAN**

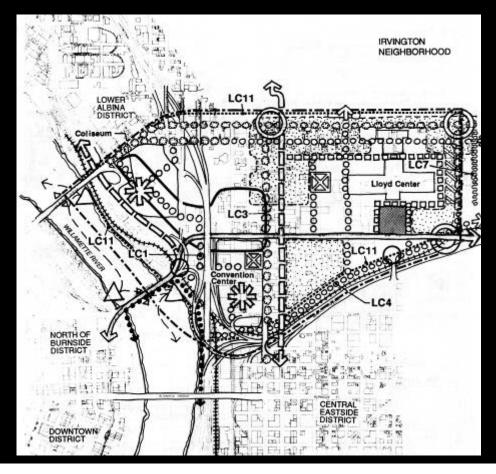


#### **LOWER ALBINA**

"strengthen the economic development of the area as an industrial employment area"

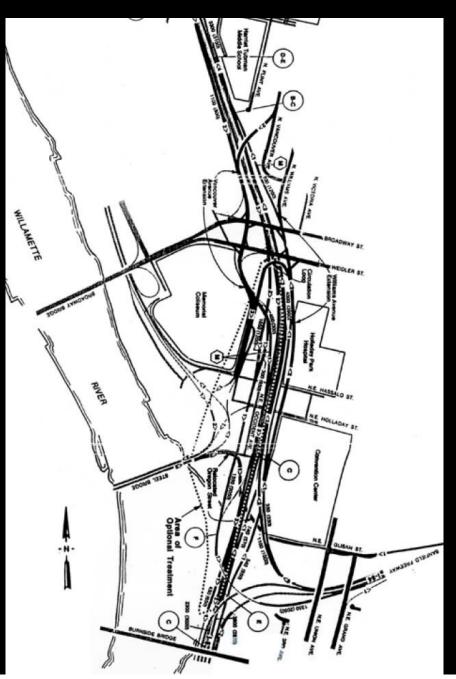
### **LLOYD DISTRICT**

"eastern anchor of Central City retailing and locate highest density new development in areas served by light rail"



# PURPOSE: ADDRESS I-5 BROADWAY/WEIDLER INTERCHANGE





#### **PROCESS**

PROJECT TIMELINE							
September 2010	Fall 2010	Winter 2010	Spring/Summer 2011	Fall/Winter 2011/2012	Spring/Summer 2012	Fall 2012	
Project Start-up	Background and Existing Conditions	Set Project Goals and Scope Identify Issues, Opportunities and Constraints	Develop Concept Alternatives	Select Preferred Concept	Develop Plan	Adoption/ Approval Process	
PUBLIC EVENTS							
	Community Walks September 2010	Public Open House November 2010	Charrettes February/April 2011 Public Open House June 2011	Public Open House February 2012	Extended Public Comments SAC Meetings June 2012	Planning & Sustainability Commission September 2012 City Council October 2012	

#### **Meetings and Events**

40				_			
19		$\Delta$	m	$\boldsymbol{\Delta}$	- 1	ın	as
J				U		ш	yu


- 14 SAC subcommittee meetings
- 4 Open Houses
- 2 Charrettes
- **3** Community Walks
- ~85 Other community and stakeholder meetings

Total attendance estimate: ~2,800 people

#### **REQUEST OF PLANNING & SUSTAINABILITY COMMISSION**

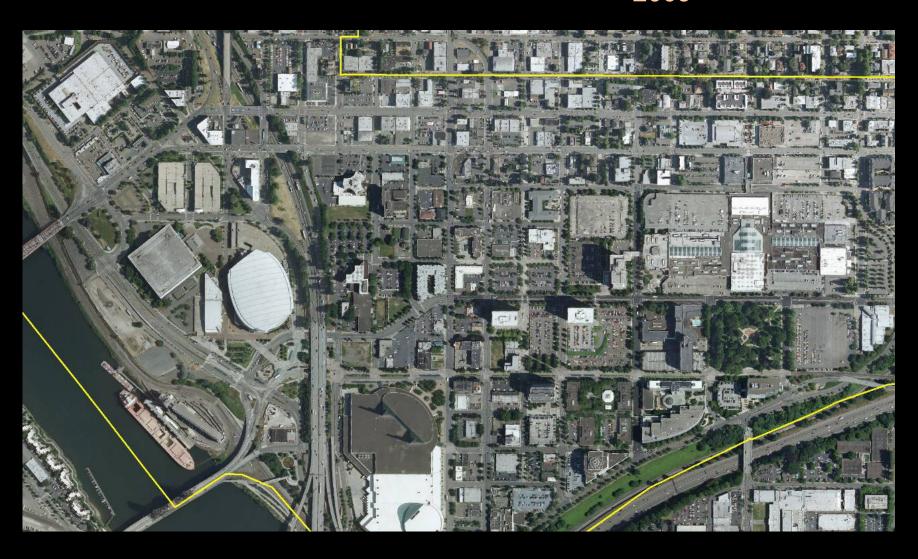
#### Recommend that City Council:


- a) Adopt the N/NE Quadrant Plan (by resolution)
- b) Direct BPS to complete CC2035 (other quadrants)
- c) Recommend that the OTC adopt the I-5 Broadway/Weidler Facility Plan
- d) Direct PBOT to work with ODOT to:
  - a) seek funding to implement the Facility Plan and
  - b) implement near-term safety improvements in the vicinity of the interchange



# N/NE QUADRANT: 60 YEARS OF CHANGE

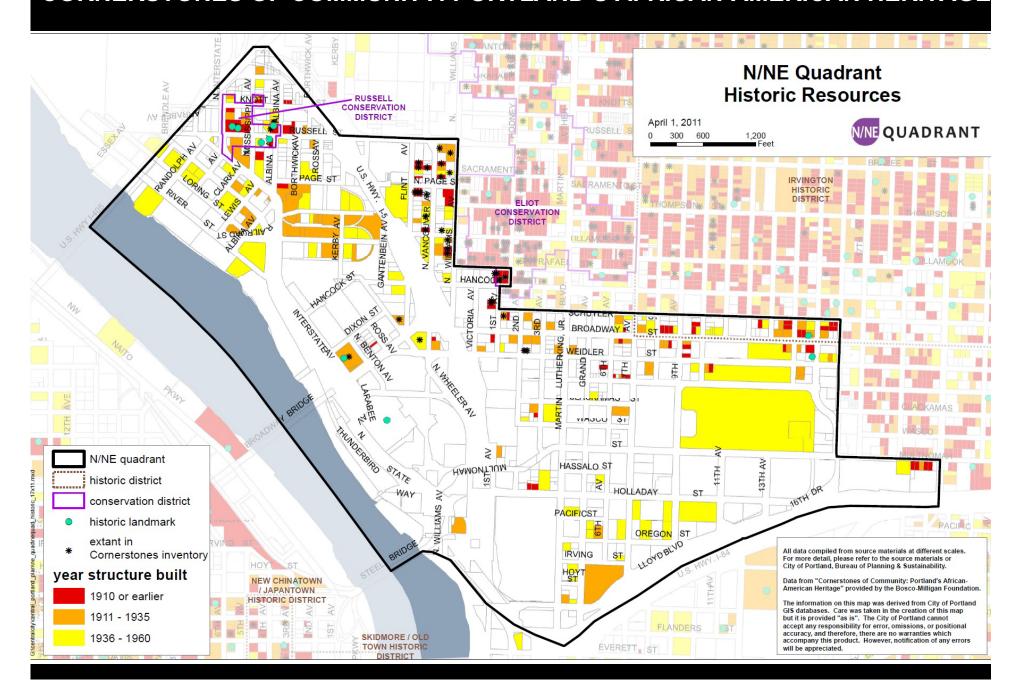
# 2009





I-5 Construction at the I-84 Interchange, 1962

#### CORNERSTONES OF COMMUNITY: PORTLAND'S AFRICAN-AMERICAN HERITAGE

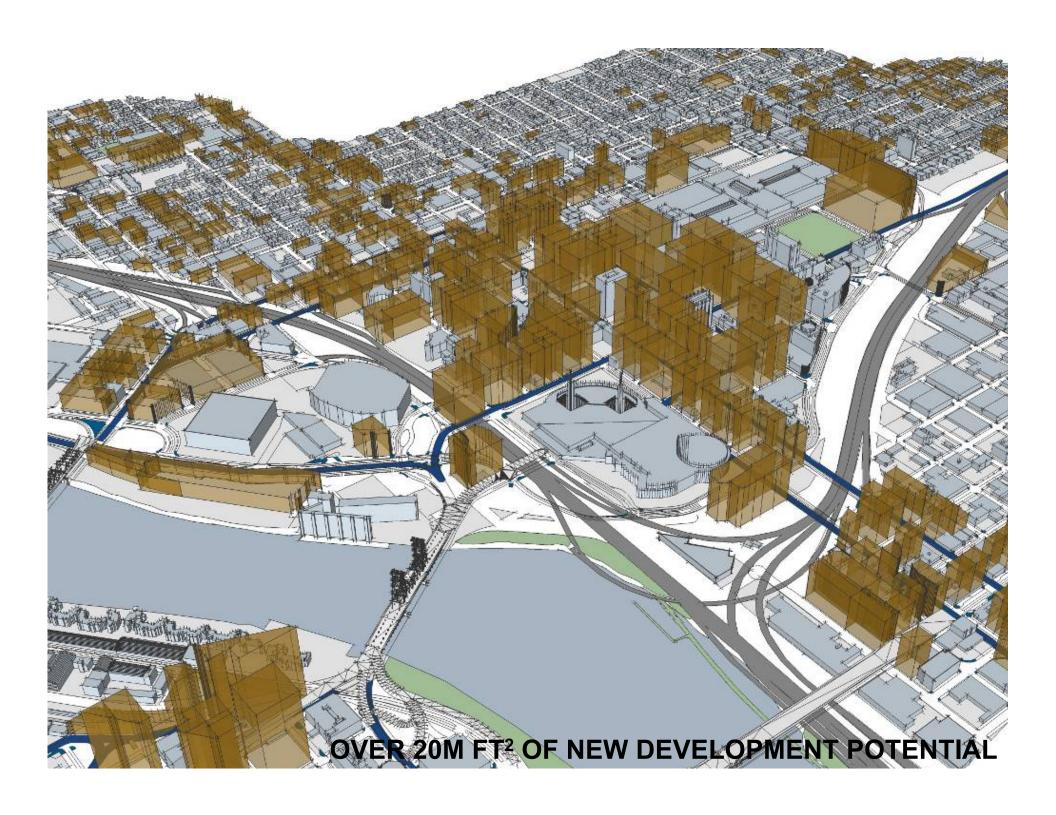


#### **IN YOUR PACKETS**

- Staff Memo
- Stakeholder Advisory Committee Recommendations
- N/Ne Quadrant Plan Proposed Draft
- I-5 Broadway/Weidler Interchange Improvements Facility Plan Draft

#### CHAPTER 2: KEY ISSUES AND CHALLENGES

- Urban vibrancy and vitality
  - -Desire for more housing, improved amenities like open space and pedestrian friendly urban form
- Economic prosperity
  - -Employment and business growth
- Human and Environmental Health
  - -Air quality, green infrastructure, opportunities to improve habitat
- Balance and Equity
  - -Respect cultural heritage; grow while retaining existing residents and businesses and culturally significant buildings
- Connectivity and access
  - -Address transportation barriers
  - -Freeway safety and operational issues

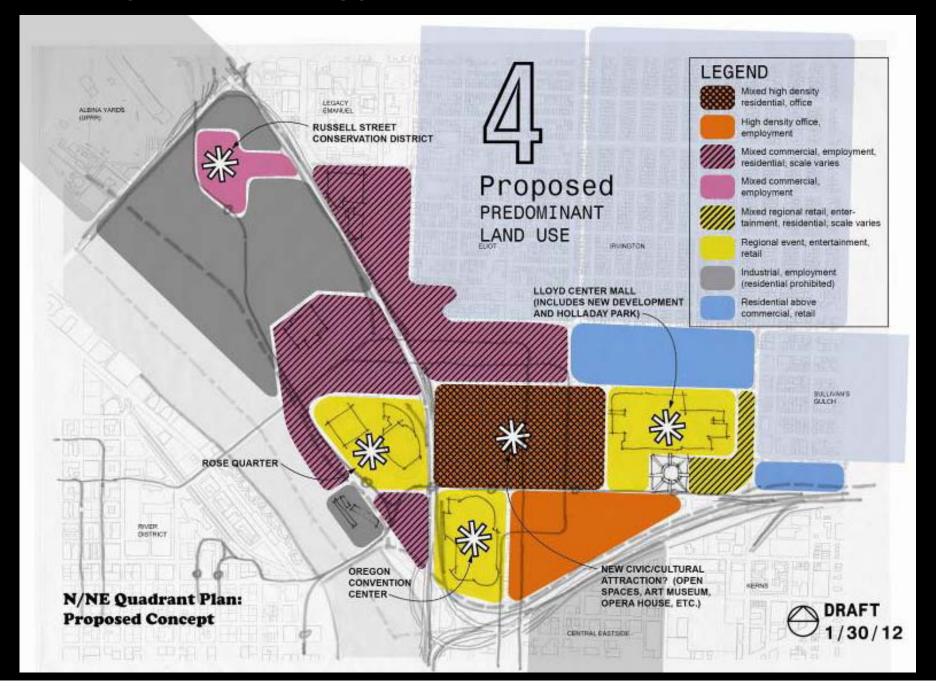


### **CHAPTER 2: N/NE QUADRANT CONCEPT**

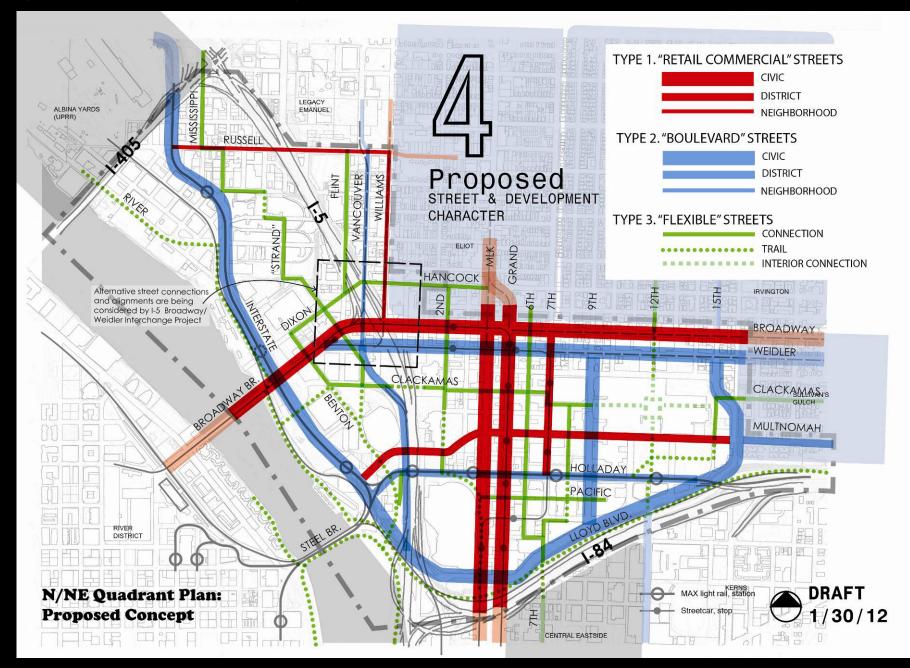
#### **FOUR LAYERS:**

- 1. Predominant Land Use
- 2. Street And Development Character
- 3. Open Space
- 4. Green Systems

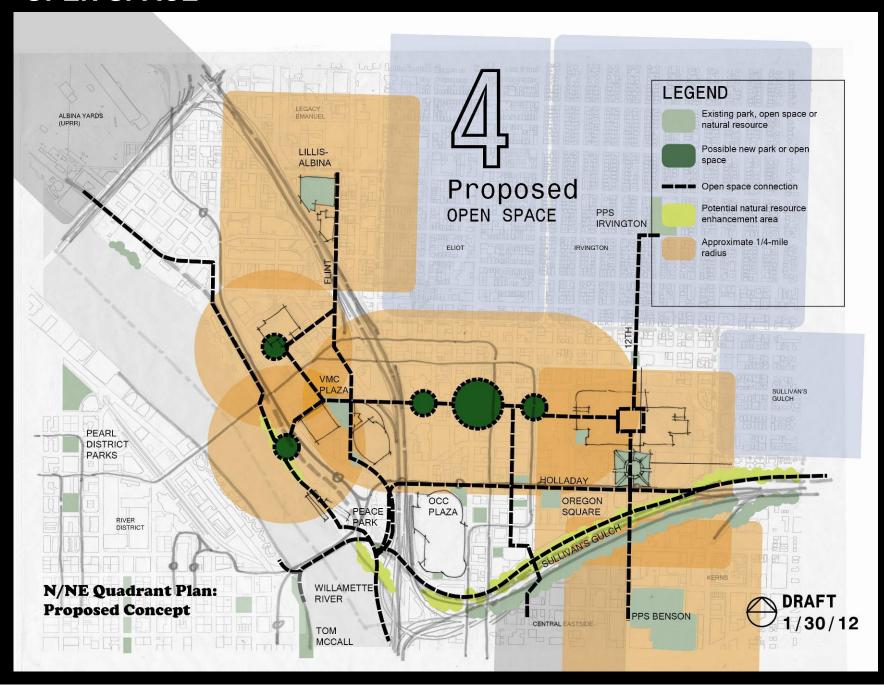
### PREDOMINANT LAND USE



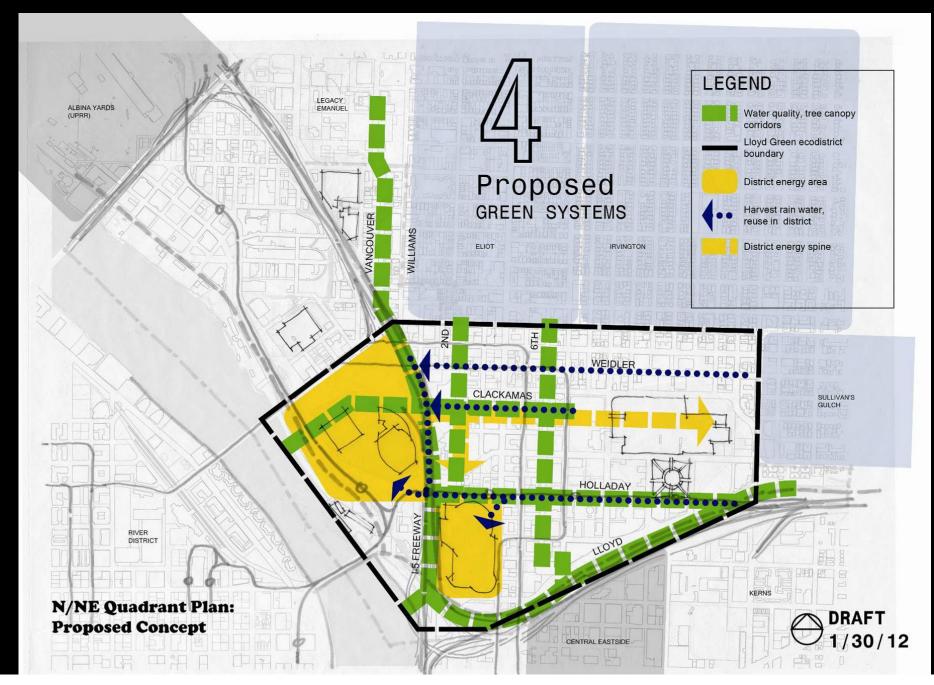
### STREET AND DEVELOPMENT CHARACTER



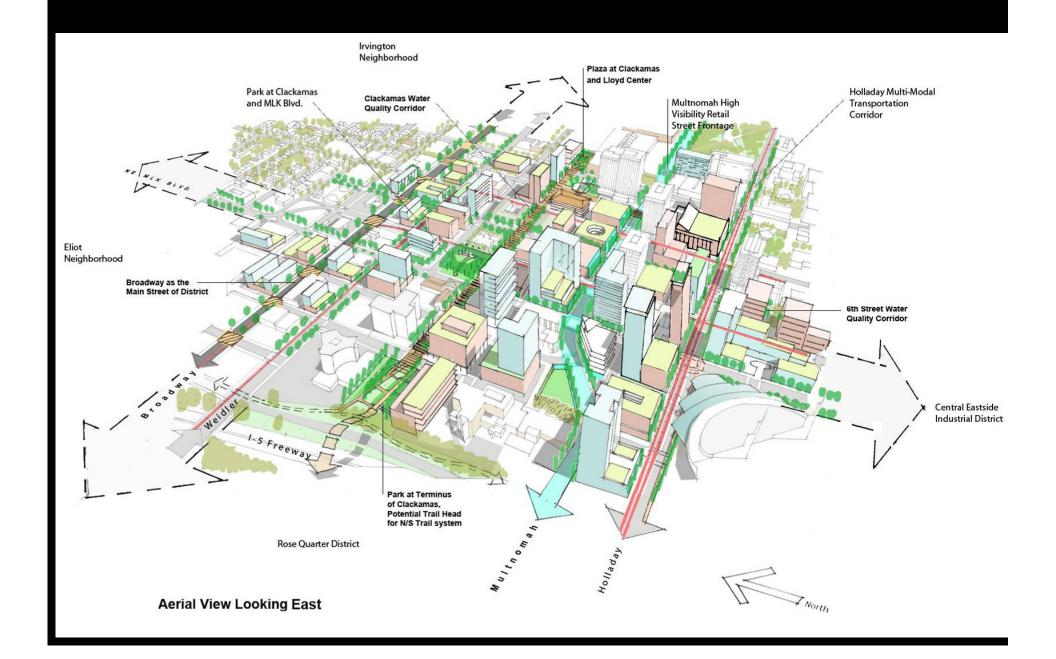
## **OPEN SPACE**



## **GREEN SYSTEMS**



# **CONCEPT RENDERING – LLOYD DISTRICT**



#### **CHAPTER 3: GOALS, POLICIES AND ACTIONS**

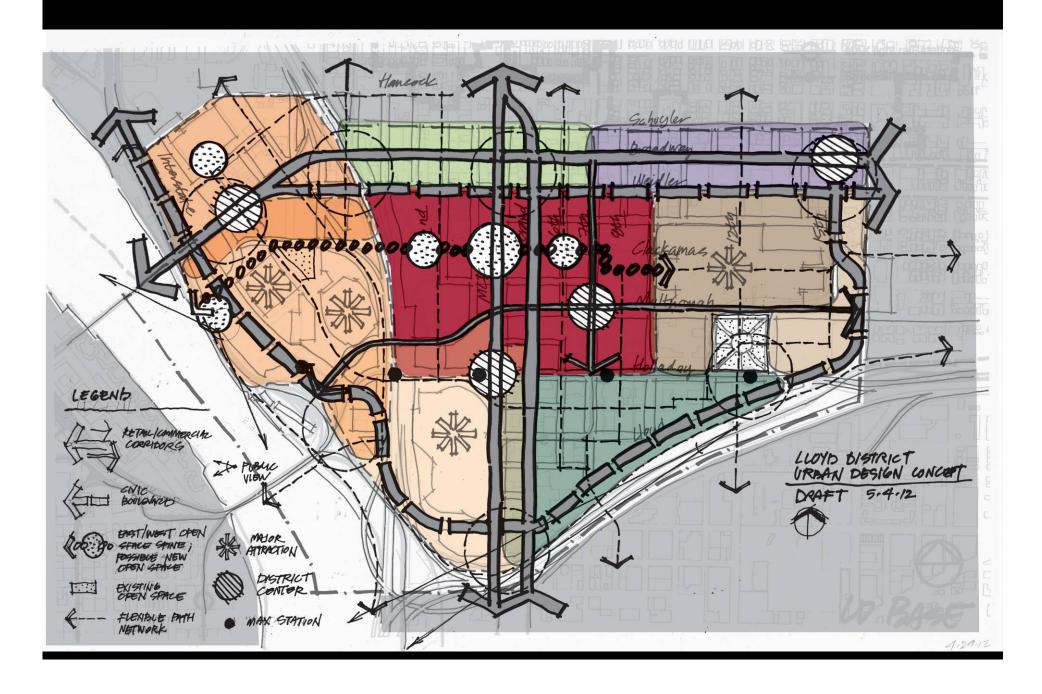
#### **LLOYD DISTRICT**

- District Goal
- Concept Diagram
- Policies
  - Regional Center: Economy and Innovation
  - Housing and Neighborhoods
  - Transportation
  - Urban Design
  - Environment
- Performance Targets
- Implementation Actions

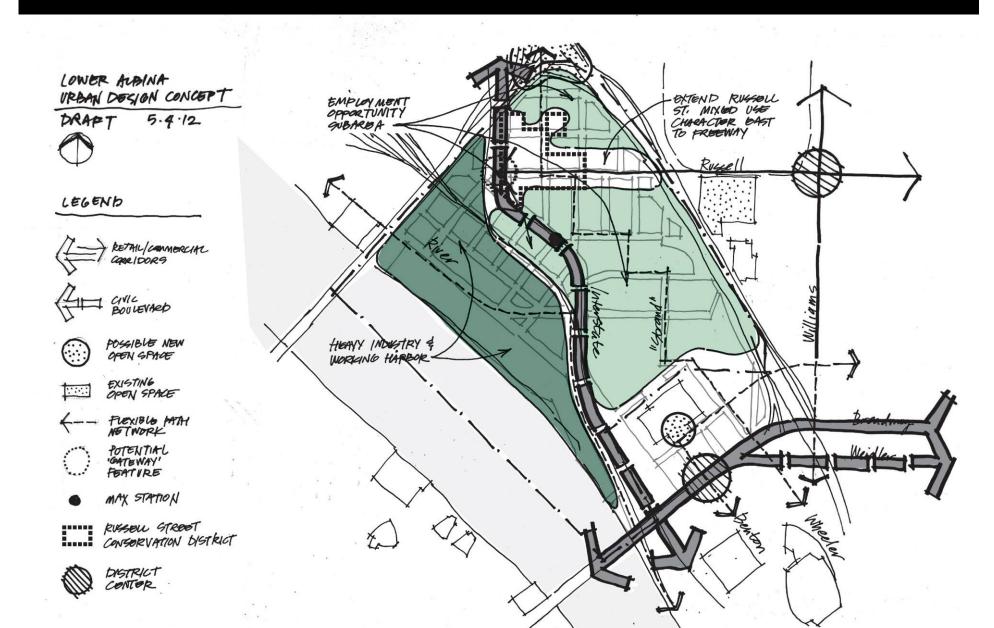
#### **LOWER ALBINA**

- District Goal
- Concept Diagram
- Policies
  - Regional Center: Industrial and Employment Sanctuary
  - Transportation
  - Urban Design
  - Environment
- Performance Targets
- Implementation Actions

### **CHAPTER 3: LLOYD DISTRICT CONCEPT**

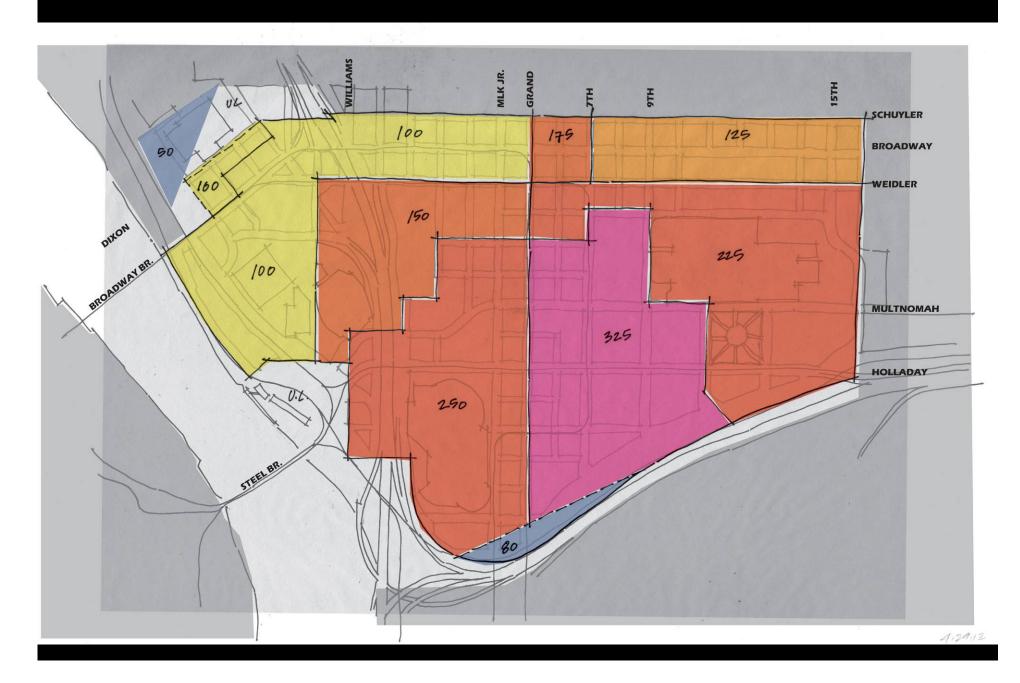


#### **CHAPTER 3: LOWER ALBINA CONCEPT**

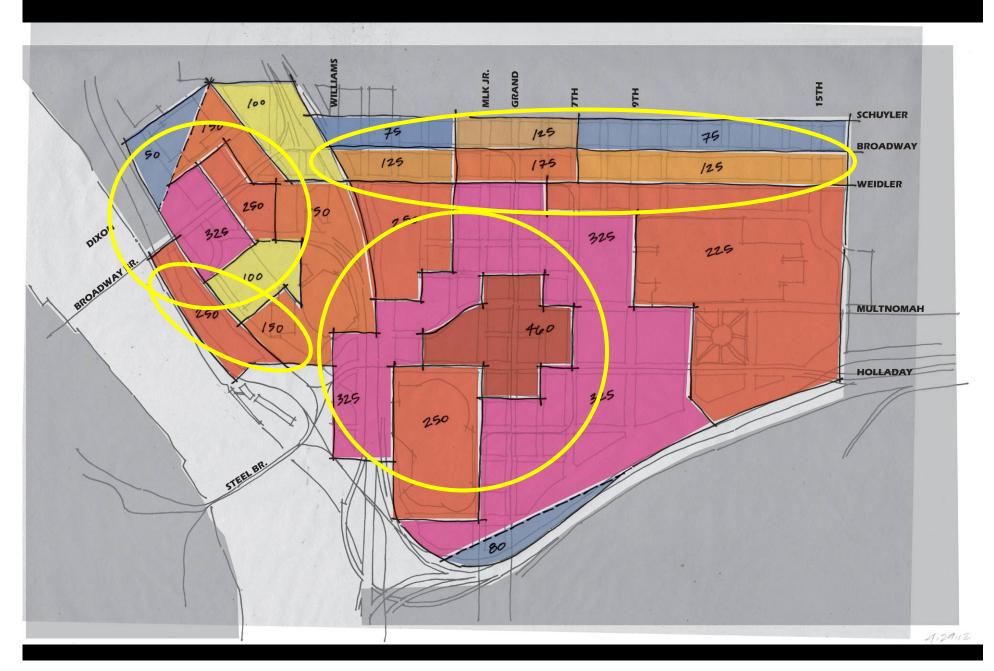


#### **EXISTING ZONING DESIGNATIONS & PROPOSED CHANGES** Medium Density Multi-Dwelling Open Space Mixed Commercial Residential 1,000 areas where comp plan Residential Farming General Commercial High Density Multi-Dwelling Single Dwelling Residential 20,000 Central Commercial Central Multi-Dwelling Residential Single Dwelling Residential 10,000 General Employment 1 Institutional Residential General Employment 2 Single Dwelling Residential 7,000 Neighborhood Commercial 1 Single Dwelling Residential 5,000 Central Employment Planning & Sustainability Neighborhood Commercial 2 Single Dwelling Residential 2,500 General Industrial 1 Office Commercial 1 Multi-Dwelling Residential 3,000 General Industrial 2 Office Commercial 2 Low Density Multi-Dwelling Residential 2,000 Heavy Industrial Storefront Commercial IG1s IG1is CXdgs EXd IG1

# **EXISTING HEIGHT LIMITS (including bonuses)**



# PROPOSED HEIGHT LIMITS (including bonuses)



# PROPOSED MAXIMUM HEIGHTS LOOKING SOUTH

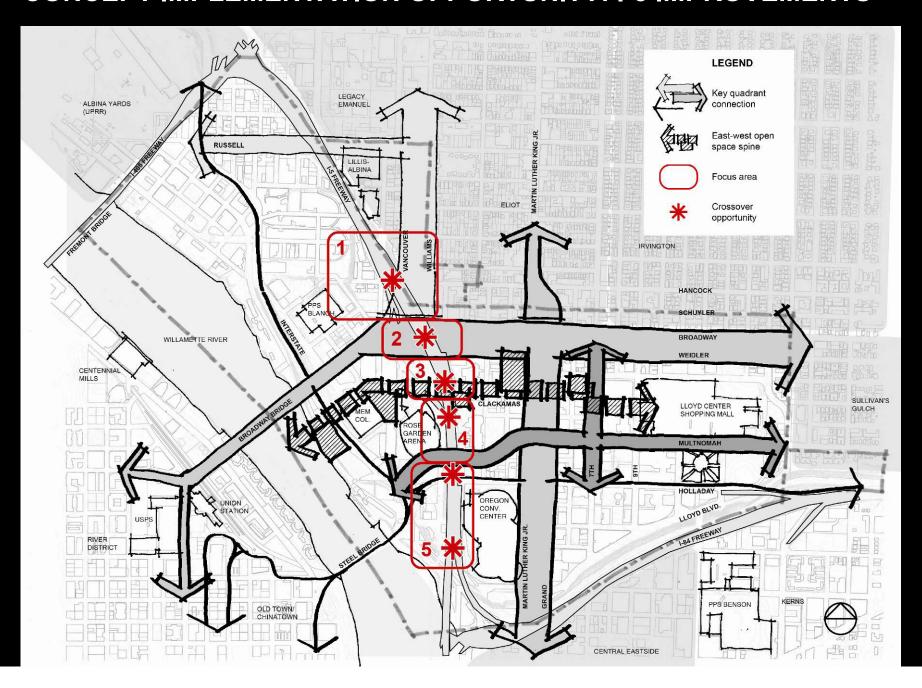


# N/NE QUADRANT DEVELOPMENT MIX TO MEET 2035 TARGETS

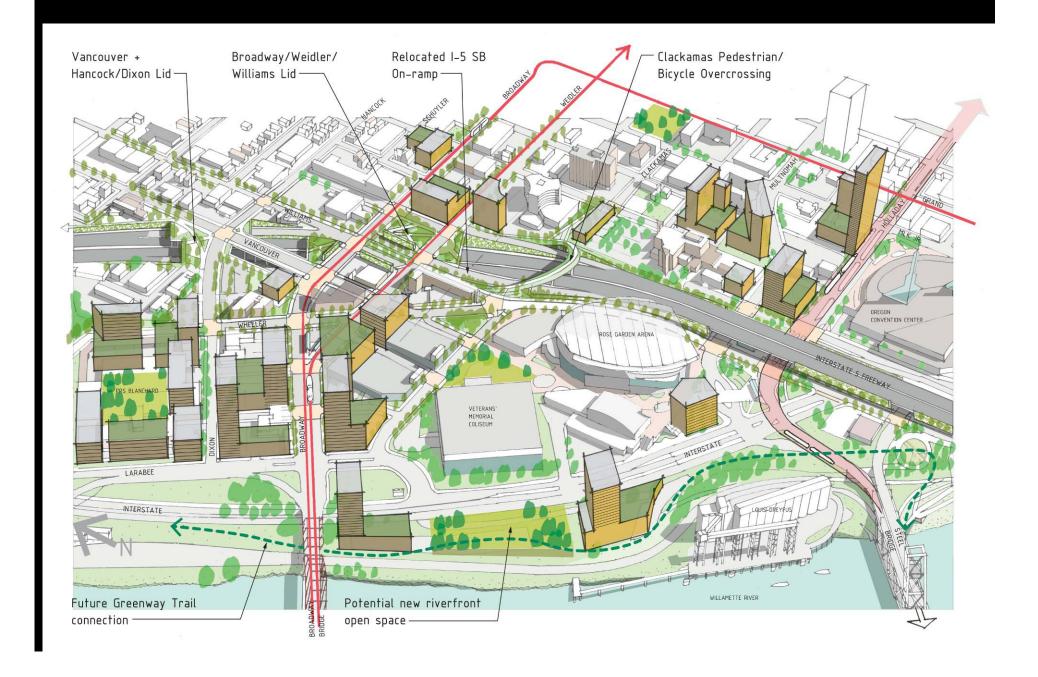


Lloyd District: 5,000 New Housing Units and 10,000 New Jobs

### **CONCEPT IMPLEMENTATION OPPORTUNITY: I-5 IMPROVEMENTS**



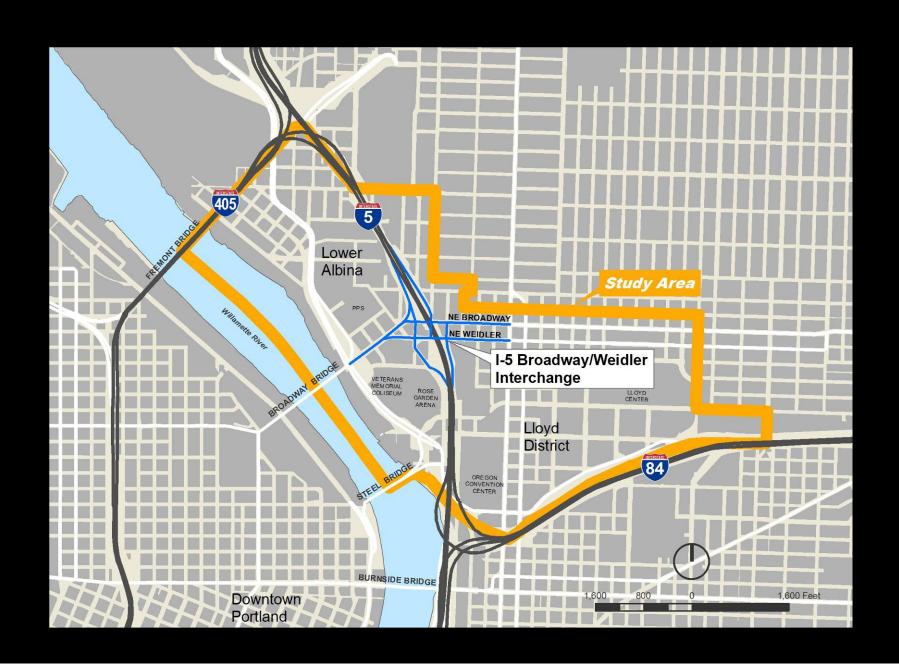
### **CONCEPT IMPLEMENTATION OPPORTUNITY: I-5 IMPROVEMENTS**



#### I-5 BROADWAY/WEIDLER FACILITY PLAN OVERVIEW

- History and Purpose
- Land Use and Transportation Connections
- Recommended Concepts and Elements
- Implementation Actions

### **STUDY AREA**



#### **INTRODUCTION TO THE HISTORY OF I-5**






- I-5 opened in 1966, when:
  - the population of the metro area was less than 1 million
  - average daily traffic on I-5 was 66,000 vehicles per day (VPD) in both directions

## PROJECT PURPOSE pg.2

- Highest crash rates in the State
- Short weaving sections
- Improve interface with local streets
- Improve bike safety and mobility
- Increase pedestrian connectivity
- Top 60 national freight bottleneck (FHWA)



#### **PLANNING FRAMEWORK**

# **2007 City/State Planning Exercise**

## I-5: I-84 to I-405 Design Workshop Concept Report



#### **NOVEMBER 2007**

#### PREPARED FOR



#### PREPARED BY



#### IN ASSOCIATION WITH

Joel Leisch Parisi Associates Transportation Consulting Mayer/Reed

#### IN PARTNERSHIP WITH





#### PROJECT OUTREACH/DEVELOPMENT TIMELINE

		Z	
Ap	r	il	
20			
			4

Freeway Interchange Charrette

May 2011 Narrow Concepts from 70+ to 13

July 2011 Narrow Concepts from 13 to 6

Feb. 2012

SAC Support for Hybrid Base

March 2012 SAC Approval: South of Broadway

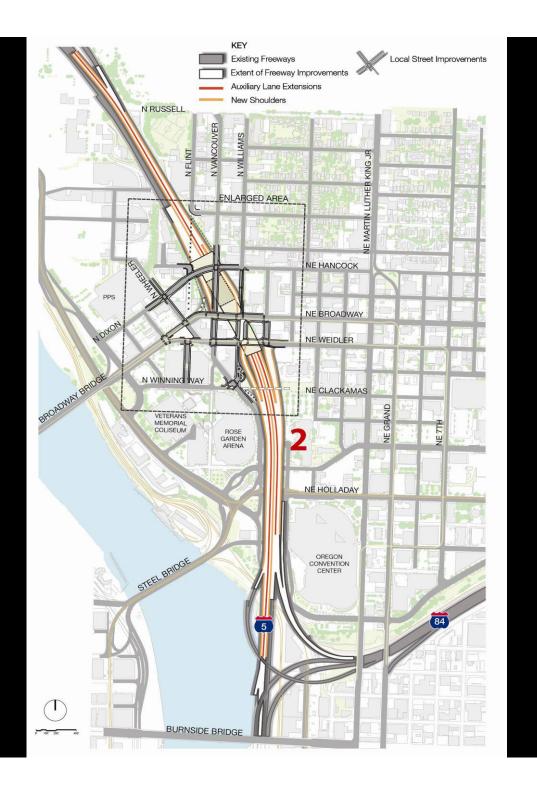
May 2012 SAC Approval: North of Broadway

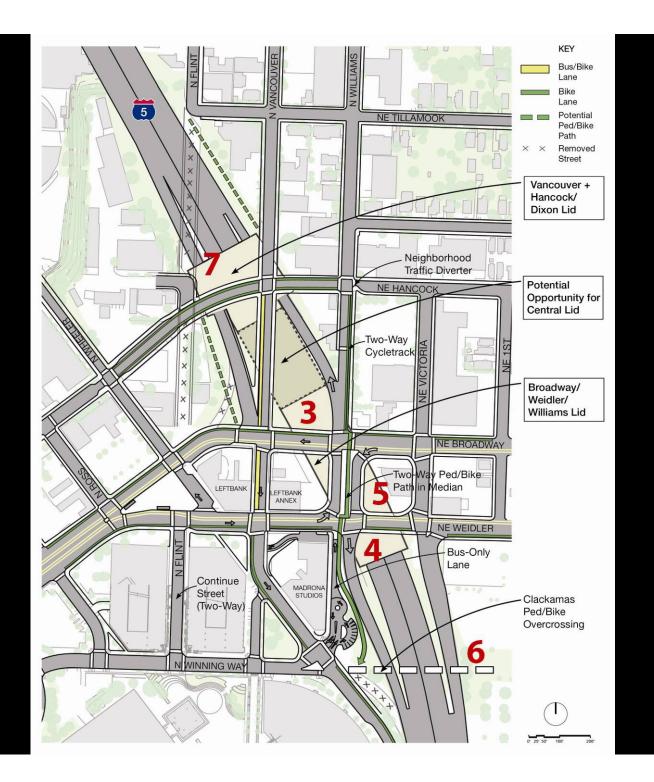
# **EXISTING CONDITIONS**

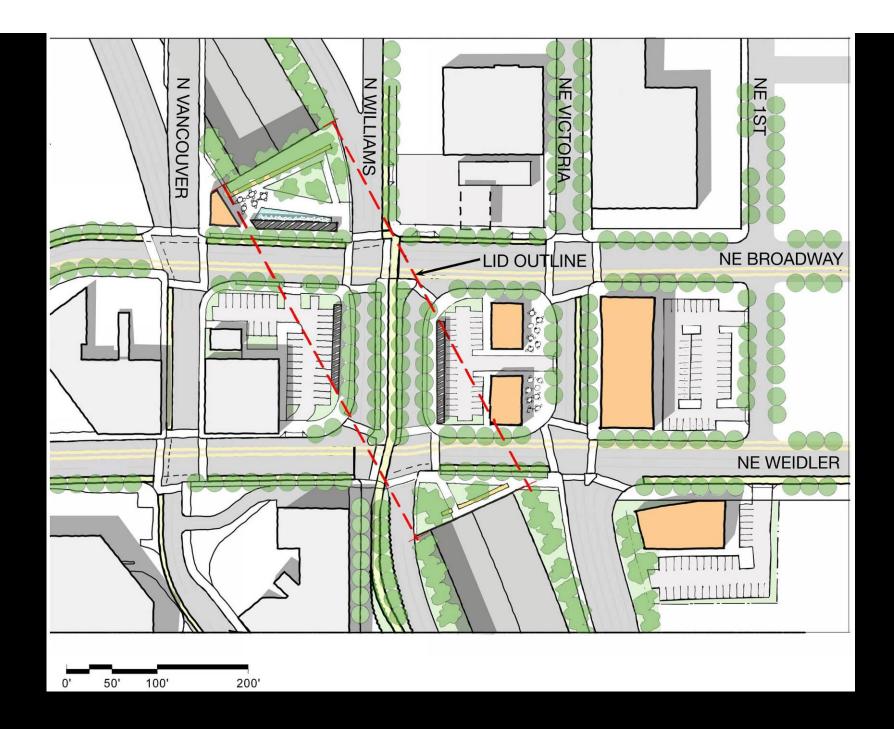


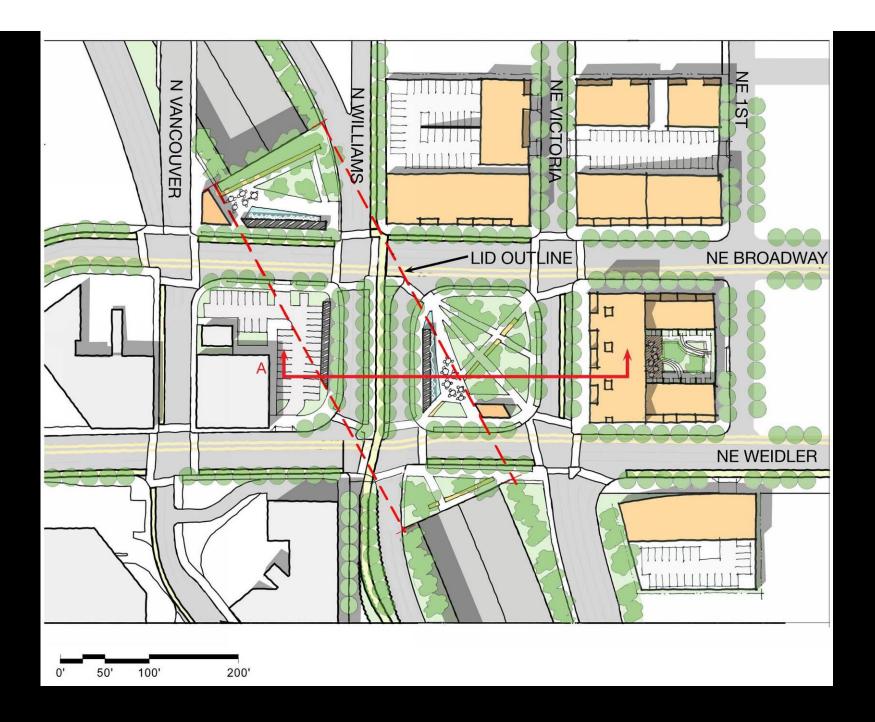
#### FACILITY PLAN ELEMENTS pg.7

- 1. Implement TDM/TSM Measures
- 2. Construct Mainline Safety Elements
- 3. Reconstruct Broadway/Weidler/Williams
- 4. Relocate SB On-Ramp
- 5. Reverse Traffic Flow on Williams
- 6. Clackamas Bike/Ped Overcrossing
- 7. North of Broadway Improvements









# PROPOSED N WILLIAMS OPERATION

Show video: <a href="http://www.portlandoregon.gov/bps/article/405880">http://www.portlandoregon.gov/bps/article/405880</a>

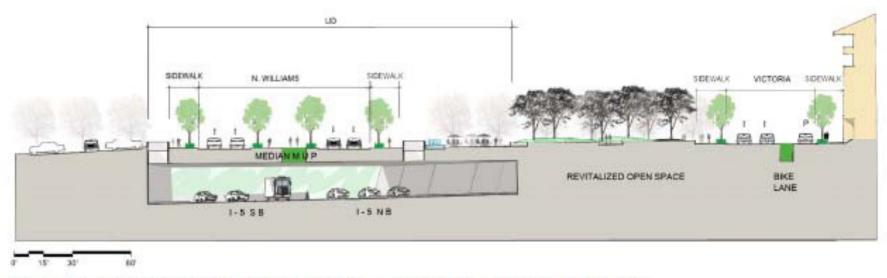


Figure 1: Hybrid Base Project, Cross Section A (illustrative concept drawing)

#### **BENEFITS OF PROJECT**

### **Mainline:**

- More reliability (important to freight)
- Shoulders allow disabled vehicles to be moved out of mainline traffic
- Seismic upgrades to affected bridges
- Projected 30-50% reduction in crashes

#### **BENEFITS OF PROJECT** (CONTINUED)

# Improved Interface between Freeway and Local Streets:

- Improved bike and ped. facilities
- Provides additional bike and ped. route choices for different types of riders
- More connectivity better for good development
- Creates better local street connections
- Lid creates urban design opportunities

# THE LAND USE-TRANSPORTATION CONNECTION pg. 4

### **MMA Designation:**

- Multimodal Infrastructure
  - I-5 Freeway and Local Street Network
  - Four LRT Lines
  - Streetcar: Pearl to CES
  - Eight Tri-Met Bus Lines
  - Major North/South and East/West Bike Routes

#### **NEXT STEPS** pg.10

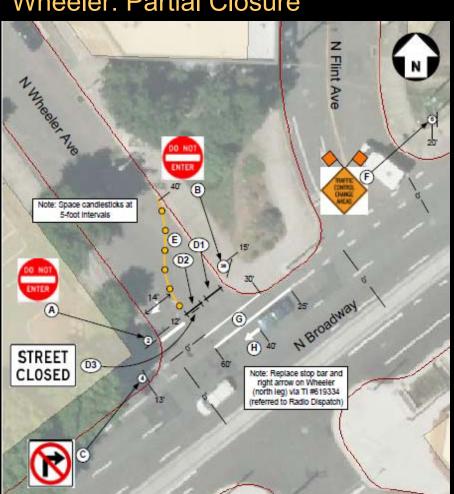
- City/OTC adopt plan
- Near term safety improvements
- Proceed w/preliminary engineering and design coordination issues
  - Egress plan to be refined with Rose Garden and City
  - ODOT/City to do additional outreach
  - Traffic calming for Eliot Neighborhood

# **SHORT AND NEAR TERM IMPROVEMENTS**

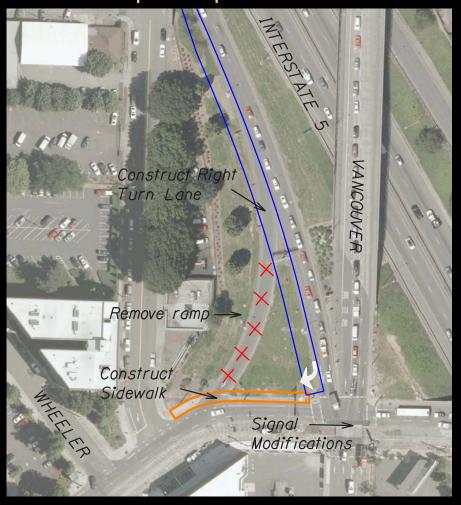


# **SHORT AND NEAR TERM IMPROVEMENTS**

Wheeler: Partial Closure



I-5 SB: Slip Ramp Closure





#### **REQUEST OF PLANNING & SUSTAINABILITY COMMISSION**

#### Recommend that City Council:

- a) Adopt the N/NE Quadrant Plan (by resolution)
- b) Direct BPS to complete CC2035 (other quadrants)
- c) Recommend that the OTC adopt the I-5 Broadway/Weidler Facility Plan
- d) Direct PBOT to work with ODOT to:
  - a) seek funding to implement the Facility Plan and
  - b) implement near-term safety improvements in the vicinity of the interchange

