

## Comprehensive Plan Factual Basis

Planning and Sustainability
Commission
July 10, 2012





# Final Commission Hearing

- Public Participation Report
- Revised Natural Resources Report
- Additional Natural Resources Maps
- Revised Scenic Inventory Map
- Reformatted Buildable Lands Inventory Maps
- Revised Public Facilities Report





#### Portland Plan Public Participation Phase 4 Progress Report

July 10, 2012







Bureau of Planning and Sustainability
Innovation. Collaboration. Practical Solutions.





#### Natural Resources

Features, Functions and Values

Determination of Significance



# Natural Resources Inventory Project Report



RIPARIAN CORRIDORS AND WILDLIFE HABITAT | CITY OF PORTLAND, OREGON



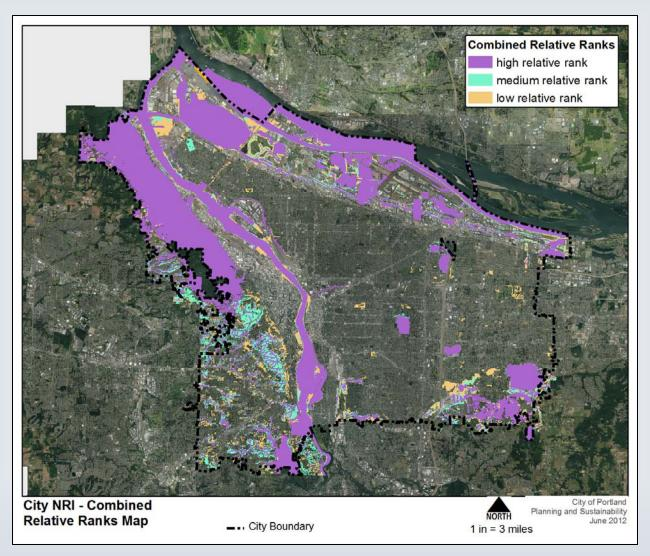
PROJECT REPORT
RECOMMENDED DRAFT, JUNE 2012





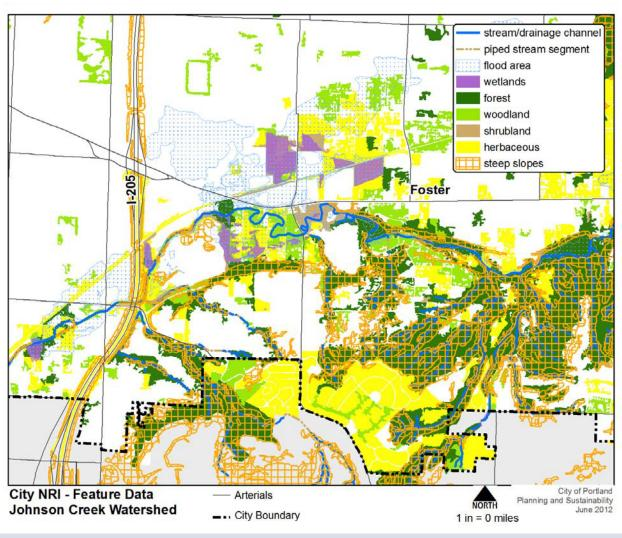


### Natural Resources Inventory Maps

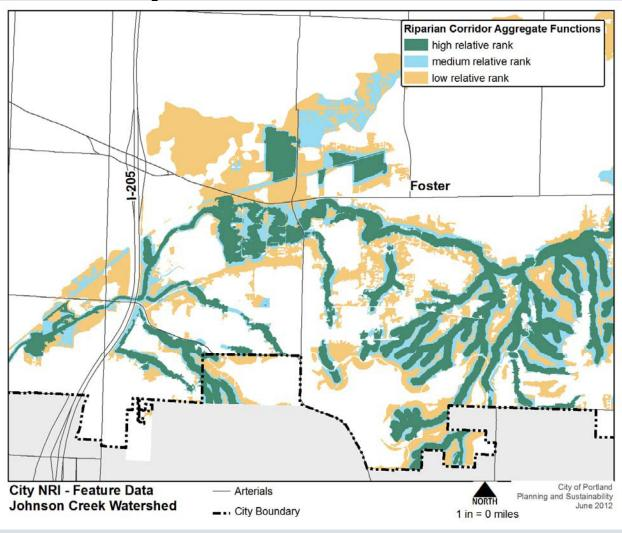




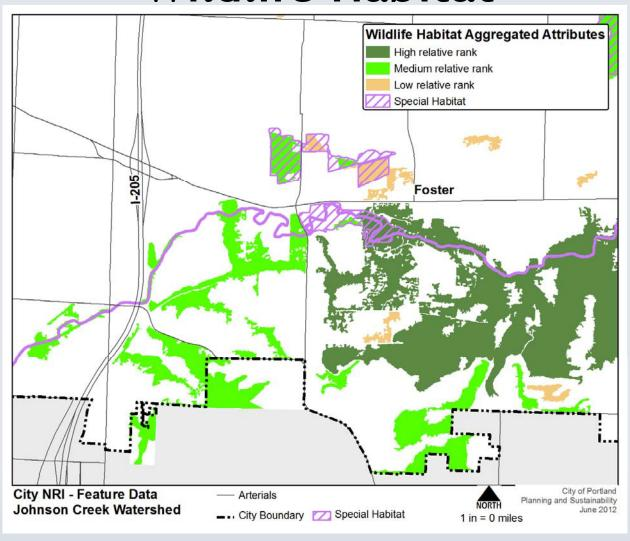
# Natural Resources Inventory Feature Maps



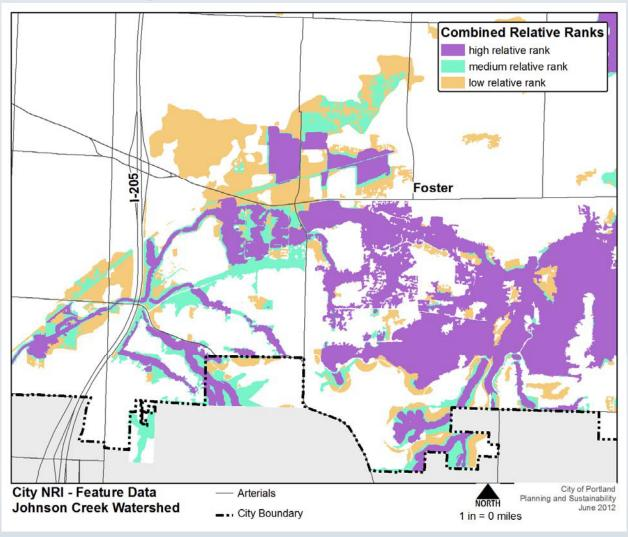
# Natural Resources Inventory Riparian Functions



## Natural Resources Inventory Wildlife Habitat




# Natural Resources Inventory Combined Ranks





### Natural Resources Inventory Maps





# Natural Resources Inventory Q&A





# Scenic Resources Inventory Map



Bureau of Planning and Sustainability
Innovation. Collaboration. Practical Solutions.





#### Other BLI Maps

Exactly The Same Information as Commission Recommended Versions for the Portland Plan, Except:

Now Say "Comprehensive Plan"

Share Same Map Frame


Reorganized into More Logical Sequence





## Public Facilities Report

#### **PORTLAND PLAN**



PLANNING AND SUSTAINABILITY COMMISSION RECOMMENDED DRAFT DECEMBER 14, 2010



City of Portland Bureau of
Planning and Sustainability
Sam Adams, Mayor I Susan Anderson, Director

Bureau of Planning and Sustainability
Innovation. Collaboration. Practical Solutions.



### **Public Testimony**

and

Questions



#### **Motion: Recommend**

- Public Participation Report
- Revised Natural Resources Report
- Additional Natural Resources Maps
- Revised Scenic Inventory Map
- Reformatted Buildable Lands Inventory Maps
- Revised Public Facilities Report

