Cully Main Street and Local Street Plans Implementation Report

Planning and Sustainability Commission Hearing May 22, 2012







Desired Outcomes of the Cully Main Street and Local Street Plans Project

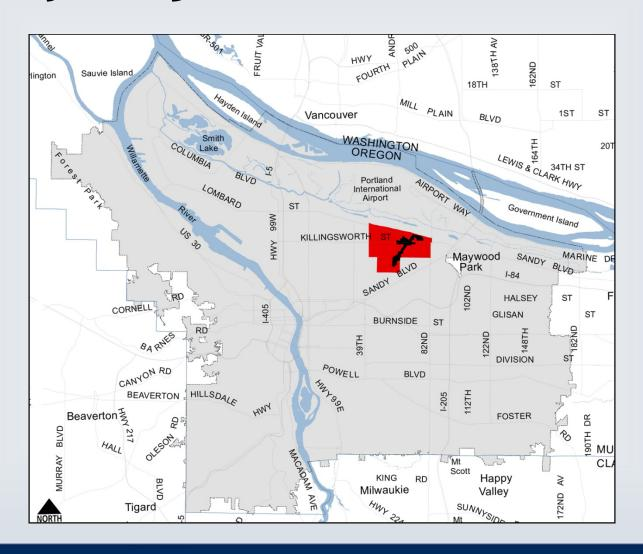
- A land use pattern for a thriving local-serving Cully Blvd. main street
- A local street plan and strategies to improve safety and accessibility







Cully Project Area in Portland





Existing Conditions

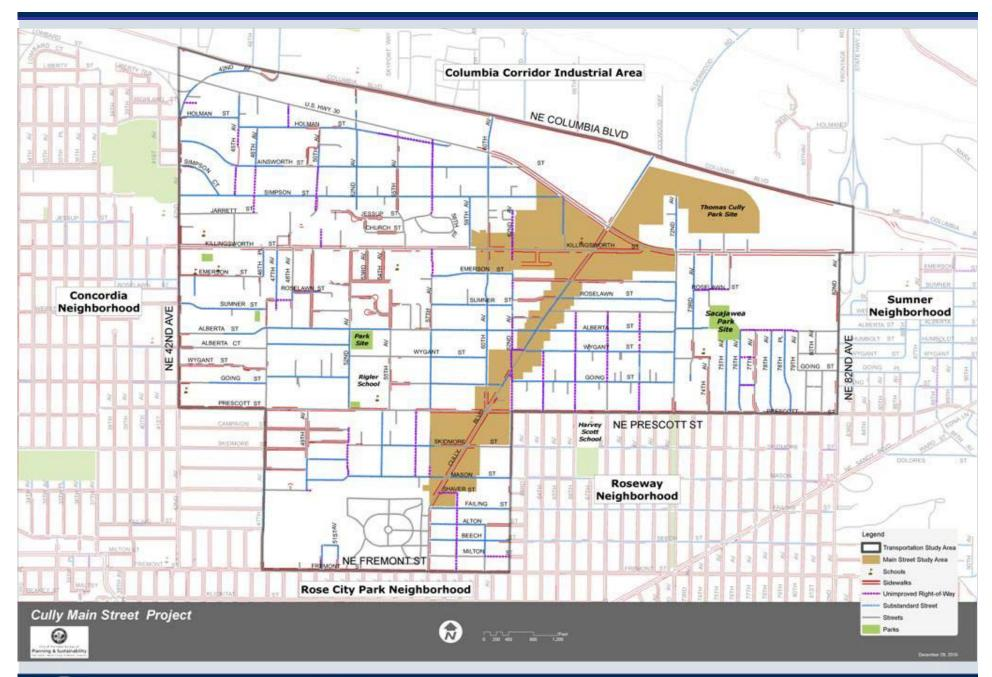














Outreach and Engagement

- Roll and stroll event
- Open house and community workshop
- Other activities
- Project Working Group (PWG)
- Widespread notification



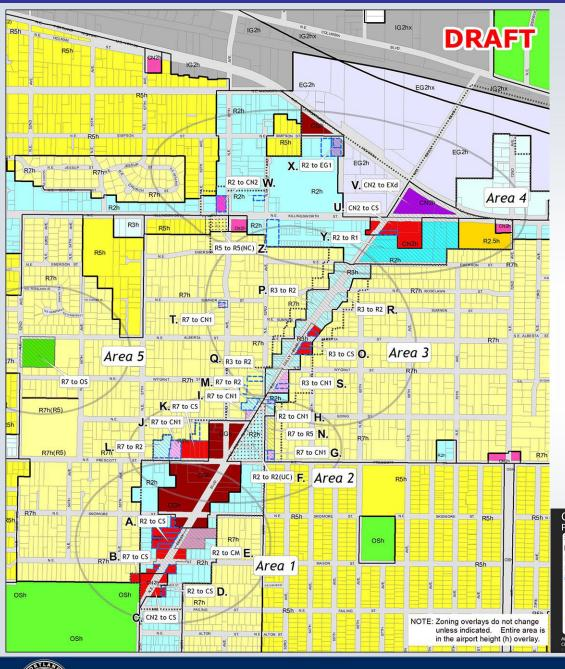




Cully Main Street Rezoning Proposals

- Consider existing context, potential opportunities and community desires
- Strategically promote main street character
- Respond to community support for additional residences
- Use criteria developed by PWG and endorsed by public

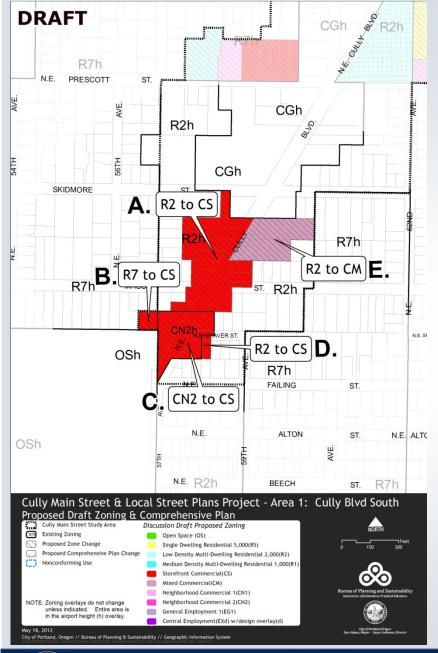




Cully Main Street
Comprehensive
Plan Map and
Zoning Map
Proposals



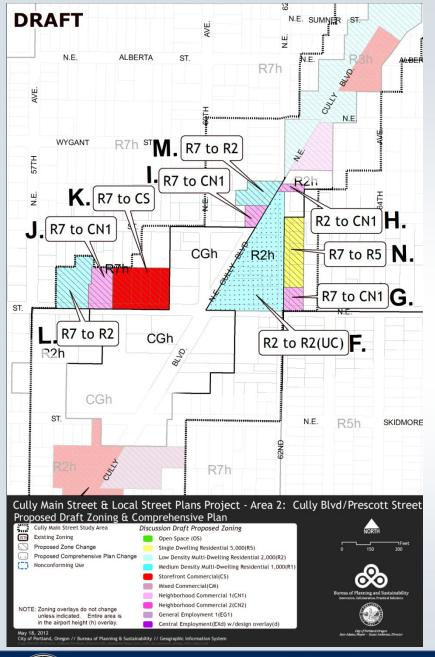




Area 1 - Cully Blvd. South

- Enhance pedestrianoriented storefront character
- Allow neighborhood serving uses
- Provide mixed-use opportunities
- Bring non-conforming uses into compliance

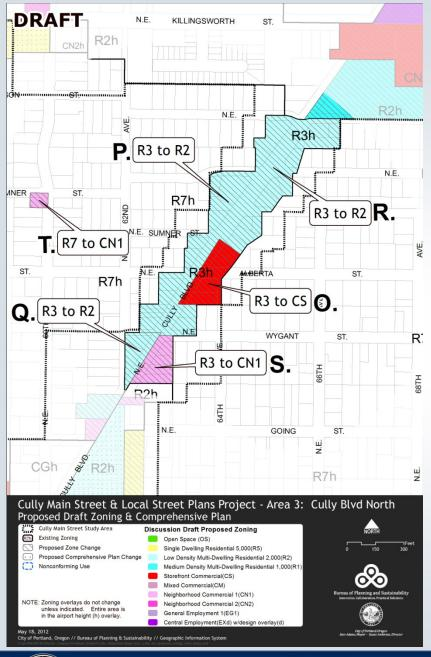




Area 2 - Cully Blvd. **Prescott Intersection**

- Transform auto-oriented node to more pedestrianoriented
- Allow neighborhood serving uses
- Bring non-conforming uses into compliance
- Provide longer term redevelopment opportunities

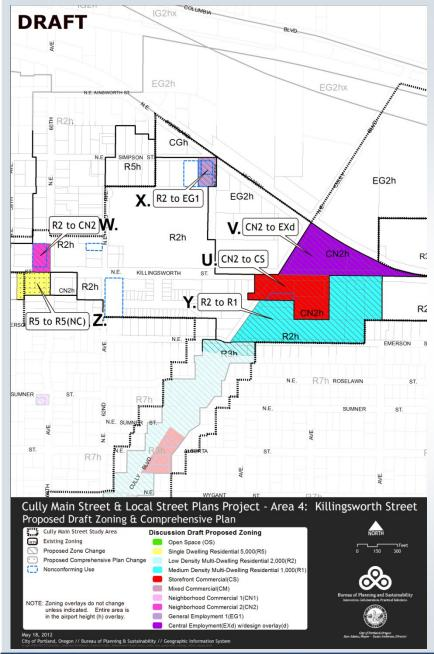




Area 3 - Cully Blvd. North

- Incremental opportunities for more residential to support main street
- Bring non-conforming uses into compliance

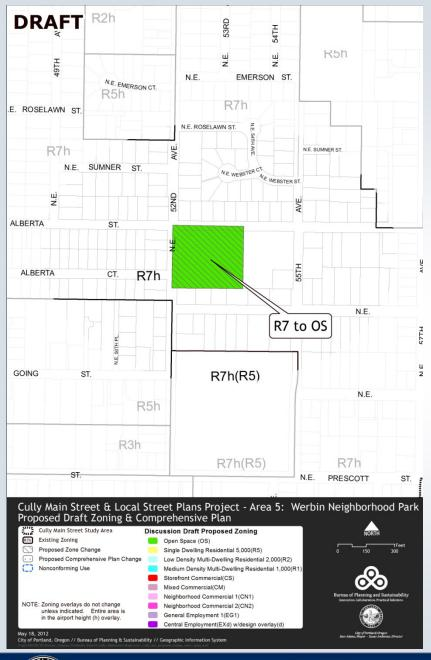




Area 4 -Killingsworth Street

- Increase pedestrianoriented neighborhood serving main street opportunities at key node
- Bring non-conforming uses into compliance
- Provide longer-term opportunities for neighborhood serving uses





Area 5 - Werbin Neighborhood Park

- Portland Parks property under master planning effort followed by construction
- Open Space (OS) zone implements neighborhood park



Staff Recommendation

 Recommend that City Council adopt an ordinance that amends the Portland Comprehensive Plan Map and Zoning Map as shown in this report.



Cully Local Street Plan



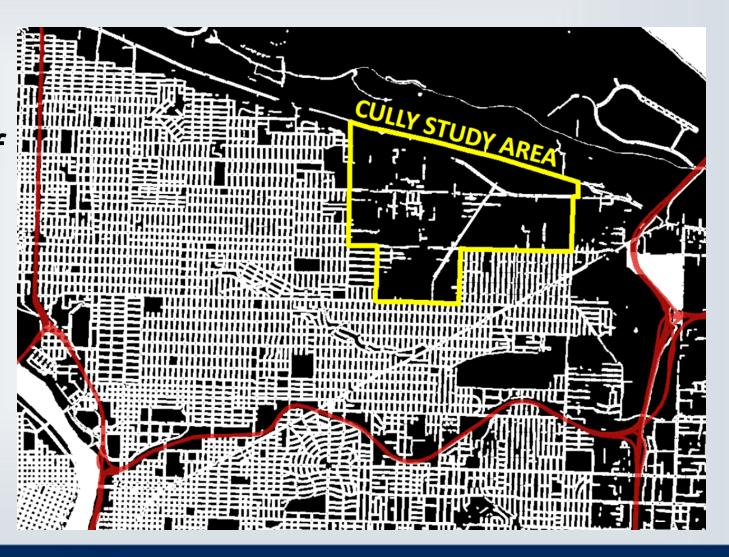




Sidewalk Connectivity

More than 50 Blocks of dirt/gravel

33 percent have a sidewalk







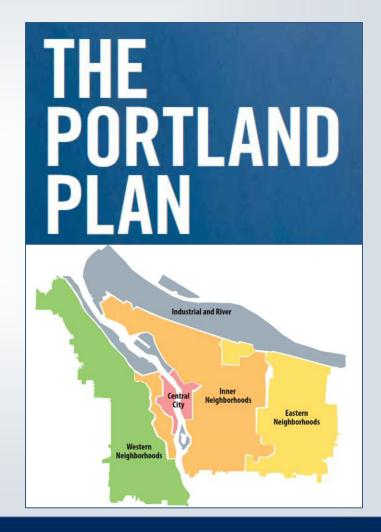
Pedestrian Access





How will the Healthy Connected City adapt to Portland's 5 distinct areas?

- Equity: Basic services for all
- Action 122. Alternative right-of-way (ROW) projects
- Action 123. Unimproved ROW alternatives
- Action 124. Pedestrian Facilities





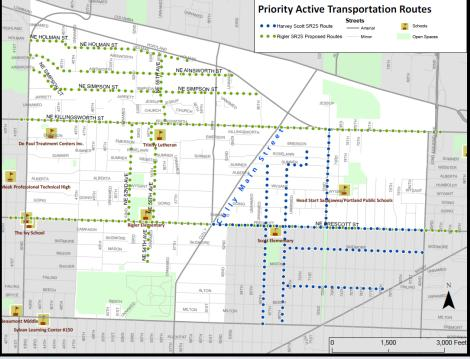
Cully Local Street Plan identifies...

- A. Priority active transportation network
- B. More options for improving local streets (interim and alternative designs)
- C. Target area for implementation
- D. Community priority projects and potential funding



A. Priority active transportation





RIGLER ES K-6 SCOTT ES K-8

PEDESTRIAN AND BICYCLE NETWORKS





What should be preserved?

- Low auto traffic
- Slow auto speeds
- Trees and
- Common space





- Typical 28, 26 or 20 ft street with curb separated sidewalk
- 2. Curbless street with separated walkway

More options to:

- Match context
 - Cost savings
- Minimize impacts

Pilot

- Low-impact street (prototype)
- 4. Curbless street with flush-tight sidewalk
- Shared street (conventional or porous asphalt)
- Typical/Innovative Stormwater Facilities



1. Typical street with curb and sidewalk (20-, 26-, 28-ft) NE 64th





2. Curbless street with separated walkway






B. More local improvement options 3. Low Impact Street





4. Curbless street with flush-tight sidewalk





B. More local improvement options 5. Shared Street



Application:

Pilot



B. More local improvement options Interim improvements (low impact)





C. Target Area

Concentrations of unimproved streets

System
approach –
5 blocks &
priority routes

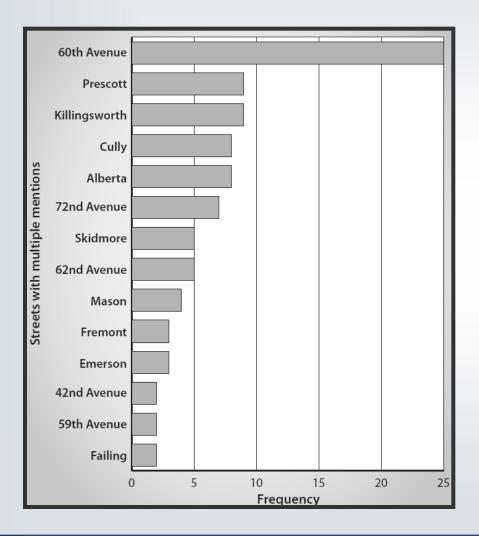
- econ. of scale
- context-based
- specific costs
- financial capacity of properties
- funding sources





D. Community Priority Projects

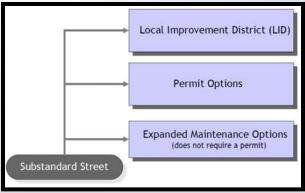
October and March Public Events



Major Street Improvements -TSP

STREET	TOTAL	TSP
60th	25	40010
Prescott	9	40065
Killingsworth	9	40052
Cully	8	40037
Alberta	8	PBP 8180
72nd	7	40082 (40012)
Skidmore	5	PBP/40071

Local Street Improvements





Staff Recommendation

- 1. Amend the CMSLSP Implementation Report per the May 21, 2012 memo;
- 2. Recommend that City Council adopt the amended Implementation Report; and
- 3. Direct staff to continue to refine report language as necessary.

