

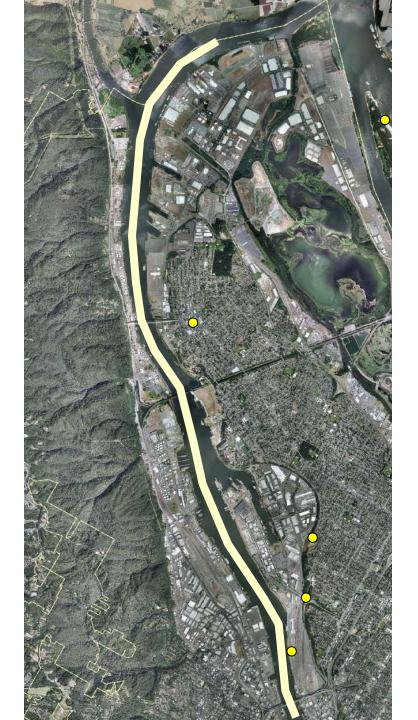
City of Portland





Office of Healthy Working Rivers

# 2012 Report to Council



#### West Hayden Island

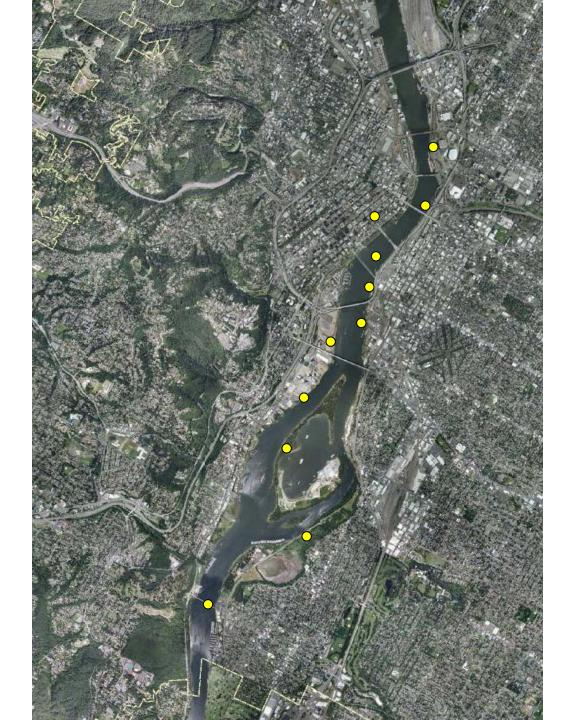
Superfund

**Baltimore Woods** 

Waud Bluff Trail

Going to the River

**Swan Island Beaches** 



N/NE Quad. /CC2035 Rose Quarter

**Burnside Bridgehead** 

**Morrison Bridgehead** 

Willamette R. Recreation Strategy

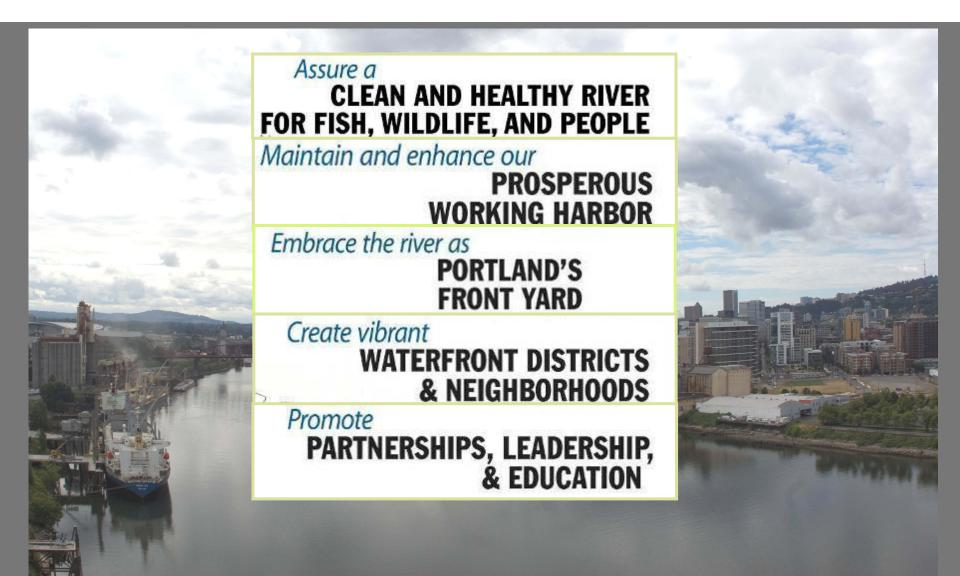
East I-5 relocation

TriMet bridge

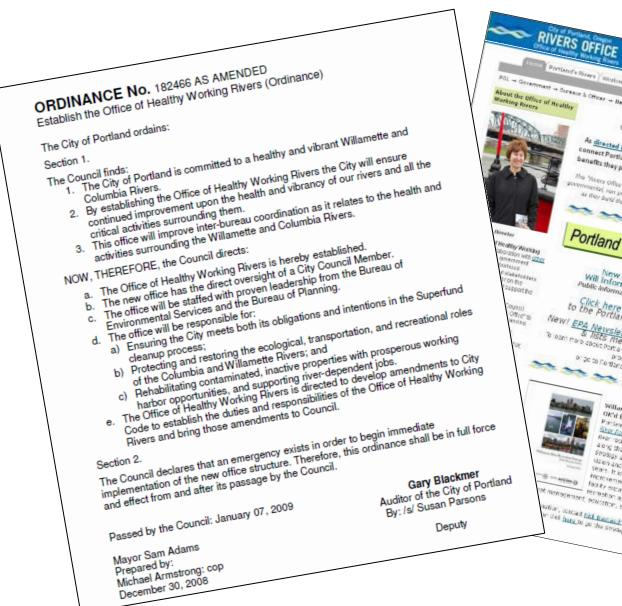
Zidell Clean-up

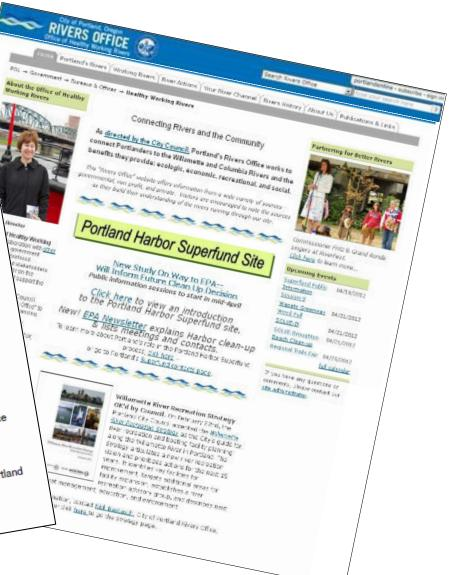
South Waterfront Greenway Ross Isl. re-veg. Oaks Park / Crystal Springs restoration Sellwood Br. re-build Since 2001, Portland's had a lens for making sense of this world—its River Goals...

...that help us view, order & take actions for a better river city.



#### 2009: Council assigns goal-keeping to a new Rivers Office.







Our work character is twofold:

- Mostly, we help and guide (coordinate and connect),
- Sometimes we "take point"



Report: 2011-2012


We do this work as permitted by our funding, which Council has directed come from BES.

Therefore, at a foundation level, our tasks are tied to the City's legal obligations to improve watershed health and involve citizens in this effort

#### **Deepening Portland's River Partnerships**

## Bringing people together, leveraging resources, & finding new ways to respond to river issues.








The Office also worked closely with:	
TriMet Port of Portland Working Waterfront Coalition River taxi and river transportation interests Maritime Heritage Coalition West Multnomah SWCD Intertwine Alliance SOLVE Willamette Riverkeeper Portland Audubon Willamette Partnership Columbia Corridor Association Interagency River Safety Panel Metro U.S. EPA	U.S. Army Corps of Engineers National Marine Fisheries Service Department of State Lands Oregon State Marine Board Lower Columbia River Estuary Partnership Mercy Corps Confederated Tribes of the Grand Ronde South Waterfront dock committee Johnson Creek Watershed Council Oregon Plan for Salmon and Watershed: Science Team OMSI Portland State University University of Oregon

#### **Connecting Portlanders With Their Rivers**

### Sharing river information and river stories





The Office was proud to:

- <u>Sponsor speakers</u> on:
  - Elk Rock Island: Restoring Oak Woodland
  - Willamette Trails: Present and Future
  - Salmon, Science and the Urban Challenge
  - Beyond the Gulf Oil Spill
  - Willamette: A Special OWEB Investment
  - Wild in the City--Exploring the Intertwine
  - The Maritime Heritage Coalition
  - The Zidell Remediation Project
  - What's the Nature of Your City?
- Support river events and education:
  - The Big Float
  - RiverFest 2011
  - River Rally 2012
  - Honoring Our River 2012
  - "Who Lives Here" OMSI River Exhibit
  - Nature in Our Parks / Willamette Stewardship art show

#### Teaming With City Bureaus

Lighting the intersection of watershed and river health, habitat, recreation and development.



## Piling Inventory & Assessment



## West Hayden Island



## Swan Island Beach restoration

### Teaming With City Bureaus

Lighting the intersection of watershed and river health, habitat, recreation and development.





Office staff serve on or work with:

- Portland Plan Healthy Connected Neighborhoods
- Central City 2035 Advisory Committee
- N-NE Quadrant Technical Advisory Committee (TAC)
- Sellwood Br. TAC
- Willamette Park Management Plan TAC
- North Macadam Urban Renewal Advisory Committee
- · BES watershed and science staff
- BPS River Plan staff
- Portland Streamlining Team
- Planning and Development Directors Group
- West Hayden Island Land Management
  Assessment
- Swan Island Beach Restoration Collaboration
- Portland Harbor Superfund Outreach

#### Building Willamette Community Watershed Ties

#### Learning from each other, making common cause.







Meyer Memorial Trust Willamette River Strategic Initiative





#### Middle School Kayak Camp Level I ♥ Ages 11-13

Class is taught using hard-shell kayaks. Hone your skills on flat water, move to the Willamette River and then have a grand finale on the McKenzie River. Learn the basics of kayaking and river safety skills. Sign up early, space is limited! Equipment provided.


#### Meet at River House Community Center

Jul 9-13	M-F	10a-4p	\$250	#99685
Jul 30-Aug 3	M-F	10a-4p	\$250	#99686



#### **Rivers Office Major Projects**

### Tackling tasks of river significance; navigating change.



TECHNIC	T ISLOW	_	~	 

## **River Recreation Strategy**

## Mitigation Bank— Functional Assessment Tools



## Maintenance Dredging Survey

#### The Year Ahead



- form River Recreation Advisory Group
- complete piling inventory / share results
- finalize the Functional Habitat Valuation Methodology
- position Swan Island Beach project for regulatory approval
- ramp-up outreach as Superfund moves ahead;
- help host the River Rally and Big Float II;
- visit more River communities & help plan basin-wide conference
- increase the numbers of Portlanders coming to river talks, using the Rivers website, & subscribing to River News





www.portlandonline.com/river 503.823.0275