

WATERSHED HEALTH BACKGROUND REPORT

REVISED SPRING 2011

PLANNING AND SUSTAINABILITY COMMISSION PUBLIC REVIEW DRAFT

Note: The acknowledgements are at the end of this report. They will be moved to the front after the PSC makes an affirmative recommendation to forward this report to the City Council.





TABLE OF CONTENTS

EXECUTIVE SUMMARY	7 -
KEY FINDINGS	
CHALLENGES AND OPPORTUNITIES	12 -
RECOMMENDATIONS	14 -
CHAPTER 1: OVERVIEW	16 -
RELEVANT CHANGES AND DEVELOPMENTS	16 -
ORGANIZATION OF THIS REPORT	
CHAPTER 2: ENVIRONMENTAL PLANNING AND CITY PROGRAMS	19 -
STATEWIDE AND REGIONAL LAND USE REGULATIONS	19 -
CITY PROGAMS	20 -
EMERGING EFFORTS	23 -
CHAPTER 3: THE WATERSHED APPROACH	26 -
WHAT IS A WATERSHED?	26 -
THE PORTLAND WATERSHED MANAGEMENT PLAN	27 -
CHAPTER 4: CITYWIDE CHARACTERIZATION	30 -
LOCATION	30 -
TOPOGRAPHY	30 -
SOILS	31 -
CLIMATE	31 -
HYDROLOGIC CYCLE	
PORTLAND'S WATERSHEDS	
CHAPTER 5: HYDROLOGY	
IMPORTANCE OF HYDROLOGY	
PRECIPITATION AND HYDROLOGY	
STORMWATER	
HYDROLOGIC INFLUENCES	
GROUNDWATER	
HYDROLOGY – SUMMARY AND A LOOK AHEAD	
CHAPTER 6: WATER QUALITY	
IMPORTANCE OF WATER QUALITY	
WATER QUALITY ISSUES	
ASSESSING WATER QUALITY	
WATER QUALITY TRENDS	
GROUNDWATER QUALITY	
WATER QUALITY – SUMMARY AND A LOOK AHEAD	
CHAPTER 7: BIOLOGICAL COMMUNITIES	
IMPORTANCE OF BIOLOGICAL COMMUNITIES	
SPECIAL STATUS SPECIES	
SPECIAL STATUS SPECIES WATERSHED-SPECIFIC TERRESTRIAL COMMUNITIES	
WATERSHED-SPECIFIC—AQUATIC COMMUNITIESINVASIVE ANIMAL SPECIES	
URBAN HAZARDS TO BIOLOGICAL COMMUNITIES	
UNDAN HAZAKDO TO DIOLOGICAL COMMUNITIEO	56 -

BIOLOGICAL COMMUNITIES – SUMMARY AND A LOOK AHEAD	
CHAPTER 8: PHYSICAL HABITAT	i0 -
HISTORIC CONDITIONS	60 -
IMPORTANCE OF HABITAT	61 -
HABITAT AREAS	61 -
SPECIAL STATUS HABITAT TYPES	65 -
CRITICAL HABITAT FOR SALMON	
NATURAL AREA OWNERSHIP	66 -
INVASIVE PLANT SPECIES	66 -
CLIMATE CHANGE AND HABITAT	67 -
PHYSICAL HABITATS & VEGETATION TYPES BY WATERSHED	
PHYSICAL HABITAT – SUMMARY AND A LOOK AHEAD	
CHAPTER 9: STEWARDSHIP, EDUCATION, AND PUBLIC INVOLVEMENT 7	
CITY PROGRAMS	72 -
WATERSHED COUNCILS & COMMUNITY ORGANIZATIONS	74 -
COMMUNITY ATTITUDES	
STEWARDSHIP, EDUCATION & PUBLIC INVOLVEMENT – SUMMARY AND A LOOK AHEAD	
CHAPTER 10: IMPLICATIONS 7	
DEVELOPMENT-RELATED CHALLENGES	77 -
CRITICAL QUESTIONS	81 -
REFERENCES	33 -

LIST OF TABLES:

- Table 1. Regulatory drivers
- Table 2. General overview of Portland's watersheds
- Table 3. Landscape influences on hydrology
- Table 4. Development influences on hydrology
- Table 5. Water quality measures
- Table 6. Special status wildlife species in Portland and threatened fish
- Table 7. Special status plant species in Portland
- Table 8. Non-native terrestrial and aquatic wildlife species identified as management priorities
- Table 9. Vegetation features per watershed
- Table 10. Stewardship and restoration organizations by watershed

LIST OF FIGURES:

- Figure 1. Columbia and Willamette Rivers watersheds
- Figure 2. Hydrologic cycle scenarios relative to impervious surface cover
- Figure 3. Portland's five watersheds
- Figure 4. Portland's current and historic streams
- Figure 5. Combined sewer service areas in Portland
- Figure 6. Portland's depth to groundwater and sewer backup risk
- Figure 7. Salmonid distribution in the City of Portland
- Figure 8. Columbia Slough watershed vegetation feature distribution
- Figure 9. Fanno Creek watershed vegetation feature distribution
- Figure 10. Tryon Creek watershed vegetation feature distribution
- Figure 11. Johnson Creek watershed vegetation feature distribution
- Figure 12. Willamette River watershed vegetation feature distribution

4/20/2011 Page 5 of 88

ACRONYMS

BES - City of Portland Bureau of Environmental Services

BPS - City of Portland Bureau of Planning and Sustainability

CERCLA - Comprehensive Environmental Response, Compensation, and Liability Act (Superfund)

cfs - cubic feet per second

COP - City of Portland

CSO - Combined sewer overflow

CWA - Clean Water Act

DDT - Dichloro-diphenyl-trichloroethane

DEQ – Oregon Department of Environmental Quality

DLCD - Oregon Department of Land Conservation and Development

EPA – U.S. Environmental Protection Agency

ESA - Endangered Species Act

FEMA – Federal Emergency Management Agency

LCDC - Oregon State Land Conservation and Development Commission

LEED – Leadership in Energy and Environmental Design

MS4 - Municipal Separate Storm Sewer System

NMFS - National Marine Fisheries Service

NRI – *Draft* Natural Resources Inventory

ORS - Oregon Revised Statutes

OWEB - Oregon Watershed Enhancement Board

OWQI - Oregon Water Quality Index

PCBs - Polychlorinated biphenyls

PDX - Portland

PWMP - Portland Watershed Management Plan

SDWA – Safe Drinking Water Act

TCE - Trichloroethylene

TEES - Terrestrial Ecology Enhancement Strategy

TEESAG - Terrestrial Ecology Enhancement Strategy Advisory Group

TMDL - Total Maximum Daily Load

TSS - Total Suspended Solids

UIC – Underground injection controls

USGS - U.S. Geological Survey

US EPA - U.S. Environmental Protection Agency

EXECUTIVE SUMMARY

According to Metro projects, Portland will grow by 105,000 to 136,000 households by the year 2035¹. Accommodating that growth will intensify many challenges for protecting watershed health. To address these challenges, the City will need to adopt new approaches for allocating growth, constructing buildings, designing streets and stormwater systems, and providing open space.

Portland has come a long way since the days when sewage and industrial waste were regularly dumped into the Willamette River and Columbia Slough and wetlands were routinely filled to accommodate growth. Once considered "wastelands", today, wetlands and floodplains are recognized as critical for wildlife habitat, clean water and flood management. While urban trees were once appreciated primarily for their beauty, today we recognize that they provide critical "ecosystem services" by stabilizing steep slopes, absorbing rainwater, and cleaning and cooling the air.

Even though the safety and health benefits of healthy natural systems are documented and recognized, natural ecological processes continue to weaken under the pressures of increasing impervious areas, spreading invasive species, loss of vegetation, hardening of riverbanks, and myriad other problems. Historic development patterns and practices—straightening or piping streams to make room for growth, dumping waste into rivers and streams, constructing levees and filling wetlands—have left their legacy on Portland's environment. Without thoughtful interventions, native fish and wildlife populations will continue to decline, and Portlanders will increasingly suffer because of a polluted environment.

In 2005, the City of Portland's Bureau of Environmental Services (BES) completed the Portland Watershed Management Plan (PWMP) in order to focus efforts to protect and restore Portland's natural systems. The PWMP lays out an integrated, system-wide approach to improving watershed health. Since its adoption, the PWMP has helped City bureaus consider watershed health as they design and implement projects. The plan recognizes the benefits of mimicking natural systems, wherever possible, to most efficiently and effectively prevent and reverse environmental decline. As Portland moves forward with planning for future growth, incorporating watershed health goals into the Portland Plan and Comprehensive Plan update will be critical to maximizing limited environmental and fiscal resources while also striving to meet other public interests.

The Portland Watershed Management Plan is organized around four goals that correspond to the four fundamental elements required for overall watershed health:

• **Hydrology** – "Move toward normative stream flow² conditions to protect and improve watershed and stream health, channel functions, and public health and safety."

4/20/2011 Page 7 of 88

-

¹ City of Portland. *Portland Plan Housing Demand and Supply Projections*. Fall 2009. http://www.portlandonline.com/portlandplan/index.cfm?c=51427&a=283476

² Normative flow has the magnitude, frequency, duration, and timing essential to support salmonids and other native species.

- Water quality "Protect and improve surface water and groundwater quality to protect public health and support native fish and wildlife populations and biological communities."
- Habitat "Protect, enhance, and restore aquatic and terrestrial habitat conditions and support key ecological functions and improved productivity, diversity, capacity, and distribution of native fish and wildlife populations and biological communities."
- **Biological communities** "Protect, enhance, manage, and restore native aquatic and terrestrial species and biological communities to improve and maintain biodiversity in Portland's watersheds."

Decades ago, Portland became nationally renowned for linking land use and transportation planning to create more vital communities. Now, the Portland Plan offers the opportunity to add further depth and richness to our planning processes in order to create sustainable and more satisfying communities, even as we face the impacts of climate change. The PWMP goals provide a framework to inform choices about growth allocation, infrastructure investments, and urban design. Through critical analysis and creative thinking, City investments can enhance Portland neighborhoods in cost-effective ways and ensure that future residents can be accommodated while the health and resiliency of the natural environment is enhanced.

This background report is organized around the four watershed health goals. Given the importance of community action for restoring healthy watershed conditions, this document also includes a section on stewardship, education, and public involvement. Organizing and analyzing information using this framework can help evaluate progress in improving watershed health.

KEY FINDINGS

HYDROLOGY

Stream flow conditions in Portland do not meet the conditions needed to support salmonids and other native species, during all their life cycles. Increased impervious areas, piped streams, and impoundments have affected the normal hydrological cycle, causing the following problems:

- Low summertime stream flows
- Flashy conditions, with streams rapidly rising and falling during rain storms
- Diminished surface water infiltration to meter water into streams and replenish groundwater aquifers
- Persistent and increased flooding and streambank erosion
- Sewage backing up into basements in parts of the city when stormwater fills the combined sewer system

Although hydrologic problems persist, multiple actions are being taken to move toward normalizing hydrology. These include the following:

- \$1.4 billion investment in the Big Pipe Project to add capacity to the combined sewer system
- Adoption of green stormwater management strategies, such as green streets, rain gardens, and ecoroofs

- Construction of floodplain and stream restoration projects to reduce local flood damage and improve local hydrologic conditions
- Comprehensive programs to increase piped sewer capacity and reduce the amount of stormwater entering the combined system to reduce sewer backups

WATER QUALITY

Overall water quality in the Willamette River has improved considerably since citizens successfully lobbied for water quality regulations in the 1930s. Trend data for the last 5 to 15 years show slight improvements in water quality in Johnson, Fanno, and Tryon creeks and significant improvement in the Columbia Slough and Willamette River. Investments in stormwater infrastructure have netted positive results for water quality. Yet problems persist, and all of Portland streams continue to be water quality limited.

The following projects have contributed to recent water quality improvements:

- **Columbia Slough:** Removal of cesspools and septic system sources in upgradient groundwater, cleanup efforts of legacy pollutants (pollutants that are a result of historical uses), and a 99 percent reduction in combined sewer overflows (CSOs).
- Willamette River: CSO reductions of more than 40 percent (with total discharges to be reduced by 94 percent in 2011). A variety of additional projects include the Burlingame sewer repair and streambank restoration project.
- Fanno Creek: Streamside improvements and in-stream bank stabilization projects.

Spill prevention outreach and education, along with regulation as part of the Columbia South Shore Well Field Wellhead Protection Program, has been effective in reducing the risk of contamination to this groundwater source used as drinking water to augment Bull Run in the summer or when emergency drinking water is needed.

Even as some conditions improve, new information is emerging about other the threats to water quality, such as "Priority Persistent Pollutants" (including pharmaceuticals and personal care products). Because of their impact on aquatic and marine systems, Oregon Department of Environmental Quality will soon require an expanded community education program aimed at reducing the amount of these pollutants that enter sanitary treatment plants.

There is also growing awareness that fecal contaminants from pets and tame waterfowl may be contributing to elevated bacterial levels in local streams. These contaminants, along with fertilizers, are associated with risks to fisheries in streams, rivers, and even oceans (including ocean "dead zones" in 150 areas of the world, including Oregon).

BIOLOGICAL COMMUNITIES

A growing number of species are listed as threatened or endangered at the state and federal levels. In March 1998, Portland initiated its Endangered Species Act (ESA) program in response to the listing of steelhead trout in the lower Columbia River as a threatened species under the federal

4/20/2011 Page 9 of 88

ESA. Since then, five additional salmonid species that use or migrate through Portland's waterways have joined the list.

Portland also sits along a migratory corridor for birds. In recognition of Portland's position on the Pacific flyway, in 2003 the City of Portland signed the Urban Conservation Treaty for Migratory Birds, committing to providing habitat for birds that pass through the region.

Despite the many threats of an urban environment, the Portland metropolitan area has a diverse array of wildlife species³ that live in or migrate through the city.

Birds

209 native species, 18 of which are listed as state or federal species of concern⁴

Mammals

- 54 native species
- Eight out of nine bat species are listed as state or federal species of concern
- Four native rodent species are listed as species of concern

Amphibians

• Two amphibian species are state-listed sensitive species

Reptiles

- 13 native species
- Western pond turtle and Western painted turtle are listed as state species of concern

Fish

- Six salmonid species are listed as threatened under the ESA
- Salmonid species are found far up Johnson and Tryon creeks
- Cutthroat trout is the most abundant salmonid species in Portland streams
- Salmon are found in all accessible habitats in the Columbia Slough

As some species face decline, populations of invasive animals – such as the red-eared slider, common snapping turtle, nutria, bullfrog, and zebra mussel – continue to increase, competing for food and habitat and, in some cases, preying on native species.

For the past few years Environmental Services has led the inter-bureau Terrestrial Ecology Enhancement Strategy (TEES) coordinating team and its stakeholder group (TEESAG) which has called attention to the needs of terrestrial species. The groups suggest monitoring specific species and habitats as a way to assess ecological integrity for multiple species. These efforts are also highlighting opportunities to enhance wildlife corridors as a way of improving the viability of terrestrial species within the city.

_

³ These numbers are based on Metro's 2006 inventory for the region. The City of Portland's Bureau of Environmental Services (BES), as part of the Terrestrial Ecology Enhancement Strategy (TEES), has developed a list of special-status species that focuses on Portland.

⁴ Species whose conservation status is of concern to the U.S. Fish and Wildlife Service, but for which further information is still needed. Such species receive no legal protection and use of the term does not necessarily imply that a species will eventually be proposed for listing. (ODFW)

PHYSICAL HABITAT

Portland's physical habitats face continued risk as a result of biological stressors, climate change, habitat change, degradation and loss, habitat fragmentation, human disturbance, and pollution (COP BES 2007). Most in-stream habitat is severely degraded and is rated as marginal to poor. Riparian areas (the vegetated zones along streams) continue to be heavily affected by streamside development and loss of vegetation. Upland habitats are extremely fragmented and lack wildlife corridors that would connect them to riparian areas, wetlands or other uplands. Invasive plants continue to threaten habitat and other watershed functions. Climate change is expected to significantly alter habitats as well.

The City of Portland has taken steps to address these conditions. For example, the draft Natural Resource Inventory (NRI) provides more accurate and complete information about the location and relative quality of important natural resources, and the Terrestrial Ecology Enhancement Strategy Advisory Group (TEESAG) identified and mapped areas of other terrestrial habitats that had not previously been identified. Because of this effort, essential terrestrial habitat information is now available and can be considered in the Portland Plan process.

The new information identifies diverse habitat types in the Portland area. Special attention is called to habitat areas that have been virtually eliminated from the city. For example, grasslands and oak woodlands — two habitat types that have been nearly lost within the city — have now been identified as focal areas for restoration. Increasing habitat diversity will help native species adapt to ecosystem changes, such as those likely to occur due to climate change.

Efforts by the City of Portland and community organizations such as Friends of Trees have expanded the urban forest. These efforts will become even more important as the City works to reduce the effects of climate change. The City's Grey to Green program supports Friends of Trees in planting 33,000 yard trees and 50,000 street trees by July 2013, towards the long-term Urban Forestry Action Plan goal of achieving 33 percent tree canopy coverage citywide.

The Grey to Green program will further increase habitat for birds, fish, pollinators and other wildlife by reducing the spread of invasive species, adding ecoroofs and green street facilities, and removing stream culverts that are barriers to fish passage. It is unclear how long-term challenges like the threat of invasive species will be addressed after the program ends in 2013. Ongoing funding is needed to manage natural areas, care for street trees and maintain green streets, to continue the public's continued support and stewardship of these efforts.

STEWARDSHIP, EDUCATION, AND PUBLIC INVOLVEMENT

Moving toward watershed health requires the shared efforts of public agencies, nonprofits, community groups, and individual Portlanders. City bureaus promote education, involvement, and stewardship through a number of programs. The following provides a sampling of efforts in 2008:

- More than 26,000 students learned about watershed health
- About 3,600 property owners attended onsite stormwater management workshops

4/20/2011 Page 11 of 88

- About 500 people attended a free ecoroof training series
- A total of 13 stewardship grants and 20 mini-grants totaling about \$68,000 were awarded to neighbors, schools, and organizations to implement their own projects
- Parks volunteers logged more than 450,000 hours removing invasive plants, planting native vegetation, building trails, and picking up litter
- \$425,000 in grants was made available to realize exemplary, comprehensive green building projects

A number of nonprofits and informal stewardship groups work to improve watershed conditions. Among these, watershed councils play an especially pivotal role. Working across political boundaries with neighbors, local jurisdictions, business people, and other nonprofit organizations, the councils foster stewardship, inform watershed residents, and sponsor projects to improve water quality and habitat. Nonprofit organizations such as Friends of Trees and SOLV conduct tree plantings and stewardship projects throughout the city. And "friends" groups, such as the newly formed Stephens Creek Stewards, work to improve conditions in many of Portland's watersheds and subwatersheds.

Public comments from visionPDX and Portland Plan workshops reveal that Portlanders are knowledgeable and concerned about urban hydrology. They want to see more sustainable stormwater projects, such as green streets, ecoroofs and rain gardens. Most people support restoration projects that increase habitat, improve recreational opportunities, and improve watershed health. However, they are concerned about the costs associated with these projects. Portland Plan participants ranked watershed health as in the top five priority issues, of over 20 identified. They emphasized the need for clear information about the impacts of individual actions on the natural environment, want clean up of the Willamette River and say that it's important that <u>all</u> Portland residents have access to nature.

CHALLENGES AND OPPORTUNITIES

When development intensity increases, it often contributes to declining water quality, altered hydrology (such as erosion and flooding), declining wildlife populations, and degraded habitat. Assessments of local conditions confirm that Portland watersheds are challenged in all of these areas. Although it would be easy to assume that further growth will inevitably lead to worsening watershed conditions, Portlanders have said that they expect more — that they envision communities that are greener and healthier than they are today. Policies that address natural resource protection and habitat restoration along with innovative strategies starting with green buildings, green streets, and ecoroofs can be applied more broadly and strategically to protect and enhance watershed health while accommodating residential and job growth. The following challenges and opportunities should be considered as Portlanders plan for the future.

_

⁵ visionPDX

• INTEGRATING WATERSHED HEALTH AND LAND USE PLANNING

The PWMP presents important policies and strategies for improving watershed health, yet these policies and strategies have not been well integrated into land use planning. Existing land use tools do not sufficiently protect existing natural resources. In much of the city, zoning regulations governing the type, density and standards for development have been applied with limited consideration for natural conditions such as soil infiltration rates, groundwater levels, and natural hazards. In some areas, redevelopment could improve watershed health by replacing or retrofitting paving and roofs with greener stormwater management and site improvements.

Environmental overlay zones are the key land use tool used to protect high-quality natural resources by restricting development where these resources exist. However, a recent draft natural resource inventory shows that 15 percent of high-ranked resources are outside of overlay zones (COP 2007). In addition, the overlay zones lack a clear mechanism for restoring lower quality natural resource areas. Without changes to these zoning provisions, Portland watersheds will continue to lose natural resources and their ecological functions.

The effectiveness of the City's Stormwater Management Manual is also hampered by the lack of integration between planning and watershed health. The manual regulates how stormwater is handled on a property to minimize the hydrologic impacts of development. Yet in some areas, natural conditions — such as depth to the perched water table — make it challenging to implement the manual's requirements at the allowed zoning densities. As a result, there remains the potential for offsite problems related to stormwater runoff even when the manual's requirements are followed.

NATURAL RESOURCES AS INFRASTRUCTURE

Healthy natural systems are vital not only for native plants and animals but also for human health and safety. Trees clean and cool the air and stabilize the slopes to reduce the risk of landslides. Functioning floodplains store water during storms and gradually release it downstream afterwards. Wetlands filter pollutants and recharge aquifers. Unfortunately, development and impervious surfaces have degraded natural systems; invasive species also threaten them. Further degradation and loss of natural functions would be costly and increase risks to human health and safety (ECONorthwest 2009). Although predevelopment conditions cannot be recreated, trees, green streets, and ecoroofs can serve as green infrastructure, mimicking natural functions and supplementing the services provided by human-made infrastructure. As the City evolves in its understanding of the important public benefits of natural resources, thought must be given to how to plan for, manage, and finance green infrastructure, to ensure its long-term effectiveness and continue public acceptance and stewardship of green infrastructure projects.

CUMULATIVE IMPACTS

When an environmental system fails, rarely is one factor or one action to blame; most often it is the accumulation of various impacts over time. For example, streams are polluted by runoff from hundreds of lawns and streets, slumps and slides occur because many homes are built on steep slopes. Flood damage occurs as pavement replaces vegetation within floodplains. When development proposals are reviewed by the City, there is little opportunity to acknowledge or prevent the cumulative impacts of individual choices. Yet the outcomes of these cumulative actions

4/20/2011 Page 13 of 88

affect tax payers, ratepayers, downstream property owners and future generations. Neighborhood advocates and environmental activists can relate experiences of communitywide problems that resulted from site-specific decision making. Strategies are needed to better consider cumulative impacts in long-range planning processes and when development proposals are reviewed, so that the costs of individual actions are not unfairly passed on to others.

ACCESS TO NATURE

Parks and natural areas, urban forest canopy, and backyard habitats not only provide watershed health benefits, but also contribute to human health. They provide opportunities for recreation and exercise, as well as mental health benefits. Having access to nature also allows people to understand how natural systems work. If younger generations have a chance to experience nature, they are more likely to be good stewards of Portland's streams, forests, and other natural systems. Yet many Portlanders cannot easily get to nature. The Portland Plan is an opportunity to consider how to ensure that all Portlanders have the opportunity to benefit from being close to nature.

GREENING THE CENTERS

The Portland Plan process will include the development of Central City 2035 and the opportunity to further integrate nature and natural systems even in Portland's urban core. The Portland Plan will also reexamine how growth can be accommodated in town centers, main streets and transit corridors. For too long, "urban" and "green" have been considered mutually exclusive concepts. Yet downtown Portland boasts the verdant Park Blocks, ecoroofs, street trees, numerous LEED-certified buildings, and some of the most productive Peregrine falcon habitat in the state. The rain garden at the Oregon Convention Center shows how smart urban design can integrate water and natural beauty into an urban context. Other areas, like Gateway, represent significant opportunities for replacing paved surfaces with landscaped areas for stormwater infiltration. More work is needed by urban designers, architects, planners, and landscape architects to explore ways to create compelling buildings, streets, and public spaces that maximize natural benefits in Portland's most urban areas.

RECOMMENDATIONS

The PWMP frames an approach that considers the natural and built landscape in a holistic manner. It calls for creation of a vigorous and connected green infrastructure system of ecoroofs, green streets and restoration projects that improve water quality, increase habitat and reduce risks from natural hazards, while also supporting economic development, urban design, recreation, transportation and a host of other public objectives. The Portland Plan provides an opportunity to further consider and promote these kinds of multi-objective approaches to make more effective use of taxpayer and ratepayer funds and ensure greater environmental resiliency.

• INTEGRATING WATERSHED HEALTH AND LAND USE PLANNING

The Portland Plan can use science-based analyses of natural systems to inform decisions about where and how future development should occur. Information about slopes, soils, habitat and hydrologic conditions can provide valuable information where to concentration growth and where to

-

⁶ See Portland Plan background report entitled Human Health and Safety Existing Conditions Report.

prioritize preservation and restoration of natural resources. The watershed health goals can guide the planning process to reduce impervious surfaces, prevent pollution in local streams, and provide high-quality habitat for native wildlife communities.

NATURAL RESOURCES AS INFRASTRUCTURE

The Portland Plan provides an opportunity to think about the important public benefits of natural resources functions and explore ways to more effectively plan for, manage, and finance green infrastructure to sustain, replicate and enhance these functions. Currently BES funds the Grey to Green initiative, which is increasing tree canopy, ecoroofs, and natural areas through 2013. Capital funds also support floodplain restoration projects that improve habitat and water quality. The Portland Plan should acknowledge the important public benefits provided by trees, swales, green streets, and natural areas and examine long-term strategies to finance, provide, and manage green infrastructure facilities to expand their use and to ensure their long-term viability.

CUMULATIVE IMPACTS

Strategies are needed to better consider the cumulative impacts in long-range planning and in development review processes so that individual actions don't increase public costs or have a detrimental effect on watershed health, or public health and safety. The Portland Plan offers an opportunity to reexamine existing policies and zoning, look at how they are implemented through permitting processes, and determine how to reduce and prevent unintended consequences of multiple actions taken throughout a neighborhood or the city.

• ACCESS TO NATURE

The Portland Plan is a chance to determine how to rectify current inequities in Portlanders' ability to experience nature by prioritizing areas for additional parks, open spaces, and street trees. As the Portland Plan looks at how to accommodate growth, thought is needed about how to ensure that all Portlanders can enjoy a lush tree canopy, places to view wildlife, natural areas to explore, and opportunities to garden. Special thought should be given to children's access to nature — to stimulate their thinking, support their emotional wellbeing, help them feel grounded in their physical community and instill a respect for the natural world so they will be good stewards in the future. Consideration should also be given to ways to create new greenspaces — such as pocket parks, roof gardens, trails, and parkways — that meld with the urban environment.

• GREENING THE CENTERS

The Willamette River and the Park Blocks are central Portland's visually most prominent north/south corridors. From the backdrop of the West Hills to Salmon Springs Fountain, water and trees are fundamental elements of Portland's downtown identity. And the character of Gateway Regional Center is shaped in part its proximity to Rocky Butte, groves of Douglas fir trees and views of Mt. St. Helens and Mt. Hood. The Portland Plan should examine ways to further green the central city and Metro 2040 centers to provide more attractive cityscapes and roofscapes, more energy-efficient buildings, lower infrastructure costs, and a diversity of bird and fish species in unique urban districts.

4/20/2011 Page 15 of 88

CHAPTER 1: OVERVIEW

In order to plan for the future, we must first look at the present. What is the environmental landscape on which we depend? Are people living in areas safe from floods, fires and wildfires? Is there adequate safe drinking water? Are there places where we can be close to nature as a counterpoint to urban life? Is biodiversity present to protect species from being decimated by disease? Is the urban forest healthy enough to clean the air and capture stormwater? Is the environment in good health? Where are the problems? What is improving?

This document begins to consider these questions and is a starting point for discussions to inform the Portland Plan, Periodic Review and the update to Portland's Comprehensive Plan. It summarizes the current conditions in the city's five watersheds – Columbia Slough, Fanno Creek, Tryon Creek, Johnson Creek and the Willamette River – by describing the hydrology, water quality, physical habitat and biological communities within Portland's boundaries. In addition, this document explores the implications of this information. The purpose of this report is to describe current conditions – what exists, rather than what could or ought to be. It explores implications of these conditions for Portland's future and suggests ideas for consideration for the Portland Plan and Comprehensive Plan update. However, it does not provide solutions or propose new policies.

Portland adopted its first Comprehensive Plan in 1980, laying out goals and policies for Portland's future growth and development. Since then, several sections of the original comprehensive plan have been revised but the document has not had a full update. Currently, Portland is in the process of updating the original Comprehensive Plan, as well as the 1988 Central City Plan⁷. The update will begin with development of a strategic plan, the "Portland Plan", which will identify priority objectives and near-term actions to most effectively move the City of Portland and other local government and nonprofit partners toward achieving long-term aspirations, while addressing long-term and emerging challenges. Building upon that framework, the City of Portland will update the Comprehensive Plan to provide a broad-ranging guide for the physical, economic, social, cultural and environmental development of the city over the next 25 years.

RELEVANT CHANGES AND DEVELOPMENTS

The Comprehensive Plan's Goal 8: Environment directs the City of Portland to: "Maintain and improve the quality of Portland's air, water and land resources and protect neighborhoods and business centers from detrimental noise pollution" (COP Planning 1980).

Although the City is still striving to meet this goal and its associated policies and objectives, a number of factors have changed significantly since the Comprehensive Plan was originally adopted. For example, the near extinction of native salmon and the impacts from climate change are two critical issues that were not considered in 1980. In addition, over the years many new plans and

_

⁷ The Central City Plan broadened the scope of the 1972 Downtown Plan, by including the east side of the Willamette River. It contains policies, objectives and actions for eight sub-districts in the City core. The plan is also being updated to meet state requirements.

policies have been developed by various City bureaus to address environmental issues. As these plans were developed and implemented, a more holistic understanding of environmental challenges and solutions began to occur. An update to the Comprehensive Plan's environmental goal and policies is now needed to incorporate new environmental plans and policies and prepare for future decision-making that protects and restores vital natural systems.

The Watershed Health Background Report provides a factual basis to inform development of the Portland Plan and the Comprehensive Plan update. The report does this by highlighting key findings drawn from data collection and analysis provided in a number of reports, including:

Clean River Plan, 2000

2005 State of the River Report

2005 Portland Watershed Management Plan

Lower Willamette Subbasin: Natural Systems Workshop Summary Report (on climate change), 2010.

Metro State of the Watersheds report, 2006

Natural Resource Inventory Update – Portland Plan Background Report, 2009

Terrestrial Ecology Enhancement Strategy, 2010

ORGANIZATION OF THIS REPORT

The document is organized in the following sections:

- Overview/Planning Overview/Watershed Approach These sections describe the
 relationship between comprehensive planning, environmental regulations and watershed
 health. They also describe the *Portland Watershed Management Plan* (PWMP), which
 provides the analytical, policy and strategic foundation for the City of Portland's efforts to
 improve local watershed health.
- **Citywide Characterization** This section summarizes key issues and conditions throughout Portland's watersheds.
- Hydrology, Water Quality, Habitat and Biological Communities These four sections correspond to the four primary goals of the PWMP. Each section describes conditions overall and highlights some of the key issues particular to each Portland watershed.
- Stewardship, Education and Public Involvement This section describes some of the City's efforts around environmental education and the key role that watershed councils, nonprofits and friends groups play in improving watershed health conditions. A brief summary of public attitudes on the environment is also included.
- **Implications** This section summarizes some of the issues raised in the report and identifies a set of questions regarding their potential implications for planning.
- References This section lists key documents that served as resources for this report.
 It includes hyperlinks for readers wanting more detailed descriptions of the data and findings summarized here.

October 15, 2010 Page 17 of 88

While this report does not provide solutions or propose new policies, it is hoped that this information – when considered with information about other issues such as transportation, urban form and economic development – can suggest new directions and opportunities for Portland's continued evolution as one of the greenest and most livable cities in the nation.

CHAPTER 2: ENVIRONMENTAL PLANNING AND CITY PROGRAMS

STATEWIDE AND REGIONAL LAND USE REGULATIONS

The City of Portland's environmental planning has evolved over the past three decades in response to a series of land use regulations established at the state and regional levels. The following outlines these primary land use laws.

SENATE BILL 100

Senate Bill 100 requires all Oregon cities and counties to adopt comprehensive plans to guide land use, transportation and infrastructure decisions. Jurisdictions must demonstrate that local comprehensive plans are consistent with the 19 Statewide Planning Goals established by Senate Bill 100. Of these, the following goals relate directly to natural resources in Portland:

- Goal 5: Open Spaces, Scenic and Historic Areas, and Natural Resources. Goal 5 sets out a
 process for inventorying and evaluating 12 types of resources, including wildlife habitats,
 mineral resources, groundwater, wetlands and waterways. If a resource or site is found to be
 important, the local government can: preserve the resource, allow the proposed uses that
 conflict with it or establish a balance between the resource and those uses that would conflict
 with it.
- Goal 6: Air, Water and Land Resources Quality. Goal 6 requires local comprehensive plans and implementing measures to be consistent with state and federal regulations on matters such as stream quality and groundwater pollution.
- Goal 7: Areas Subject to Natural Disasters and Hazards. Goal 7 requires that jurisdictions apply "appropriate safeguards" when planning for development in places subject to natural hazards such as floods or landslides.
- Goal 15: Willamette Greenway. Goal 15 sets forth procedures for local and state
 government to conserve, enhance and maintain a greenway for the 300 miles of land along
 the Willamette River.

METRO URBAN GROWTH MANAGEMENT FUNCTIONAL PLAN TITLES 3 AND 13

Metro's *Urban Growth Management Functional Plan* (Metro Code Section 3.07,) provides tools for local governments to help meet goals in the 2040 Growth Concept, Metro's long-range growth management plan. Title 3 (Metro Code Sections 3.07.310 - 3.07.370) of the *Urban Growth Management Functional Plan* addresses regional water quality, floodplain management, and fish and wildlife conservation issues through performance standards intended to protect streams, rivers, wetlands and floodplains. Title 3 implements Oregon Statewide Planning Goals 6 and 7 by limiting encroachment into vegetated "water quality resource areas," and by requiring special provisions to prevent erosion and impacts on flood hazards. In addition to adopting performance standards, Metro adopted a model ordinance that local governments can use to comply with the Title 3 standards.

October 15, 2010 Page 19 of 88

Metro also adopted the Nature in Neighborhoods Program to implement *Title 13 of the Urban Growth Management Functional Plan* aimed at protecting, conserving and restoring the region's fish and wildlife habitat. Metro's program was developed in three basic steps:

- An inventory was completed of regionally significant fish and wildlife habitat.
- Economic, social, environmental and energy (ESEE) impacts were analyzed to identify the consequences and tradeoffs of protecting or not protecting inventoried natural resources.
- Metro developed, adopted, and is implementing a program to achieve the goals of the planning effort. It calls for balancing resource protections and economic goals, and focuses on protecting, conserving and restoring high-value riparian resources.

Portland and other Metro area cities and counties are required to demonstrate substantial compliance with Title 13 requirements.

CITY PROGAMS

PORTLAND COMPREHENSIVE PLAN GOAL 8

When Portland developed its Comprehensive Plan, it addressed the environmentally-related statewide planning goals in Comprehensive Plan Goal 8: Environment. This section of the Comprehensive Plan sets policies and objectives for air quality, water quality, land resources, noise, aggregate resources and radio frequency emissions.

THE CITY'S RESPONSE TO LAND USE/ENVIRONMENTAL REGULATIONS

In response to Statewide Planning Goal 5, in 1981 the City developed a stream map that included setbacks and land use restrictions in riparian areas. In 1986, the City established an "interim protection resource zone" and then prepared a series of eight detailed natural resource inventories that informed the design of the current environmental protection and conservation overlay zones. The City responded to Statewide Planning Goal 15 by adopting the Greenway Plan, which includes policies and regulations specific to the Willamette River and riverfront.

PORTLAND ENVIRONMENTAL OVERLAY ZONE REGULATIONS

The City's environmental zoning program is intended to protect significant natural resources or mitigate impacts to them. It is the primary tool for complying with Statewide Planning Goal 5 and supports compliance with Goals 6 and 7. It is also a significant component of the City's compliance with Metro Title 3, upcoming compliance with Title 13, and is a component of the City's Stormwater Plan and MS4 permit (described, below).

Chapter 33.430 of Portland's zoning code governs proposed development in sensitive natural resource areas by applying two classifications of environmental overlay zones. The Environmental Protection Zone (p-zone) prohibits most development to protect the highest value natural resources. The Environmental Conservation Zone (c-zone) allows development that limits impacts on natural resources. Greenway Overlay Zones, which apply along the Willamette River, also protect natural resources and help meet Metro's Title 3 water quality requirements. Environmental overlay zones

apply to almost 20,000 acres of significant natural resources in Portland and urbanizing Multnomah County.

Over the past several years, the City has been updating its natural resource inventory. This effort builds upon Metro's recent inventory of regionally-significant riparian corridors and wildlife habitat for the Title 13 Nature in Neighborhoods Program. Portland's draft Natural Resource Inventory (NRI) incorporates new data about the location of streams, wetlands and other natural resources. The mapping methodology draws from the latest available science and reflects the City's commitment to recovery of salmonids species listed under the Endangered Species Action. Through the process of developing the NRI the City has identified more than 20 miles of open waterways and over 100 acres of wetland in Portland that lack protections from environmental or other resource overlay zones. About one-third of inventoried natural resources outside of the major river channels have no regulatory protections.

The City has also initiated the River Plan to update the Greenway Plan. As of September 2010, planning for the Willamette's north reach is nearing completion. Planning for central reach of the riverfront will be done as part of Central City 2035, an update to the Central City Plan.

OTHER CITY PROGRAMS

In addition to the zoning regulations described above, the City is complying with state and federal environmental regulations through the Stormwater Management Program, completion of the Big Pipe, which will nearly eliminate combined sewer overflows (CSOs) into the Willamette River and Columbia Slough, revegetation of degraded areas with native trees and plants, and funding of community stewardship projects.

Stormwater Management Program

The Stormwater Management Program is administered by Bureau of Environmental Services (BES) in order to manage water quality impacts of development in Title 3 Water Quality Resource Areas. A key implementation of this program is the Stormwater Management Manual. Adopted by City Council in 1999, the manual requires that all new and redevelopment projects manage stormwater on site, to the maximum extent possible. The manual focuses on vegetated facilities – including green streets, vegetated planters, rain gardens and ecoroofs – and encourages retention and enhancement of tree canopy through established "best management practices" and stormwater management credit for trees on properties and parking strips. These approaches reduce the amount of stormwater entering engineered or "grey" stormwater facilities, mimic natural functions and provide numerous benefits for watershed health, often at less cost then traditional "grey" or engineered solutions. They provide the following benefits:

- Absorb and infiltrate runoff
- Replenish groundwater
- Filter and biodegrade pollutants from street runoff
- Provide wildlife habitat
- Help cool the urban environment
- Improve air quality and absorb carbon

The Stormwater Management Program includes a number of other efforts to promote to increase stormwater infiltration:

October 15, 2010 Page 21 of 88

- **Green Streets Policy** The 2007 policy clarifies that all City-funded development must meet stormwater management requirements with green streets facilities.
- 1% for Green Fund This fund supports construction of green street facilities that manage runoff from public rights-of-way and addresses watershed or infrastructure needs.
- Innovative Wet Weather Program Grants from the federal government help fund the City's program to construct and test innovative stormwater management projects.



Green Street: SE 55th & SE Belmont St.

- Sustainable Stormwater Program The City's Sustainable Stormwater Program uses funding, education and technical assistance to promotes the use of green streets, rain gardens, ecoroofs and other green infrastructure approaches.
- Grey to Green Initiative In 2008, the City initiated the Grey to Green Initiative, a 5-year program to invest \$50 million in "green infrastructure", in order to accelerate efforts to achieve the goals of the Portland Watershed Management Plan. Grey to Green funding is provided to:
 - o Add 43 acres of ecoroofs
 - Construct 920 new Green Street facilities
 - Plant 33,000 yard trees and 50,000 street trees
 - Control the spread of invasive weeds
 - Replace 8 culverts that block fish passage
 - o Purchase 419 acres of high priority natural areas

awareness and the use of sustainable





Portland Building Ecoroof

stormwater or green infrastructure approaches. Yet sources of ongoing funding are needed to maintain public facilities, such as green streets, and to hold the line or make progress in controlling the spread of invasive species after the 5-year initiative ends.

Columbia South Shore Water Quality Protection

The City's backup drinking water wells are located in the Columbia South Shore. To protect groundwater and surface water quality, and prevent spills that could contaminate the wells, the City of Portland regulates businesses in this area that handle hazardous materials. These regulations also help meet Title 3 standards for protecting Water Quality Resource Areas. The Columbia South Shore Well Field Wellhead Protection Program has been certified by the Department of Environmental Quality and is considered a statewide significant resource under Goal 5.

CSO Reduction and Portland Harbor Cleanup

The City's investment in the Big Pipe to reduce combined sewer overflows into the Willamette River also helps prevent pollutants from entering the river. Portland's participation in the Portland Harbor cleanup will help identify sources of pollution that have been conveyed to the Willamette and are detected at the Superfund site.

Additional Programs

Several additional voluntary programs relate to the City's management of its watersheds. For example, Watershed Revegetation, Community Stewardship, and Naturescaping for Clean Rivers programs, managed by BES, support Title 3 standards that call for restoring degraded Water Quality Resource Areas.

EMERGING EFFORTS

Analysis of Ecosystem Services

Since its inception, Portland's environmental planning program recognized the value of protecting some environmentally-sensitive lands for the variety of services they provide. More recently the field of economics has begun to systematically acknowledge and quantify the benefits received from natural resources and ecosystem processes provided. These evaluations can inform planning efforts for land use, hazard mitigation, infrastructure and parks. These studies identify services in five categories:

- Provisioning such as the production of food and water
- Regulating, such as the control of climate and disease
- Supporting, such as nutrient cycles and crop pollination
- Cultural, such as spiritual and recreational benefits
- Preserving, which includes guarding against uncertainty through the maintenance of diversity

The following are examples of studies of ecosystem services conducted in the Pacific Northwest:

- Comparative Valuation of Ecosystem Services: Lents Project Case Study (2004) This study assessed the value of the Lent's Flood Abatement Project by quantifying and valuing the ecosystem services provided by project including flood abatement, biodiversity maintenance, air quality improvement, water quality improvement and cultural services.
- Economic Benefits of Large Patches of Tree Canopy: A Second-Stage Hedonic Price Analysis (2005) – This study assessed the value of increasing tree canopy on property values in Portland.
- A New View of the Puget Sound Economy: The Economic Value of Nature's Services in the Puget Sound Basin (2008) – This study assessed the value of Puget Sound Basin ecosystems including flood protection, water supply and filtration, food, habitat, waste treatment, climate regulation, recreation and other benefits. A partial valuation of these services shows a range of economic benefits between \$7.4 billion to \$61.7 billion/year.

October 15, 2010 Page 23 of 88

Local Planning for Climate Change

A number of local efforts are emerging to identify, reduce and prepare for the anticipated effects of climate change. These are two notable examples that should inform planning for Portland's future:

Climate Action Plan 2009 – This City of Portland plan sets targets, policies and strategies aimed at reducing carbon emissions by 80 percent by 2050. The plan acknowledges the role of the urban forest and natural system in addressing climate change by sequestering carbon, cooling and shading buildings in the summer, and lessening heat loss in the winter. The plan calls for increasing tree canopy to cover one-third of the city. It also calls for reducing stream temperatures as an indicator of overall watershed health.

Climate Leadership Initiative, Lower Willamette Subbasin – The Climate Change Initiative at University of Oregon brought together local scientific experts to examine how climate change is likely to impact habitats and species within the lower Willamette River areas. They expect the following changes within the area:

- Increase of invasive species
- Loss of existing habitat and species diversity
- Change in migration patterns and habitat range
- · Loss of culturally-important species and landscapes
- Increased flooding
- Reduced water quality

Their analysis included the following recommendations that relate to the Portland area:

- Protect existing high-quality habitats and floodplains
- Increase the complexity of streams
- Protect genetic diversity and species recovery opportunities
- Reconsider species management, including threatened and invasive species, understanding that species' territories with shift
- Identify low-impact development principles and policies
- Promote water and energy conservation
- Accommodate human population increases
- Build ecological literacy

Bird-friendly Development

Awareness is growing about the dangers that birds face in urban environments. Because birds are unable to perceive glass, they experience risks due to nighttime lighting, reflective surfaces, and transparent glass structures. To reduce these risks, some cities are instituting nighttime lights-out programs for office buildings. Chicago and Toronto are leading efforts to create bird-safe cities by adopting bird-friendly development guidelines. These issues are relevant in Portland, which has key nesting and feeding areas, like Oaks Bottom and Smith and Bybee Lakes, located near highly-

developed areas and a variety of, raptors – including Peregrine falcons, Bald eagles, Osprey and hawks – living in or near downtown.

Urban Conservation Treaty for Migratory Birds

Portland provides critical habitat for over 200 species of birds that live in or pass through the area and is one of five U.S. cities participating in the Urban Conservation Treaty for Migratory Birds to protect migratory birds and enhance their habitats. The U.S. Fish & Wildlife selected Portland as a pilot project city due to its location in the Pacific Flyway.

October 15, 2010 Page 25 of 88

CHAPTER 3: THE WATERSHED APPROACH

WHAT IS A WATERSHED?

A watershed is the area that catches rain and snow and drains into a corresponding river, stream or other waterbody. It is a geographic area that begins at ridge tops (highest elevations) and ends at a river, lake or wetland (lowest elevation). Within a watershed, there can also be subwatersheds. These drainage areas are smaller and are defined by their tributaries (COP 2004).

The Framework for Integrated Management of Watershed Health defines a watershed as: "A topographically discrete unit or stream basin that includes the headwaters, main channel, slopes leading to the channel, tributaries and mouth area" (COP 2005a).

Portland contains five watersheds representing its largest urban waterbodies (Figure 3). These are the Columbia Slough, Willamette River, Johnson Creek, Fanno Creek and Tryon Creek. There are also many sub-watersheds that have been identified and are used for planning purposes. For example, Portland's share of the Willamette River watershed consists of 27 subwatersheds (such as Stephens Creek), with drainage areas of a few square miles or less.

Another watershed of great importance to the residents of Portland is the Bull Run watershed. The City owns approximately 5% of the watershed with the rest being primarily US Forest Service land. Because the watershed has been managed in a way that maintains its exceptional conditions, Portlanders benefit from consistently high quality drinking water. Because of its importance, management activities in the Bull Run watershed and the surrounding management unit are restricted. All commercial logging, including thinning and salvage cutting, has been prohibited in the watershed since 1996 and 76% of the 102 square mile watershed has never been logged. The watershed is closed to public access and the area is required by federal law to be managed jointly by the City and the US Forest Service for the purpose of protecting the Portland drinking water supply. Although anadromous fish have been impacted by the Bull Run dams built to store water supply, the Water Bureau was granted an incidental take permit in 2009 from the National Marine Fisheries based on the bureau's 50 year habitat conservation plan to address these habitat impacts.

THE PORTLAND WATERSHED MANAGEMENT PLAN

The Bureau of Environmental Services (BES) completed the Portland Watershed Management Plan (PWMP) in 2005 in order to focus efforts to protect and restore the natural systems within the city's boundaries. The PWMP lays out an integrated, system-wide approach to improve watershed health by identifying goals, objectives, strategies and actions to protect natural resources and improve ecosystem functions citywide. Since its adoption, the PWMP has been instrumental in assisting bureaus' consideration of watershed health as projects are designed and implemented. (COP BES 2005).

THE WATERSHED APPROACH

In the past, City planning efforts often focused either on land uses or on water quality. The PWMP's "watershed approach" offers an alternative – it considers the links between what happens on the land and the conditions of streams, rivers and other waterways. The plan builds on the technical analyses found in the *Framework for Integrated Management of Watershed Health* (December 2005), individual watershed characterizations, existing watershed plans and technical memorandums. The PWMP also provides a holistic approach for meeting numerous state and federal regulations for water quality, species recovery, pollution prevention and natural resources, including those listed in Table 1, below. It does this by focusing on four goals that are fundamental to watershed health:

- **Hydrology:** Move toward normative stream flow conditions to protect and improve watershed and stream health, channel functions, and public health and safety.
- Physical habitat: Protect, enhance, and restore aquatic and terrestrial habitat conditions
 and support key ecological functions and improved productivity, diversity, capacity, and
 distribution of native fish and wildlife populations and biological communities.
- Water Quality: Protect and improve surface water and groundwater quality to protect public health and support native fish and wildlife populations and biological communities.
- Biological Communities: Protect, enhance, manage and restore native aquatic and terrestrial species and biological communities to improve and maintain biodiversity in Portland's watersheds. (COP BES 2005).

Because of the comprehensive nature of the PWMP, this background report draws from its descriptions of watershed conditions, with supplemental information provided where conditions have changed.

Table 1: Regulatory Drivers

October 15, 2010 Page 27 of 88

International

Migratory Bird Treaty Act

This act is a treaty between the U.S., Canada, Japan, Mexico and Russia that makes it illegal to take, kill or possess migratory birds.

Federal

Clean Water Act (CWA)

This law focuses on surface water pollution in order to restore and maintain the chemical, physical and biological integrity of the nation's waters so that they can support "the protection and propagation of fish, shellfish, and wildlife and recreation in and on the water." The law is implemented by regulating discharges into water bodies and working to ensure that surface waters meet standards.

Safe Drinking Water Act (SDWA)

This is the primary federal law protecting drinking water quality. This is carried out by setting drinking-water standards, protecting water sources, funding water system improvements and supporting public education.

Endangered Species Act (ESA)

The purpose of this law is to protect critically imperiled species from extinction. Any action that may jeopardize the existence of threatened or endangered fish, wildlife and plant species or their critical habitat is considered unlawful.

Comprehensive Environmental Response, Compensation, and Liability Act (CERCLA), commonly known as Superfund This law was developed to clean up abandoned or uncontrolled hazardous waste sites. It provides the authority to respond to releases or threatened releases of hazardous substances that may endanger public health or the environment.

State

State Land Use Planning Goals and Requirements

Oregon has a program for land use planning based on 19 Statewide Planning Goals. The state's policies on land use, citizen involvement, housing, natural resources, etc. are expressed through these goals. Goals are achieved through local comprehensive plans.

Another driver for developing the PWMP was the stormwater management needs across Portland. A large amount of money has been invested in water infrastructure – not only to transport water to homes for usage but also to transport wastewater away from homes to treatment plants and discharge to rivers. Storm systems collect excess water that runs off street and building surfaces and moves it away in order to minimize problems associated with too much rainwater (i.e. street or property flooding). In the past, increases in stormwater volumes were handled by increasing the capacity of pipes, however the costs associated with that work can be significant (COP BES 2005). With the watershed health approach, the preferred method to handle stormwater is to mimic natural systems and infiltrate it as close to its source as possible, whenever practicable. Trees, ecoroofs,

green streets and swales capture and filter precipitation that would otherwise have to be directed through pipes into rivers or streams.

Although the PWMP was spurred by these drivers, it has broader benefits – its ecological principles set a holistic direction for achieving watershed health within an urban setting. The PWMP goals can focus attention on the source of environmental problems (how we build, develop and expand) rather than the symptoms of the environmental problems (what happens when we build, develop or expand poorly). By incorporating the PWMP into the Portland Plan, the City can more strategically address its environmental challenges.

October 15, 2010 Page 29 of 88

CHAPTER 4: CITYWIDE CHARACTERIZATION

LOCATION

Portland is situated midway between the Coast Range and the Cascade Mountains – about 30 miles from each. The city is located about 65 miles inland from the Pacific Ocean, at the confluence of the Columbia and Willamette Rivers, which are influenced by tidal activity, as is the Columbia Slough. Elevations range from 20' along the Willamette River to 1040' at Council Crest in the West Hills and 1050' at Mt. Scott in the southeastern portion of the city (COP BES 2005).

Portland encompasses 130 square miles, but its streams and tributaries are part of the 11,478 square mile Willamette River Basin, which is shared with many upstream cities and counties. The Willamette River Basin is the largest river basin in Oregon. Thirteen major tributaries join the Willamette as it stretches 187



Figure 1: Columbia and Willamette Rivers Watersheds

miles from its headwaters to its confluence with the Columbia River at Kelley Point. Along its course, the river passes through forests, farmland, small towns, and large cities (COP BES 2005).

Portland is bound on the north by the Columbia River. Its basin – the sixth largest drainage basin in the U.S. – covers nearly all of Idaho, large portions of Washington, Oregon, and British Columbia and small portions of Montana, Wyoming, Utah and Nevada. Although Portland occupies only about 1/16 of one percent of the 219,000 square mile Columbia Basin, the city sits at an important ecological crossroads – namely the confluence of the Willamette and Columbia Rivers (COP BES 2005). Portland's small corner of both of these large systems is important to the region's economy, culture, and the fish and wildlife that live and migrate through the area.

TOPOGRAPHY

Portland's topography is significantly different on the east and west sides of the Willamette River. It is generally flatter on the east side of the Willamette River and along the south shore of the Columbia River. Steep slopes exist on the outer west (Tualatin Mountains – West Hills) and southeast areas of the city, where several lava domes, including Mt. Tabor, Rocky Butte, Powell Butte, Kelley Butte, Clatsop Butte, and Mt. Scott are prominent features. The current geological character of the basin was defined thousands of years ago when the Missoula Floods, a series of catastrophic floods, inundated the area. Floodwaters carried and deposited large quantities of silt, sand, gravel, cobbles and boulders, while erosion or deposition activity during that time influenced or created the ridges, terraces, channels and depressions seen throughout the basin today (Snyder 2008).

SOILS

Soils on the west side of the Willamette River vary from clay loam, with low permeability and relatively high erosion potential, to gravelly loams, which are relatively well drained and moderately permeable⁸. The flat areas along the west bank of the Willamette River are urban and highly disturbed, consisting mostly of fill. On the east side of the Willamette River, soils are also highly variable, highly disturbed and generally urban (i.e. with impermeable surfaces). Much of the area along the Columbia River has been filled with dredged sand, which drains very well. In undisturbed areas along the Columbia River, percolation rates are very slow. Areas south of Columbia Boulevard have soils that drain well. In the southeast areas of the city, soils vary from moderate to low permeability (COP BES 2004).

CLIMATE

Portland's current climate is described as mild throughout the year. Cool wet winters lead to warm, drier summers. Average annual precipitation is 37 inches (measured at the airport), but is somewhat variable throughout the basin with precipitation increasing eastward to the foothills of the Cascades. Half of the annual precipitation falls during the months of December, January and February with less in the spring and autumn and very little in July and August (Snyder 2008).

HYDROLOGIC CYCLE

Understanding the hydrologic cycle is key to understanding watershed health. As rain falls to Earth, it eventually fills the rivers, which flow back to the sea. How those rain drops travel differs greatly in developed and undeveloped areas. Where there is little development, the water is absorbed into the ground, used by vegetation and trees, and/or flows into streams or rivers.

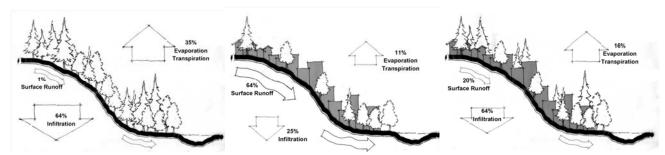


Figure 2: Hydrologic cycle scenarios relative to impervious surface cover

In developed portions of the city, rain travels in multiple ways. It can be absorbed into the ground in landscaped areas or it can also hit impervious surfaces, flow over solid ground, and then into stormwater collection systems. From there, how and where it travels depends on the area's stormwater facilities. It may percolate into the ground or groundwater via sumps. It could enter the

October 15, 2010 Page 31 of 88

.

⁸ Permeability is a measure of the grain size, grain sorting, cementation and fracturing of the aquifer matrix. When the material is coarser, the permeability is greater, meaning the water (or other fluids) move through quicker.

sewer system and be sent to treatment facilities. It might be channeled into surface streams. Or it could infiltrate into the ground via on-site stormwater facilities, such as swales or green streets. As rainwater travels these various pathways, it can pick up and carry pollutants and gain velocity until it pours into local streams. Alterations to the natural hydrologic cycle can contribute to localized problems such as flooding, water quality problems, contaminated fish, basement sewer back-ups and a need for substantial investments in infrastructure to redirect the water (COP 2004).

As can be seen in Figure 2, some impacts associated with development can be mitigated by incorporating vegetation and stormwater infiltration.

PORTLAND'S WATERSHEDS

In order to develop solutions to problems that affect watershed health, it is essential to understand a watershed's unique characteristics. Table 2, below, provides a general overview of the size, stream length, general topography and jurisdictions of Portland's watersheds: Columbia Slough, Willamette River, Johnson Creek, Fanno Creek and Tryon Creek. The Johnson Creek watershed has the largest drainage area and the longest stream length within the city's boundaries. However, the Willamette River watershed is

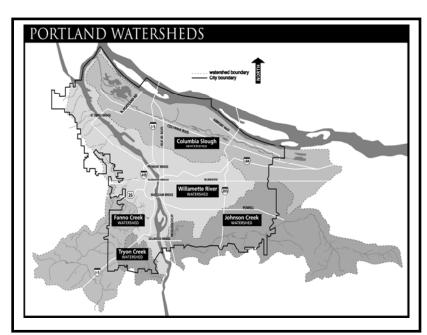


Figure 3: Portland's five watersheds

much larger, when its entire length and drainage area is considered. The Tryon Creek watershed has the smallest drainage area and stream length in Portland.

TABLE 2. GENERAL OVERVIEW OF PORTLAND'S WATERSHEDS						
Watershed	Drainage area (square miles)	Stream length (miles)	General topography	Jurisdictions (other than Portland)		
Columbia Slough	51 (42 in PDX)	19	Floodplains ⁹	Troutdale, Fairview, Gresham, Maywood Park, Wood Village; Multnomah County		
Fanno Creek	32 (7 in PDX)	15	Steep slopes	Durham, Tigard, Beaverton; Washington County		
Tryon Creek	6 (5 in PDX)	7	Steep slopes	Lake Oswego; Multnomah and Clackamas Counties		
Johnson Creek	54 (20 in PDX)	25	Floodplains and steep terrain	Milwaukie, Gresham, Happy Valley; Multnomah and Clackamas Counties		
Willamette River	11,478 (69 in PDX)	187 (17 in PDX)	Floodplains and steep slopes	Many jurisdictions, including Salem, Eugene, and Springfield.		

By considering each watershed's specific characteristics and issues along with the PWMP goals it is possible to identify effective actions to improve conditions overall.

October 15, 2010 Page 33 of 88

_

⁹ A floodplain is flat or nearly flat land adjacent to a stream/ river that experiences occasional or periodic flooding. It includes the floodway, which is the stream channel and the adjacent areas that carry flood flows, and the flood fringe, which are considered to be the areas covered by the flood, but which do not experience a strong current.

CHAPTER 5: HYDROLOGY

GOAL: "Move toward normative stream flow¹⁰ conditions to protect and improve watershed and stream health, channel functions, and public health and safety."

IMPORTANCE OF HYDROLOGY

Hydrology focuses on the properties, distribution, and effects of water on the earth's surface, in the soil and underlying geology, and in the atmosphere. Flooding and precipitation are hydrologic conditions.

Hydraulics focuses on the practical applications of water—the act of operating, moving, or employing water in motion. A levee is a hydraulic mechanism.

Historically, cities were commonly built along river corridors where people could fish, farm fertile floodplains, and build businesses near shipping and distribution networks. However, river systems are dynamic – constantly changing. As cities grew, people often filled the floodplains and controlled river flows with reservoirs and dams, giving people the sense that they could safely build next to streams and rivers without consequence.

As a result, rivers become degraded, not only because of pollution, but because of development on its edges. When waterways are disconnected from floodplains, the size and complexity of the riparian fringe between water and uplands is reduced. This has a negative impact on the important links between aquatic and terrestrial ecosystems (COP 2005a). Stream flow changes affect water temperature, which can be detrimental to the survival of many aquatic species (COP 2004). River productivity can be significantly affected if groundwater recharge/discharge, which normally occurs

in floodplains, is reduced. When floodplains are developed and banks are hardened, water isn't able to infiltrate during high flows, which can lead to flooding and associated property damage and threatens human safety. And when the landscape cannot absorb and filter rain naturally, dealing with stormwater becomes an enormous and costly challenge.

Hydrology is considered one of the most basic and critical forces shaping the structure, dynamics and function of river ecosystems. Flow dynamics affect nearly every ecosystem function, including habitat formation and maintenance, the flow of energy and materials, temperature, the transport of nutrients and contaminants, and the composition of biological communities (COP 2005a). Because of the critical importance of hydrology, restoration of other watershed components may have limited benefits unless significant elements of normative flow are restored (COP 2005a). For these reasons, hydrology is the first PWMP goal.

PRECIPITATION AND HYDROLOGY

Rainfall and groundwater recharge (water that has infiltrated from the surface into groundwater) are the primary sources that feed local streams. While mountain snow melt also feed rivers and

4.0

¹⁰ Normative flow has the magnitude, frequency, duration, and timing essential to support salmonids and other native species.

streams, within Portland, only the Willamette River and Columbia River gain significant water volumes from snow melt.

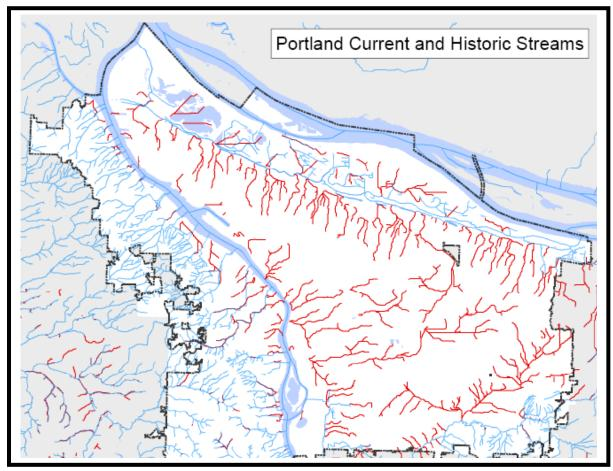


Figure 4: Portland's current and historic streams (Source: BOP June 2007).

While rainfall patterns have been relatively consistent over time, the stream systems have undergone significant changes. Prior to development, the Columbia Slough consisted of a system of side channels, lakes and wetlands that covered the entire Columbia River floodplain between the mouths of the Willamette and Sandy Rivers. Johnson Creek and the Willamette River also contained numerous wetlands and broader floodplains (COP BES 2005a).

Across the city, there once was a greater variety of streams (see red streams in Figure 4). As development occurred, many of these streams were filled or routed to underground pipes. The riparian areas along these small streams were lost along with the important habitat and water filtration/detention functions associated with them. Levees and dams were built, wetlands and floodplains were filled, and vegetation was removed. Even when streams remained, portions were straightened, piped, forced into culverts, or disconnected from their floodplains. In addition, streets, buildings and parking lots prevented rainwater from soaking into the soil or being taken up by trees or other vegetation. As a result, hydrologic conditions in the watersheds have been significantly altered. Increased quantity and velocity of runoff causes streams to rise and fall more quickly, which

October 15, 2010 Page 35 of 88

in turn, contributes to stream bank erosion and flood damage, destroys natural habitat, and pollutes area streams.

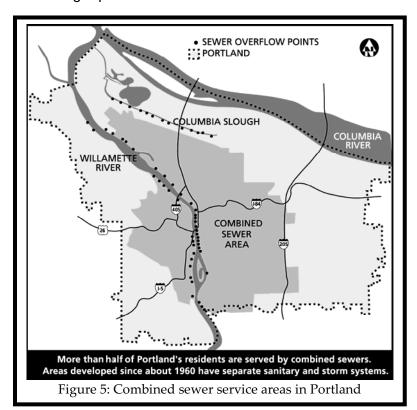
STORMWATER

Because the natural processes for absorbing and filtering rainwater have been altered, large quantities of stormwater need to be managed by local jurisdictions. Portland's annual precipitation translates to about ten billion gallons of stormwater runoff per year (COP BES 2007-2008). Managing stormwater at its source has been a City priority for more than a decade, in part due to the high cost of large infrastructure such as the Big Pipe.

HOW STORMWATER IS HANDLED

The City of Portland manages stormwater in several ways. Older Portland neighborhoods have a combined sewer system, which collects stormwater runoff from streets and sewage from buildings in the same pipes. Most of this mixture flows to the treatment plant. But when it rains, some combined sewage overflows to the Willamette River.

In much of Portland, either east of 52nd Avenue or north of Fremont Street, stormwater runoff flows into the ground via sumps, also known as underground injection control (UIC) facilities. Sumps are perforated, vertical pipes usually connected to sedimentation manholes, which help remove pollutants. Sedimentation



manholes collect stormwater, allowing solids to settle to the bottom and trapping oils and greases in the manhole before the treated stormwater flows to the sump and percolates into the ground.

The rest of Portland has a separate storm sewer system. Sanitary sewers carry sewage from buildings to the treatment plant, and stormwater runoff flows to streams through public and private pipes, drainages, swales and other stormwater conveyances. Stormwater runoff that isn't properly managed can cause stream bank erosion, landslides and flooding, and harm water quality.

LOOKING FORWARD...

The City is investing about \$1.4 billion over 20 years to construct large tunnels to collect combined stormwater and sanitary sewage and direct it to the Columbia Boulevard Wastewater Treatment Plant. The West Side Pipe is now operating and the East Side Pipe will be ready by 2011. As a result of efforts to date, CSOs to the Columbia Slough have been reduced by 99% and CSOs from

the west side of the Willamette River have been controlled to meet ODEQ regulations. When the east side part of the Big Pipe project is completed, the volume of combined sewage and stormwater that now overflows to the Willamette River will be reduced by more than 94%; combined sewers will overflow an average of three times each winter and once every three summers instead of every time it rains. (COP BES 2007-2008).

Outside of the combined sewer area (in the separated system), in areas where groundwater is high, the City is redesigning some UICs and replacing others with swales and other green stormwater management facilities to increase the distance between the bottom of the UIC and groundwater. These types of facilities replenish groundwater supplies that feed cool, clean water to rivers and streams.



Glencoe Elementary School rain garden

Because of the high costs associated with capital projects such as the Big Pipe project, there has been a shift in focus over the last ten years to managing stormwater closer to its source. An important tool for doing this is the *Stormwater Management Manual*. Adopted in 2004, the manual outlines requirements for development and redevelopment projects on both private and public property, emphasizing the use of vegetated surface facilities, such as rain gardens, stormwater planters or other landscaped stormwater facilities. This relieves the burden on Portland's sewer system and mimics the natural way water is absorbed into the ground.

The urban forest – street and trees in park and private property – also provides important stormwater management benefits along with many other benefits. Currently, trees in parks and along streets save the City over \$11 million in stormwater management annually costs by intercepting nearly half a billion gallons of stormwater. If the benefits of other vegetation are included (i.e. shrubs and grasses), the interception of stormwater increases to 1.3 billion gallons annually – saving almost \$36 million in processing costs (COP PP&R 2007). Further detailed information on the stormwater management infrastructure and urban forest can be found in the Infrastructure Condition and Capacity and Urban Forest background reports.

HYDROLOGIC INFLUENCES

The hydrology of Portland watersheds differs depending on an area's natural and built characteristics. Table 3 describes some of the natural landscape influences on hydrology and seasonal streamflows and helps explain the differences in hydrology within each watershed. For example, in Tryon Creek, the soils are slow to infiltrate and the natural topography is steep. This means that when it rains, the water runs off the land surface quickly, and flows into local streams where flow velocities increase rapidly leading to a high frequency of landslides, bank erosion and channel incision.

October 15, 2010 Page 37 of 88

Topography and soil drainage also have an impact on flood conditions. Columbia Slough has flat topography and flooding is controlled by levees. Johnson Creek has mixed topography, but is flatter in the middle sections of the watershed. Because of watershed conditions, past filling of the floodplain and channelization of the creek, Johnson Creek floods about every other year.

TABLE 3. LAI	TABLE 3. LANDSCAPE INFLUENCES ON HYDROLOGY.					
WATERSHED	TOPOGRAPHY	SOIL DRAINAGE	AVERAGE GAGED FLOWS – WINTER	AVERAGE GAGED FLOWS – SUMMER		
Columbia Slough	Flat	Poorly draining to well draining	Lower Slough (9 miles) is tidally influenced. Middle and Upper Slough flow controlled by pumping and managing gravity gates.	Lower Slough (9 miles) is tidally influenced. Middle and Upper Slough, flow controlled by pumping and managing gravity gates.		
Fanno Creek	Moderate to steep slopes	Mostly poorly draining soil	5 cfs ¹¹	< 1 cfs		
Tryon Creek	Steep slopes – up to 60-75% ¹²	Slow to very slow infiltration rates Low soil permeability	10 cfs	< 1 cfs		
Johnson Creek	Varies – Floodplains and steep slopes (from 1- 25%, 1-30%, and >50%)	Varies – Very low in clay areas to high permeability	54 cfs	< 5 cfs		
Willamette River	Varies Westside – steep slopes Eastside – relatively flat	Westside – low to moderately high permeability Eastside – mostly moderately high permeability	20,000 cfs (tidally influenced)	5,000 cfs (tidally influenced)		

The City of Portland takes an active approach to restoring environmentally-sensitive land to more natural conditions. For example, through the Johnson Creek Willing Seller Program the City purchases targeted properties for creek and floodplain restoration projects to improve water quality, enhance habitat and reduce the frequency of damaging floods. As of October 2010, 276 acres of property have been purchased through this program.

۸,

¹¹ Cubic feet per second

¹² Severe landslide potential is considered to be 30%.

Table 4 describes the development factors that influence the hydrology of a particular watershed. When development occurs in a previously undeveloped area, the storage and flow of water can be significantly altered. Residential and commercial development compacts soils and creates impervious areas, decreasing infiltration and increasing surface runoff (U.S. EPA no date).

Development varies by watershed. Fanno Creek is zoned predominately for single family housing (83%) in contrast to the Columbia Slough, which has 32% of land zoned for single family. While higher density areas generally contribute higher pollutant loads to water systems on an acre-for-acre basis because of the extent of disturbed land and human activity, recent research suggests that higher density development has less <u>overall</u> impact on regional water quality because it reduces the amount of impervious surface and runoff <u>per unit</u>, as compared with a low-density development pattern (U.S. EPA no date).

Research continues to show a strong connection between the percent of total impervious area and watershed health. As the percentage of impervious surfaces within a watershed increases, there is less groundwater recharge, increased surface water runoff after storms and higher pollutant delivery to streams (COP 2005a). Several studies have shown that a watershed with 10% impervious surface coverage is likely to become impaired (U.S. EPA no date). At 25%, severe impairment occurs. All of Portland's watersheds exceed this level. Fortunately, restoration projects have shown that it is possible to improve the biological diversity in urban streams through stormwater retrofits and physical habitat improvements (Schueler 2000).

Climate change is also likely to influence local hydrology. While it is certain that temperatures will increase globally, analysis is just emerging regarding the anticipated local impacts. Though the extent and specifics of those impacts cannot yet be predicted with a high level of certainty, it is reasonable to expect that rising sea levels and changing weather patterns will affect and likely increase the extent of local floodplains.

Preserving open space areas, natural resource areas, parks and some rural lands is one strategy to offset develop-related impacts in a watershed. A variety of tools are used to protect natural areas. Properties can be acquired by public agencies or nonprofits and preserved as open space. Planned developments can cluster housing on less-sensitive areas and set aside communally owned open space. Conservation easements have also been used to protect significant resources on private property.

One tool the City uses to protect and conserve natural resources and to comply with State Land Use Planning Goal 5 is zoning – specifically environmental overlay zones (as described in Chapter 2). Table 4 shows that Tryon Creek watershed has the largest acreage in environmental protection overlay zoning (17%), while Fanno Creek watershed has the least (5%). Tryon Creek watershed also has the largest overall percentage in combined conservation and protection environmental overlay zones (31%), while Fanno Creek and Columbia Slough have the least (14%).

October 15, 2010 Page 39 of 88

TABLE 4. DEVELO	TABLE 4. DEVELOPMENT INFLUENCES ON HYDROLOGY				
WATERSHED AREA (ACRES)	CURRENT ZONING (ACRES) (% OF WATERSHED)	ENVIRONMENTAL ZONES (ACRES) (% OF WATERSHED)	IMPERVIOUS AREA (ACRES) (% OF WATERSHED)		
Columbia Slough (27,156)	Industrial - 11,658 (43%) Single family - 9147 (34%) Multifamily - 1745 (6%) Parks/Open space - 3668 (14%) Commercial - 938 (3%)	Conservation –1624 (6%) Protection – 2128 (8%)	9,727 (36%)		
Fanno Creek (4,660)	Single family – 3,813 (82%) Multifamily - 409 (9%) Parks/Open space - 254 (5%) Commercial - 177 (4%)	Conservation – 440 (9%) Protection – 253 (5%)	1,164 (25%)		
Tryon Creek (3,044)	Single family – 2122 (70%) Parks/ Open space - 586 (19%) Multifamily - 188 (6%) Commercial - 147 (5%)	Conservation – 430 (14%) Protection – 527 (17%)	666 (22%)		
Johnson Creek (13,139)	Single family - 8126 (62%) Multifamily - 2094 (16%) Parks/Open space - 1757 (13%) Commercial - 617 (5%) Industrial - 539 (4%)	Conservation –1344 (10%) Protection –1040 (8%)	3,702 (28%)		
Willamette River (38,211)	Single family - 13,487 (35%) Industrial - 8260 (22%) Parks/Open space - 8592 (22%) Multifamily - 4291 (11%) Commercial - 3580 (9%)	Conservation –2244 (6%) Protection – 5087 (13%)	13,397 (35%)		

^{*}Information in this table is based on GIS spatial analysis. Zoning data was last updated in May 2008. Environmental zone data is current as of April 2009.

GROUNDWATER

Groundwater is water located in the soil pore spaces and fractures beneath the ground surface. If a geologic unit is saturated, permeable, and has the ability to transmit usable quantities of water, then it is called an aquifer. The depth from the ground surface to where the rock becomes completely saturated with water is called the water table (USGS 2009). Groundwater is recharged from water

infiltrating into the soil. In turn, groundwater flows to the surface through seeps, springs, and streams.

In 2008, the U.S. Geological Survey (USGS) published a report characterizing the estimated depth to groundwater in the Portland area. The greatest depth to groundwater (greater than 300 feet) is found in parts of the Tualatin Mountains, the foothills of the Cascade Range and much of the Boring Hills. The areas where shallow depths to groundwater are found include the low-lying areas along major streams and rivers specifically the following:

- Former stream channels extending from the confluence of Johnson Creek and Crystal Springs Creek northward to the Willamette River and southward to the Clackamas River
- Much of the area adjacent to Johnson Creek
- Area extending from Beggars Tick Marsh eastward to Holgate Lake at the west end of Powell Butte
- Area around Fairview Creek
- · West end of Lake Oswego

These areas of shallow depths to water are important to recognize because of concerns for stormwater management and the systems that are designed to allow for the infiltration of stormwater (Snyder 2008). Careful consideration of drainage patterns is needed to ensure that development in these areas does not create additional problems.

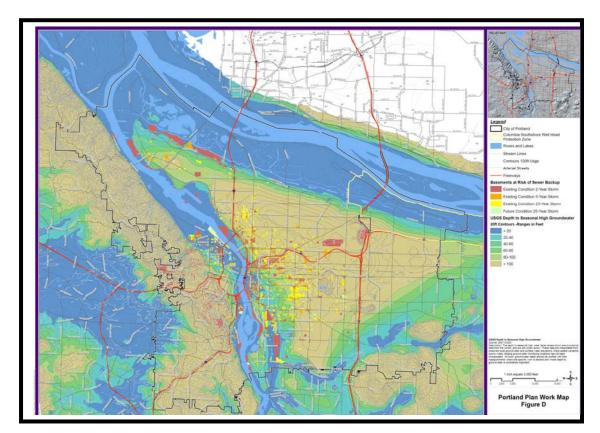


Figure 6: Portland's depth to groundwater and sewer backup risk

October 15, 2010 Page 41 of 88

HYDROLOGY - SUMMARY AND A LOOK AHEAD

Stream flow conditions in Portland do not meet the normative conditions as defined in the PWMP. Significant alterations such as increased impervious areas, piped streams, and impoundments have impacted the normal hydrological cycle. Summertime flows in urban streams are low, yet during rain storms, streams continue to be "flashy," meaning that rainwater moves quickly from the land to streams, causing stream elevations to rapidly rise and fall. When water moves too quickly across surfaces, little water infiltrates to replenish groundwater and recharge aquifers and can cut into banks, reducing riparian habitats.

During heavy rains, stormwater running of impervious areas flows into the combined sewer system, causing sewage to back up into basements in parts of the city. Some sewer pipes are nearly 100 years old and can no longer function as designed. In addition, many pipes are too small to handle large volumes of combined sewage and storm runoff. The City continues to work to improve hydrologic conditions in its urban streams and rivers because rivers that are connected to their floodplains and subject to natural hydrological dynamics maintain a wider variety of species and food webs (COP 2005a). For example, the Tabor to the River Project is replacing sewer pipes, planting thousands of trees, and adding green streets. Using a combination of pipe improvements and green infrastructure will eliminate or significantly reduce basement back-ups in this area.

Flooding persists and the frequency is increasing in parts of Portland. In the Johnson Creek watershed, recent floodplain restoration projects have enhanced natural floodplain functions on public property to reduce the frequency of local flood damage to private property. Through the Johnson Creek Willing Seller Program, BES continues to acquire floodplain property as part of a comprehensive program to reduce flood impacts, improve water quality and enhance wildlife habitat.

Although hydrologic problems persist, multiple strategies and actions are being implemented to move toward normalizing hydrology. The City has invested significantly in the Big Pipe Project, which collects stormwater and directs it to the treatment plant, as well as "green" stormwater management strategies. Monitoring of green streets, ecoroofs and other green infrastructure has demonstrated that these approaches are very effective at reducing flows into storm drains.

CHAPTER 6: WATER QUALITY

GOAL: "Protect and improve surface water and groundwater quality to protect public health and support native fish and wildlife populations and biological communities."

IMPORTANCE OF WATER QUALITY

Before construction of Portland's main sewage treatment plant in 1951, Portland's waterways were badly polluted. The sewers dumped raw sewage directly into the Willamette River and Columbia Slough. Industrial waste from canneries, paper mills, and slaughterhouses added to water quality problems. A 1927 Portland City Club report described the Willamette River as "ugly and filthy," and told how workers refused to handle logs taken from the Columbia Slough.

In the 1930s, after a few failed efforts from the legislature to end the pollution, citizens took the matter into their own hands. Using the state's pioneering initiative and referendum process, they put a measure on the 1938 ballot to establish a state sanitary authority charged with cleaning up the Willamette River. It passed, and Oregon's first environmental agency came into existence later becoming the Department of Environmental Quality (ODEQ 2009).

Protecting the quality of Portland's rivers, streams and groundwater keeps them safe for a multitude of beneficial uses such as drinking water, fish and wildlife habitat, recreation and irrigation. The vast majority of the water found on Earth is not available for human consumption – meaning that what is available should be managed very thoughtfully. Although raw sewage isn't flowing directly into streams, other pollutants such as toxic substances, pesticides, herbicides, stormwater, nutrients, and pharmaceuticals, as well as high temperatures, can affect the quality of Portland streams.

WATER QUALITY ISSUES

While water quality practices have improved overall, legacy pollutants continue to pose a problem for watershed health. These chemicals, such as DDT, were once used or produced by industry and remain in the environment; they are identified as water quality problems for both the Columbia Slough and Johnson Creek.

Because of contaminated sediment, the U.S. Environmental Protection Agency named the Portland Harbor (the area of the Willamette River between Swan Island and Sauvie Island) a Superfund site. Industrial waste disposal practices from many years ago, urban stormwater and agricultural runoff have all likely contributed to sediment contamination in harbor. A cleanup program is being led by the federal government; Bureau of Environmental Services (BES) represents city concerns in the cleanup.

Today, pollution in runoff from yards, streets and buildings – non-point source pollution – is the largest source of pollution in local waterways (ODEQ 2009). Sources include leaking septic systems, sedimentation, petroleum by-products, heavy metals, pet waste, fertilizers, pesticides and

4/20/2011 Page 43 of 88

an increasing amount of pharmaceuticals. Because of their impact on aquatic and marine systems, the Oregon Department of Environmental Quality will soon require an expanded community education program aimed at reducing the amount of "Priority Persistent Pollutants" (including pharmaceuticals and personal care products) entering sanitary treatment plants. Fecal contaminants from pets and tame waterfowl also contribute to elevated bacterial levels in local streams. These contaminants, along with fertilizers, are associated with risks to fisheries in streams, rivers, and even oceans (including ocean "dead zones" in 150 areas of the world, including Oregon).

The City of Portland, Metro, soil and water conservation districts and local watershed councils sponsor education programs for youth, home gardeners and pet owners aimed at changing practices to improve water quality by reducing non-point source pollution. Sustainable stormwater practices such as rain gardens and green street facilities reduce pollution by capturing pollutants and subjecting them to biological degradation. Riparian and floodplain protection and restoration projects can also help preserve or improve water quality by slowing and filtering surface runoff before it enters streams, wetlands and rivers.

ASSESSING WATER QUALITY

The State of Oregon is required to assess the quality of its waters and report results to the U.S. Environmental Protection Agency (EPA). The regulation and management of water quality to federal and state standards in Portland's streams occurs through the following process:

- Waters that do not meet standards are placed on a list referred to as the 303(d) list of impaired waters (referring to Section 303(d) of the Federal Clean Water Act).
- Once a water body has been "listed," a plan to improve water quality needs to be developed. This is done by establishing Total Maximum Daily Loads (TMDLs) written plans with analyses that establish how waterbodies will meet and maintain water quality standards. TMDLs identify the maximum amount of a pollutant the water body can assimilate without violating standards, sets load capacities and divides the load capacity among each source (ODEQ 2006).

Since the early to mid-1990s, the City has conducted a comprehensive monitoring program of its waterways. Sites have been monitored in dry and wet weather conditions. The data have been used to establish TMDLs, to meet permit requirements and to help inform management priorities.

All of Portland's major waterways – Columbia Slough, Fanno Creek, Tryon Creek, Johnson Creek and the Willamette River – have been placed on the 303(d) list and have established TMDLs to improve water quality (See Table 5).

One water quality limiting factor that all streams share is temperature. Temperature can affect the amount of dissolved oxygen in a waterbody and influence bacteria levels. If temperatures are too high, many aquatic species cannot survive. Oregon's stream temperature standard is set to protect specific salmonid life stages. For example, the numeric temperature criterion for salmon and steelhead spawning is 13° C. For their migration corridors, the criterion is 20° C. Johnson Creek's

7-day average daily maximum stream temperatures in the summer range from a low of 15° C (in Kelley Creek) to a high of 26 ° C where the creek intersects SE 92nd Avenue (ODEQ 2006). Improving temperature conditions requires restoring riparian vegetation, increasing cooler in-stream flows, and occasionally, narrowing stream channel widths (ODEQ 2006).

In March 2008, Portland submitted a comprehensive citywide TMDL implementation plan that outlines strategies for managing pollutant loads entering the listed water bodies for which Portland was named a designated management agency (COP BES 2008).

The Oregon Water Quality Index (OWQI) is a different way of describing water quality conditions in waterways. It is a defined set of water quality variables that are analyzed and combined to produce a score describing general water quality. Scores range from 10 (worst case) to 100 (ideal water quality), though any score below 80 is in the poor or very poor category. The water quality variables included in the OWQI are temperature, dissolved oxygen (percent saturation and concentration), biochemical oxygen demand, pH, total solids, ammonia and nitrate/nitrogen, total phosphorus, and bacteria¹³. The OWQI is a useful tool for showing general trends; however, it should not be used as the sole measurement of conditions in streams (COP BES 2008).

The following table (Table 5) summarizes water quality measures for each waterbody:

TABLE 5. WATER QUALITY MEASURES				
Waterway	TMDL Pollutants – Year TMDL Set	Oregon Water Quality Index (2006)		
Columbia Slough	DDT/DDE, dieldrin, dioxin, PCBs, lead, phosphorus, bacteria (E. coli), dissolved oxygen, pH, chlorophyll a^{14} - 1998	Very poor		
	Temperature– 2006			
Fanno Creek	Bacteria (E. coli), temperature, phosphorus, dissolved oxygen – 2001	Poor		
Tryon Creek	Bacteria (E. coli), temperature – 2006	Poor		
Johnson Creek	DDT, dieldrin, bacteria (E. coli), temperature – 2006	Very poor		
Willamette River	Dioxin – 1991	Fair to good		
	Mercury ¹⁵ , bacteria (E. coli), temperature – 2006			

4/20/2011 Page 45 of 88

.

¹³ The bacterial indicator for the OWQI changed from fecal coliform to E. coli in 2002.

¹⁴ Chlorophyll *a* is the predominant type of chlorophyll found in algae. High values are a primary indicator of nutrient pollution.

¹⁵ The mercury TMDL is a phased TMDL for which no load allocations and waste load allocations have been set of yet. Only reduction targets were set in 2006.

WATER QUALITY TRENDS

The main implementation process to address pollutants that have waste load allocations identified in a TMDL is the Stormwater Management Plan (SWMP). The SWMP is a requirement from the City's NPDES Municipal Separate Storm Sewer System (MS4) permit. Annual reports are submitted to ODEQ that describe the best management practices used to control stormwater pollutants and protect water quality. The annual report also provides information on water quality trends in the rivers and streams within Portland's jurisdictions. The trends described below are based on a review of data records, with some streams having longer periods of record leading to more conclusive results. The following overall water quality trends are for the 2007–2008 2008-2009, and 2009-2010 reporting years in the MS4 annual compliance reports¹⁶:

Columbia Slough – Water quality shows significant improvement trends, many of which result from a combination of removal of cesspools and septic system sources in upgradient groundwater, cleanup efforts of legacy pollutants and virtual elimination of combined sewer overflows. The increase in chlorophyll *a* due to algal growth throughout the Slough is of potential concern for aesthetic reasons and because it can result in the reduction in oxygen levels.

Fanno Creek – The water quality trends observed during the wet season are indicative of improving water quality. A combination of riparian improvements, instream bank stabilization, and upland stormwater management facilities may be responsible for these improvements.

Tryon Creek – Few significantly increasing temporal trends were found, most of them occurring during the dry season. In the wet season, the trend has been that temperature in the creek is decreasing and dissolved oxygen is increasing.

Johnson Creek – The water quality trends show some improvement, for nutrients and dissolved oxygen. With the exception of dissolved zinc, no significantly increasing trends for any constituents of concern were observed. While these trends are encouraging, it is not possible to draw any conclusions as to their cause. The sparseness of significant trends may be due to the relatively small data set (about seven years of continuous data collection).

Willamette River – The water quality trends are very positive during both the wet and dry seasons and may be related to the multiple efforts taking place in the watershed, including the reduction of stormwater discharges through combined sewer overflows. It is also of significance that water quality entering the city has greatly improved, probably as a result of the multi-faceted efforts throughout the entire Willamette River basin.

GROUNDWATER QUALITY

The City of Portland has an interest in ensuring the quality of groundwater in local aquifers for several reasons. In the summer, the City often uses the 27 municipal supply wells in the Columbia South Shore Well Field to augment the drinking water supply with groundwater. These wells are also an important source of water for emergency use, allowing the City to supply drinking water

_

¹⁶ http://www.portlandonline.com/bes/index.cfm?c=50289&

when the Bull Run watershed is unavailable and continue to operate the Bull Run system as an unfiltered source. Groundwater discharges also provide low temperature, high quality baseflow to local streams. And, with the climate changes anticipated in the next few decades, groundwater may play an increasingly important role in both water supply and streamflow.

Supply wells in the Columbia South Shore Well Field tap three different aquifers and are capable of producing approximately 100 million gallons of drinking water per day. Well depths vary from 120' to 670'. The supply wells are sampled at least once a year, more frequently when actively being used for municipal supply. Water from the supply wells meets all federal and state primary drinking water standards.

An extensive monitoring well network provides additional groundwater quality data and an early warning of potential water quality issues. Isolated areas of contamination have been identified in the proximity of the City's well field. These areas are relatively shallow and are a result of pollutants released in the past. ODEQ oversees the investigation, monitoring and cleanup of these sites to eliminate or reduce risk to the aquifers used for drinking water. The City's supply wells are also protected from the impacts of this near-surface contamination by one or more low permeability aquitards¹⁷ that prevent or limit the migration of pollutants into the primary drinking water aquifers. A state-certified groundwater water protection program regulates businesses that handle, store, or transport high-risk chemicals within the groundwater protection area.

WATER QUALITY – SUMMARY AND A LOOK AHEAD

Regulations controlling industrial discharges to rivers, streams and sewer systems have significantly reduced the pollution from these sources since historic times. The EPA is beginning the process of cleaning up decades of pollution at the Portland Harbor. City regulations continue to prevent pollution of groundwater and drinking water. Nonpoint source pollution is an ongoing issue, being addressed through sustainable stormwater approaches and public education efforts.

Investments in stormwater infrastructure have netted very positive results. Since 1990, Portland has reduced average annual CSOs from six billion gallons to about two billion gallons. CSO discharges to the Columbia Slough have been reduced by over 99 percent. When the East Side CSO tunnel is completed in 2011, combined sewers will overflow an average of three times each winter and once every three summers instead of every time it rains.

BES reports on the progress made toward improving water quality in the PWMP annual reports. Trending data in these reports show improvements in the Columbia Slough, Willamette River and Fanno Creek, yet, despite the progress made, problems still exist. All of Portland's streams are water quality limited and Johnson Creek and Tryon Creek do not show significant trends either towards improvement or degradation.

4/20/2011 Page 47 of 88

_

¹⁷ An aquitard is a relatively impermeable layer between aquifers that limits the flow of water between aquifers. Also called a confining layer, it offers protection to the aquifer below by inhibiting not only groundwater, but contaminants from getting into the aquifer.

CHAPTER 7: BIOLOGICAL COMMUNITIES

GOAL: "Protect, enhance, manage and restore native aquatic and terrestrial species and biological communities to improve and maintain biodiversity in Portland's watersheds."

IMPORTANCE OF BIOLOGICAL COMMUNITIES

A healthy watershed consists of physical and biological components that are linked together and are dependent on each other. Soil, vegetation and animals "self-organize" into systems that capture and process energy resulting in diverse, abundant and productive plant and animal species, including humans. Each species has an ecological function that another species may rely on for habitat or food supply. For example, plants convert the sun's energy into food for herbivores that eventually become food for carnivores. The character and abundance of individual species reflects the health of the environment upon which they depend (COP 2005a).

When one component of the system is weakened, other parts become increasingly vulnerable. For example, small patches of fragmented habitat are less likely than large habitat patches to sustain biological communities. The species that live in fragmented patches have less food and shelter available, leaving them vulnerable to predators. As one link is destroyed, other dependant parts begin to break apart as well. Because of this interconnection between all species, it is important to ensure the survival of all native terrestrial plant and wildlife communities (COP 2005a).

Over the last several years, a significant effort has been made to develop a broader body of information about the presence and life-cycle needs of native terrestrial plant and wildlife communities, and to use this information to set priorities for conserving and restoring of their habitat. These efforts include the draft watershed characterizations, the information documented by the Terrestrial Ecology Enhancement Strategy Advisory Group (TEESAG) and Portland's draft Natural Resource Inventory (NRI).

SPECIES PRESENCE

Portland is located on the Pacific Flyway and provides critical resting and feeding locations for migratory birds. Birds represent the majority of vertebrate diversity in the Portland Metro region with about 210 native bird species regularly frequenting the area. About 50% of these native bird species depend on riparian habitats for their daily needs, while 94% use riparian habitats at various times during their lives (Metro 2006). Eighteen bird species are listed as state or federal species of concern including the olive-sided flycatcher, streaked horned lark, and the vesper sparrow (Table 5). The streaked horned lark is also a federal candidate for listing under the Endangered Species Act.



Western Meadowlark

The Audubon Society's Christmas Bird Count, performed by hundreds of volunteers, can provide an indication of the presence of particular bird species. For example, bald eagles appear to be reestablishing themselves with the highest count of 34 birds observed in 2008, compared to previous lows of 3 in earlier years. In contrast, the streaked horned lark had a high count of 96 in 1940, but none were spotted in 2008 and only 5 were spotted in 2007 (Audubon 2009).

Fifty-four native species of mammals inhabit the Metro area. Eight species of mammals, or 13% of total species, are non-native. Of the native species, 28% percent are closely associated with water-based habitats, and another 64% use these habitats at various points during their lives. Eight out of nine bat species, such as the hoary bat, and four native rodent species, such as the red-tree vole, are listed as state or federal species of concern (Metro 2006).



Western Painted Turtle

A number of amphibian species (salamanders, toads, and frogs) inhabit the Portland area; however their existence is threatened by the non-native bullfrog, which preys on native amphibians. Of the native amphibian species, 69% rely exclusively on riparian habitat. Another 25% use these habitats during their life cycle. Two amphibian species are state-listed sensitive species; one is considered of concern at the federal level (Metro 2006).

Thirteen native reptile species inhabit the Portland area. The Western pond turtle and Western painted turtle are state and/or federal species of concern, largely due to loss of wetlands, nesting habitat (upland) and backwater habitats, and



Ameletid Minnow Mayfly

due to competition from introduced species. Two non-native turtle species, the common snapping turtle and red-eared slider, have established breeding populations in Portland and compete with native turtle species (Metro 2006).

Benthic (bottom-dwelling) macroinvertebrates are the base of the food chain for fish and other aquatic life. Throughout Portland, the diversity and numbers of benthic macro invertebrates are low because of a lack of suitable habitat, degraded water quality, and altered hydrologic conditions (COP BES 2004).

Both native and introduced species of cool-water and warm -water fish inhabit the Lower Willamette River. Common native species include sucker, reticulate sculpin, and various minnows including northern pikeminnow. Introduced species include smallmouth bass, black crappie, white crappie, and mosquito fish. Reticulate sculpin and redside shiner are the most predominant aquatic species in Portland's streams (COP BES 2004).

4/20/2011 Page 49 of 88



Steelhead Trout

Salmonid populations are much less abundant and diverse than previously existed in the area. However, thousands of anadromous salmonids, including steelhead, Chinook salmon, and Coho salmon, continue to swim through Portland on their way to spawning beds upstream and juveniles return as they migrate to the Pacific Ocean. Sub-yearling salmon are present in the Lower Willamette River and Columbia Slough year round. Two populations of salmonids are found in Johnson and Tryon Creeks. Cutthroat trout are the most abundant salmonid species in Portland streams (COP BES 2004).

SPECIAL STATUS SPECIES

As part of terrestrial species enhancement work, the City of Portland has developed a comprehensive wildlife species list of vertebrate wildlife species known to occur, or that could occur, in Portland, given their natural ranges and habitat requirements. A subset of those species is a list of Special Status Species – those

wildlife species whose range includes Portland that are officially listed or identified by various entities because they are in decline, rare, or have some other special concern:

- U.S. Fish and Wildlife Service: Candidate, Listed Threatened or Endangered, Species of Concern
- Oregon Department of Fish and Wildlife: Listed Threatened or Endangered, State Sensitive, State Strategy
- Oregon Natural Heritage Information Center: Ranked or Listed
- Oregon Watershed Enhancement Board: Priority
- Partners In Flight: Focal Species
- Northwest Power and Conservation Council Willamette Basin Subbasin Plan: Focal Species
- National Audubon Society: Watch List

The Special Status Species list (see Table 6) is intended to help land managers and planners identify actions that will help protect, restore, and enhance the survival of identified wildlife species.

The City of Portland has identified a combination of species and habitats to monitor to provide feedback on the effectiveness of efforts to improve habitat and biological communities over time. One of these species is the streaked horned lark. Portland could play an important role in improving the status of the species because some of the last remaining habitat and breeding populations between Puget Sound and the Upper Willamette Valley are found in Portland.¹⁸

The City is also monitoring the western painted turtle and the western pond turtle. The species' range in Oregon is relatively small and many areas where the species occurs in abundance are within or adjacent to urban areas, including in Portland. Surveys have been conducted in the Columbia Slough and Johnson Creek watersheds and site-specific management recommendations have been made regarding preserving native turtle populations.

ranges known to include Portland and are officially listed or identified by a state or federal entity, or wildlife organization as being in decline, rare or have some other special concern.

Special status species have

¹⁸ Terrestrial Ecology Enhancement Strategy: Summary and Update. City of Portland. June 2010.

4/20/2011 Page 51 of 88

The Great Blue Heron is a special status species, not because of declining numbers, but because it is an Oregon Watershed Enhancement Board (OWEB) priority species of cultural significance. For example, it is Portland's city bird.

A list of special status plant species was completed and documented in the Terrestrial Ecology Enhancement Strategy (TEES) Summary and Update. (See Table 7) These plants, known to occur in Portland, are officially listed as threatened or endangered. They contribute to the ecological integrity of Portland's ecosystem and provide important functions for other plants and animals.

TABLE 7. SPECIAL STATUS PLANT SPECIES IN PORTLAND				
Common name	Botanical name			
Bristly sedge	Carex comosa			
Columbia water-meal	Wolffia Columbiana			
Columbian white-top aster	Sericocarpus rigidus (syn Aster curtu\is)			
Columbian yellowcress, Columbia cress	Rorippa columbiae			
Dotted smartweed	Polygonum punctatum			
Golden Alexanders	Zizia aptera			
Golden Indian-paintbrush	Castilleja levisecta			
Grand redstem (loosestrife family)	Ammannia robusta			
Holy grass	Hierochloe odorata			
Howell's bentgrass	Agrostis howellii			
Howell's montia	Montia howellii			
Indian rice/black lily	Fritillaria camschatcensis			
Long-bracted knotsheath retrorse sedge	Carex retrorsa			
Loose-flowered bluegrass	Poa laxiflora			
Meadow checker-mallow	Sidalcea campestris			
Mountain lady's slipper	Cypripedium montanum			
Northern wormwood	Artemisia campestris var. wormskioldii			
Nuttall's waterweed	Elodea nuttallii			
Oregon bolandra	Bolandra organa			
Oregon sullivantia (coolwort)	Sullivantia oregana			
Pale bulrush	Scirpus pallidus			
Peacock larkspur	Delphinium pavonaceum			
Salt heliotrope	Heliotropium curassavicum			
Sierra mock-stonecrop	Sedella pumila			
Tall bugbane	Cimicifuga elata var. elata			
Texas bergia	Bergia texana			
Toothcup	Rotala ramosior			
Upland Nuttall's larkspur	Delphinium nuttallii			
Water howellia	Howellia aquatilis			
Weak bluegrass	Poa marcida			
Western wahoo	Euonymus occidentalis			
White rock larkspur	Delphinium leucophaeum			

WATERSHED-SPECIFIC TERRESTRIAL COMMUNITIES

Although the TEES and draft Natural Resource Inventory (NRI) work is comprehensive on a citywide scale, little information is available about the species present within specific watersheds.

Provided below is more specific information drawn from the 2004 Draft Watershed Characterization Summary, developed by BES to provide part of the background information for the Portland Watershed Management Plan (PWMP).

Columbia Slough – A large number of bird, mammal, reptile and amphibian species use the watershed at various points in their life cycles. The slough serves as a travel corridor along the Lower Columbia River and also sits along the Pacific Flyway and other migratory bird pathways. More than a dozen species of ducks, geese, and swans winter in the area, and neo-tropical migratory shorebirds and songbirds stop over in the slough during spring and fall or nest there in summer. Several great blue heron rookeries are present in black cottonwood groves along the slough. In 2002, it was estimated that the watershed hosted over 160 migratory, breeding, and wintering species of birds. In 2003, a bald eagle pair began nesting in the watershed. Several amphibian species, including red-legged frogs live in the area. Western painted turtles live in the watershed. The mainstem and secondary channels and lakes are home to beaver, muskrat, and northern river otter, as well as several species of bats. Coyote, black-tailed deer, and red fox live in the upland and riparian habitats.

Fanno Creek – At least 100 bird species are thought to use the watershed. Amphibians that may be present include the northwestern salamander, long-toed salamander, ensatina, and Pacific chorus frogs. Garter snakes are common. Mammals typical of the watershed include raccoons, opossums, skunks, muskrats and non-native fox squirrels. Several species of mice, shrews, moles, and voles also live in the watershed.

Tryon Creek – More than 60 species of birds reside within the watershed for at least a portion of the year. The watershed also supports a number of amphibians and reptiles, including frogs, salamanders, snakes, toads and turtles. The most common mammals are bats, beavers, black-tailed deer, chipmunks, coyotes, flying squirrels, mice, moles, opossums, rabbits, raccoons, red foxes, shrews, skunks and squirrels.

Johnson Creek – The Johnson Creek Watershed hosts several habitat types (e.g., wetland, lowland conifer forest, mixed forest, riparian), and a corresponding variety of reptile, amphibian, bird and mammal species. Resident species include Pacific chorus frogs, garter snakes, Douglas squirrels, beaver, winter wrens, great horned and Western screech owls, and several species of bats. The watershed also hosts many neotropical migratory birds such as warblers, flycatchers and swallows. Some "Special Status" species known to occur in the watershed's riparian areas include bald eagle, pileated and downy woodpeckers, olive-sided flycatcher, Swainson's thrush, brown creeper, northern red-legged frog, and Western painted turtle (in the upper watershed). Black-tailed deer and coyotes are likely the only large mammals that can still be found in or near the remaining forested areas. This could be due to their adaptability to developed areas and their requirements for larger territories than small mammals.

Willamette River – The West Hills (especially Forest Park) support 11 species of reptiles, 112 species of birds, and 62 species of mammals. Several large mammals including bear, cougar and elk have been known to migrate through Forest Park. Oaks Bottom Wildlife

4/20/2011 Page 53 of 88

Refuge and Ross Island provide valuable habitat for waterfowl, wading birds (herons, egrets), bald eagles, amphibians and beaver. Although the southeast is mostly developed, Mt. Tabor, Kelly Butte and Rocky Butte provide valuable anchor habitats.

WATERSHED-SPECIFIC—AQUATIC COMMUNITIES

Salmonids, defined as Pacific salmon and steelhead of the salmon family *Salmonidae*, have long been the primary indicator species representing the health of all biological communities in Portland (NOAA NMFS 2009). Salmonids are used as indicators for a variety of reasons including their ESA listing status (discussed below), the wealth of information about their life cycle, their large habitat ranges (from oceans to headwaters) and because their survival depends on healthy watershed conditions (COP BES 2004).

In 2008 and 2009, Oregon Department of Fish and Wildlife (ODFW) studied Portland streams that flow into the Willamette River in order to expand on existing knowledge regarding fish populations in Portland streams by identifying and evaluating the relative abundance, distribution and use of stream segments by fish species. The data collected should enhance coordination between jurisdictions involved in the protection of ESA listed and Oregon sensitive species and provide insight for restoring stream condition throughout the area.

The following describes the fish found in Portland's portion of the following streams:

Lower Columbia Slough – Almost 5,000 aquatic animals were collected, comprising 26 aquatic species and 12 families, nine of which were fish. Non-native aquatic fish made up almost 78% of the 23 species collected. These included fish indicative of warm water, including bluegill, small mouth bass, carp, bullhead, perch and crappie. Native minnows and sculpin were also collected, as were juvenile Chinook salmon and Coho salmon.²⁰

Fanno Creek – Four families of fish were captured during the course of the ODFW investigation: sculpin, minnows, salmonids, and lamprey. Sculpins were the most common species, representing 93% of the fish captured. Minnows represented 4% of the fish captured. Cutthroat trout made up 2% of the catch; no other salmonids were found in Fanno Creek. Western brook lamprey and Pacific lamprey made up 1% of fish captured. All but one fish (western mosquitofish) identified in Fanno Creek drainage were native species. ²¹

Tryon Creek – Currently fish passage in Tryon Creek is hindered or blocked by a 400-foot long culvert with a 4.6% grade that runs under Hwy 43. A two-phase project to improve this condition is currently underway through a cooperative effort between the cities of Portland and Lake Oswego, ODFW, USFWS, Tryon Creek Watershed Council, and several other nonprofit and government agencies. In 2008, the US Fish and Wildlife Service (USFWS) conducted a baseline survey of salmonids in Tryon Creek as part of an ongoing study will

_

²⁰ ODFW. Seasonal Comparison and Distribution of Fish Species in the Lower Columbia Slough: Completion Report 2009.

ODFW. – Abundance and Distribution of Fish Species in City of Portland Streams: Completion Report 2009. http://www.portlandonline.com/bes/fish/index.cfm?c=51048&a=280352

monitor the effectiveness of the project's improvements for lamprey, salmon, steelhead and native trout. During a fall survey, USFWS captured 571 trout species, 2 coho, and 3 Chinook salmon above the culvert. Below the culvert, 45 cutthroat, 2 hatchery steelhead, 15 trout hybrids, 36 Coho (1 hatchery) and 24 Chinook were captured. Based on this survey, the USFWS estimates that Tryon Creek supports a trout population of about 1055 above the Hwy 43 culvert. In addition, fish tagging and monitoring showed that 19% of cutthroat trout, 20% of hybrid trout, and 1 of the 2 steelhead identified passed through the culvert.²²

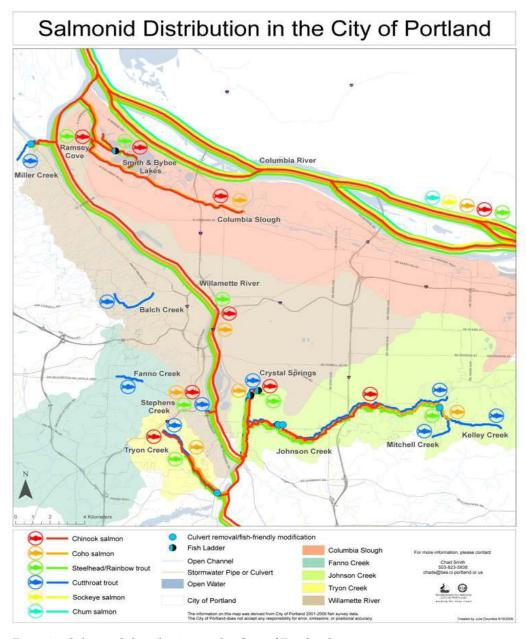


Figure 7: Salmonid distribution in the City of Portland

4/20/2011 Page 55 of 88

_

²² USFWS. Tryon Creek Restoration Monitoring Project: FY2008 Progress Report. February2009.

Johnson Creek – Eleven families of fish were captured during the course of the investigation. Native species represented 99.7% of the identified species found in Johnson Creek and its tributary. Sculpins comprised 51% of the capture rate, minnows, 43%, and salmonids 3%. Suckers and lamprey comprised <1%, while non-native fish comprised less than 0.01%. Chinook salmon were identified in Crystal Springs and Johnson Creek. Coho salmon were identified year-round in Johnson and Kelley creeks, and in Crystal Springs during spring and winter; they were not identified in Mitchell Creek. Cutthroat were most prevalent in Kelley and Mitchell creeks. Lower percentages were found in Johnson Creek during the spring, fall, and winter; a noticeably higher percentage was found during the summer. Only a small proportion of Cutthroat was identified in Crystal Springs Creek during summer. Steelhead were most prevalent in Johnson Creek; they were also found in Crystal Springs Creek in spring, fall and winter, as well as in Kelley Creek, but only during the spring.²³

Willamette River and its tributaries-

Miller Creek: ODFW identified ten families of fish during the course of their investigation. Sculpin represented an estimated 75% of fish captured; threespine stickleback made up 16%; salmon and trout accounted for 5%; and 3% were minnows. Non-native fish represented less than 1%.

Stephens Creek: Eight families of fish were found in the only reach sampled during the course of the investigation. Minnows were the most abundant at an estimated 25%; salmon and trout made up about 3 percent; sculpins comprised about 2%. Non-native fish made up most of the remaining fish identified. No non-native species identified during summer.²⁴

Other studies verify that Chinook and Coho salmon use the Willamette River as a migratory corridor. Juvenile steelhead rest and rear in the Lower Willamette. The Willamette also provides important habitat for lamprey, with adults observed at Willamette Falls in the spring and fall (Tinus, et. al. 2003).

Chinook salmon were listed as threatened species under the ESA in March 1999 and Coho salmon in June 2005. In August 2005, the National Marine Fisheries Service (NMFS) announced designations of critical habitat areas in Portland for ESA listed salmon and steelhead. Critical habitat designations are important for species recovery. They are the areas that are considered essential for the existence of the species. If the critical habitat areas are not protected, then the species has no chance of survival. The critical habitat areas in Portland include Johnson Creek (including Kelley Creek and Crystal Springs), Tryon Creek, the north part of the Columbia Slough (including Smith and Bybee Lakes), and the mainstem Willamette River (NOAA NMFS 2009).

Although fish have their own survival challenges in the Portland area, some pose threats to human health as well. High concentrations of chemicals such as polychlorinated biphenyls (PCBs),

-

²³ ODFW. – Abundance and Distribution of Fish Species in City of Portland Streams: Completion Report 2009.

²⁴ Ibid.

dichloro-diphenyl-trichloroethane (DDT) and chlordane are found in some fish tissue. This lead to fish consumption advisories for fish caught in the Columbia Slough and Portland Harbor. The Oregon Fish Consumption Guidelines recommend that people reduce their exposure to toxins found in fish from these water bodies by removing the skin and all fat, eggs, and internal organs before cooking. In the Portland Harbor area, consumption should be restricted to no more than eight ounces of fish per month, with additional restrictions for women of childbearing age, children and people with weak immune systems²⁵ (OR DHS 2009).

INVASIVE ANIMAL SPECIES

One of the many threats to biological communities is the presence of non-native animal species (defined as introduced species that have spread and cause harm to native species and/or habitats). These invasive species out-compete with native species for limited food, space and water (COP BES 2007). The TEES Summary and Update: June 2010 identifies a list of 55 species of non-native animals that currently do or are expected to pose a risk to native species. Table 8 lists non-native species that are identified as management priorities based on the level of biological concern, documented or potential threat, and the ability to control their spread.

TABLE 8. NON-NATIVE TERRESTRIAL AND AQUATIC WILDLIFE SPECIES IDENTIFIED AS MANAGEMENT PRIORITIES (JUNE 2010) ²⁶				
Present in Portland	Present, but not yet established	Likely to invade Portland in next 5-10 years		
Bullfrog	European gypsy moth	Zebra mussel		
Red-eared slider (turtle)	Mute swan	Western quagga mussels		
Common snapping turtle	Soft-shelled turtle	Oak splendour beetle		
Domestic duck and goose species	Box turtle	Oak ambrosia beetle		
Feral cats and dogs	Eurasian collared dove	Woodwasps		
Nutria		Emerald ash borer		
Monk parakeet		Apple snails		
		Chinese mystery snails		
		Rusty crayfish		
		Virile crayfish		
		Ringed crayfish		
		New Zealand mudsnails		
		Spiny waterflea		
		Fishhook waterflea		

The Oregon Invasive Species Council was formed in 2002 to conduct a coordinated and comprehensive effort to keep invasive species out of Oregon and to eliminate, reduce, or mitigate the impacts of invasive species already established in Oregon. Members include representatives of the Oregon Department of Agriculture, Oregon Department of Fish and Wildlife, Portland State

4/20/2011 Page 57 of 88

²⁵ It should be noted that these advisories are based on the national fish consumption rate of 17.5 g/day. In October 2008, the Oregon Environmental Quality Commission gave DEQ approval to revise Oregon's toxic criteria for human health on a fish consumption rate of 175 g/day. ²⁶ TEES Summary and Update. June 2010.

University and the Sea Grant Program at Oregon State University They provided recommendations to the City of Portland regarding the control of invasive animals, including the following:

- Develop performance measures to track progress in preventing the introduction, control of spread or eradication of these species.
- Conduct an awareness and engagement campaign targeted at specific audiences regarding prevent and control the spread of invasives.
- Expand the partnership created by the Audubon Society of Portland and the Feral Cat Coalition to enhance awareness about abandonment and feral pet issues
- Consider local regulations to discourage the spread of animal invasives and promote incentives for people to act to reduce their spread.

Some native species can also become a nuisance, especially when humans modify their habitat, causing an increase their numbers. The TEESAG identified terrestrial wildlife "species of management concern" because they have become problematic for one reason or another. Examples include cougar, because of concern over human-wildlife interactions, and Canada geese, which sometimes congregate in high numbers, causing water quality, health and property management issues.

URBAN HAZARDS TO BIOLOGICAL COMMUNITIES

All but the most adaptive wildlife species face a number of challenges in the city. In addition to the risk of habitat loss or fragmentation due to development, (see Chapter 8 – Habitat), chemicals and nutrients (fertilizers) in landscaping, street runoff and waterways can affect animals' health. Salmonids and other fish species are sensitive to sediments and chemical changes to water, especially in spawning and rearing areas. Insecticides can harm beneficial insects, such as bees and butterflies, essential for pollinating plants. Dogs can harass wildlife. Cats prey on birds and other small animals.²⁸ Roads pose both a barrier and a danger to terrestrial species. Culverts under roads can block passage for migrating fish, while car and deer crashes threaten the safety of drivers as well. And people, who fear or perceive threats from wildlife like coyotes, may harm them.

Some of these hazards can be avoided or offset by educating community members about landscaping with native plants, avoiding and making careful use of landscape chemicals, and thoughtfully managing pets. In addition, state highway departments and other transportation authorities are exploring new road designs that can reduce the risk of collisions with wildlife.

Awareness is growing about the particular dangers that birds face in urban environments. Because birds are unable to perceive glass, they experience risks due to nighttime lighting, reflective surfaces, and transparent glass structures. To reduce these risks, some cities are instituting nighttime lights-out programs for office buildings.

²⁷ Ibid.

²⁸ The Audubon Society of Portland estimates that 40% of the wildlife taken into the Portland's Wildlife Care Center is injured by cats, the top cause of injury.

BIOLOGICAL COMMUNITIES - SUMMARY AND A LOOK AHEAD

Many native species continue to face challenges in the urban environment. The number of species in peril, or species of concern, continues to grow while their habitats continue to shrink. In addition, a greater number of invasive animals have taken advantage of these disturbed areas and are gaining strongholds. Despite this, there have been significant positive signs over the last few years.

A focused effort on the needs of biological communities – especially terrestrial species and their habitats – has called attention to the opportunity of protecting and expanding anchor habitats and reestablishing wildlife corridors. The TEESAG also suggests monitoring specific focal species and their habitats as a way to assess ecological integrity for multiple species. By carefully selecting the right combination of species and habitat, the effectiveness of implemented actions could be monitored and adapted, and the health of our watershed could be assessed over time.

While salmonid species continue to struggle, it appears that they are taking advantage of habitat enhancements. For example, after a culvert was replaced and fish passage was enhanced in Miller Creek, salmon were documented far upstream. Salmon have been documented in all accessible habitats in the Columbia Slough. And Chinook have been found in the middle sections of Johnson Creek, where they had not been seen for decades (PWMP Annual Report 2007 – 2008).

Recent investments in "green infrastructure" – including ecoroofs, tree planting, green streets, and streamside restoration - will improve conditions for biological communities as well. For example, the Grey to Green initiative could significantly increase the extent and health of Portland's urban forest. Not only will this improve hydrology and water quality, but can also provide habitat for a variety of native species found in urban areas, like Anna's hummingbirds, Coopers' hawks and Pacific chorus frogs. Ecoroofs can simulate grassland conditions and provide protected places for birds like killdeer to forage and nest. And green streets and ecoroofs can also provide food for native pollinators like the western bumblebee.

Issues about bird safety in urban environments is especially relevant in Portland, where key nesting and feeding areas for Peregrine falcons, Bald eagles, Osprey and hawks are located in or near downtown. Cities like Chicago and Toronto can serve as examples for how to create bird-safe cities by adopting bird-friendly development guidelines.²⁹

4/20/2011 Page 59 of 88

²⁹ The website "Birds and Buildings" provide resources including studies about urban hazards to birds and example design guidelines.

CHAPTER 8: PHYSICAL HABITAT

GOAL: "Protect, enhance, and restore aquatic and terrestrial habitat conditions and support key ecological functions and improved productivity, diversity, capacity, and distribution of native fish and wildlife populations and biological communities."

HISTORIC CONDITIONS

Prior to Portland's development, the region was covered by extensive deciduous and coniferous forests on the hillsides; oak savannah and meadow habitats in the eastern portion of the city; forested buttes (lava domes) in the outer east; and floodplain wetlands and riparian areas in low-lying areas along the rivers and streams. With development, large areas were deforested. Some of these areas, such as Forest Park and Marquam Hill, were replanted. However, virtually all of the high-quality meadow and oak savannah areas have been converted to urban uses.

The Willamette and Columbia Rivers included extensive and interconnected systems of river channels, open slack waters, various wetland types (including forested, emergent, and scrub-shrub wetlands), riparian forest, seasonally inundated wet prairie and upland forests. Connectivity of habitat was high both along the river and from the vegetated riverbanks to the upland forests (COP 2005a).

The 2005 Framework for Integrated Management of Watershed Health describes alternations to Willamette River habitats:

"Gradually, habitats along the Willamette River have been destroyed, degraded or disconnected through construction of dams throughout the Willamette and Columbia rivers and from fill and development along the Willamette River shoreline and floodplain areas. Large expanses of black cottonwood/Pacific willow forest and spirea/willow wetland have been filled and developed, leaving small strips of riparian forest, wetland and associated upland forests. These remnants are few or entirely lacking for large reaches through the downtown and industrial segments of the river. Most of the historical off-channel habitats (such as side channels, oxbow lakes and marshes) have long since been cut off from the channel and filled. Connectivity and maintenance of these habitats have been reduced or eliminated as a result of marked alteration of the seasonal hydrograph³⁰, particularly dramatic reduction of peak flows during wet weather months. Connection of many tributary habitats to the mainstem is eliminated or reduced by culverts (COP 2005a)."

_

 $^{^{30}}$ A hydrograph is the annual and seasonal trend in flow in a stream or river.

IMPORTANCE OF HABITAT

Healthy physical habitats are essential for the existence of biological communities as well as the structure and function of river ecosystems. Riparian areas (vegetated areas next to streams) and wetlands are habitat zones where nutrients are cycled and stormwater runoff is filtered, protecting water quality in streams (COP 2005a). When physical habitats are restored, other watershed goals can often be met. For example, if channel structure is improved, it can improve hydrology and biological communities. Habitat restoration is essential for reversing the dominance of invasive species and allowing native biological communities to regain a foothold (COP 2005a).

HABITAT AREAS

Because of its location at the confluence of the Willamette and Columbia rivers, Portland is an important regional ecological habitat "hub" for a myriad of species. Based on analysis captured in the City's draft Natural Resource Inventory (NRI), Portland contains approximately 242 river and stream miles, about 2,450 wetland acres, and roughly 19,515 acres of forest and woodland areas one acre or larger, About a third of the land area is identified as having natural resource values, including valuable riparian and/or wildlife habitat. Most of these habitats are degraded at least somewhat by the effects of urbanization. About 16,000 acres of land within the city are ranked as having high relative natural resource value, about 4,000 acres are ranked as medium and over 5,000 acres are ranked as low-quality natural resources.

Over 300 species of native fish and wildlife species live in or migrate through the Portland basin, most of them using both riparian (93% of species) and upland habitats (89%) (Metro 2006) (COP 2010). For this reason, protection and restoration activities undertaken by the City are focused on three major habitat areas: in-stream habitat, riparian areas and upland areas. (Wetland areas are found in both riparian and upland areas.) The type, distribution and quantity of these habitats in Portland are highly variable due to a diversity of environmental factors (topography, soils, geomorphology, climate, vegetation, etc.) and human-related factors (land use activities, habitat disturbance, etc.) (COP 2005a).

Three additional habitat areas are described in this section. These are urban areas, special status habitats and critical habitat areas. Certain urban areas and features provide important habitat for species such as bats and peregrine falcons and also connect to higher quality habitat areas. Special-status habitats are those identified by the Terrestrial Ecology Enhancement Strategy (TEES) to have particular importance in Portland and are severely declining. Critical habitat areas are those areas identified by National Marine Fisheries Service (NMFS) to be essential for the conservation of salmon.

IN-STREAM HABITAT AREAS

In-stream habitats can be broadly defined as running-water or slack-water systems. Complex instream habitat provides food, large wood, riparian cover and habitat for native fish and wildlife lifecycle needs. Open water areas convey water, store water, and interact with groundwater. This area is essential for the survival of most fish and wildlife species (COP 2007).

4/20/2011 Page 61 of 88

In general, much of the city's in-stream habitat is severely degraded and rated as marginal to poor quality, although higher quality in-stream habitat areas are found in natural areas, some parks, restored areas, and other areas where development has not yet occurred (COP BES 2004). A few high-quality exceptions include Balch Creek and Miller Creek.

Specific in-stream habitat types in Portland include: open water (lakes, rivers, and streams), exposed mudflats, beach, riverine island, river delta, water column habitat, benthos habitat and off-channel open water. Ross Island, which was donated to the City of Portland in 2007, also contains important in-stream habitat.

RIPARIAN AREAS

Riparian areas are the environments adjacent to streams, rivers and wetlands that constitute a zone of direct interaction between terrestrial and aquatic ecosystems. An intact riparian area serves a multitude of functions vital to aquatic ecosystem health including reducing flood peak, regulating stream flow, providing food for aquatic species, stabilizing banks and replenishing groundwater (COP 2001). Vegetation in riparian areas provides streams with structure, shade, microclimate, nutrients and habitat for fish and wildlife (COP 2007). It helps improve water quality by moderating in-stream temperature, stabilizing banks, and controlling nutrients, pollution and sediments (Johnson & O'Neil 2001). The linear nature of riparian areas lends themselves to be used as corridors for wildlife, such as beavers, river otters, and amphibians, to move between important anchor habitats (COP 2007).

Many riparian areas have been heavily impacted by streamside development, fragmentation and the invasion by non-native species. Many floodplains have been filled, degraded by development or cut off from their connection to streams. And urban streams, like Johnson Creek, have been straightened and are no longer able to meander (change course) through their floodplain. In many places, riparian areas are constricted by riverfront development, levees, seawalls, riprap, sheet pile, and other human-made structures. These changes have reduced habitat for fish and wildlife, eliminated floodwater and sediment storage capacity, and increased risks of downstream flooding (COP BES 2004).

WETLAND AREAS

Wetlands are areas that are inundated or saturated by surface or groundwater at a frequency and duration sufficient to support a prevalence of vegetation typically adapted for life in saturated soil conditions. Wetlands generally include swamps, marshes, bogs, and similar areas (USACE 1987). Floodplains often include wetlands. Wetlands provide many functions that support watershed health including intercepting and storing water, filtering sediments and nutrients, moderating stream flows and providing food, water and shelter for many wildlife species including birds and amphibians (COP BPS 2007).

Not only have many local wetlands been filled, but some have been replaced with perennial ponds (mitigation wetlands), which may not provide the same natural resource functions and/or values as those they are replacing. For example, non-native bullfrogs, which often eliminate native amphibian populations if found in the same wetlands, require perennially inundated ponds to reproduce. As a

result, perennial ponds provide much less value to native amphibians and turtles than seasonal wetlands (COP BES 2004).

Wetland types found in Portland include: forested wetlands, scrub/shrub wetlands, emergent wetlands, exposed mudflats and off-channel open water. The Columbia Slough contains a variety of wetland including the Blue Heron Meadow wetlands and Wapato wetlands.

UPLAND AREAS

Upland habitat refers to all areas that are not riparian, wetland (although wetlands can be found in upland areas) or in-stream habitats. These areas provide temporary resting and feeding habitat for migratory bird species that stop in the region. Wildlife species use uplands for food, shelter and cover from predators. Some species use these areas on a temporary basis while others reside in the area year-round (COP BPS 2007).

While the city has some relatively high-quality habitat, much of it is extremely fragmented and lacks corridors to connect one habitat area to another habitat area (COP BES 2004). This is an important issue because the survival of native terrestrial and aquatic wildlife species depends on having a variety of habitat types in the watershed connected by habitat corridors.

Habitat types found in Portland's upland areas include wetlands, agriculture and mixed environments, grasslands, lowland conifer-hardwood forest, oak woodlands, dry Douglas-fir forest and woodlands, and riparian-wetlands (Johnson & O'Neil 2001). Buttes and rocky habitats are also important upland habitat types used by a variety of species. Although Forest Park is the largest upland habitat area in Portland, many other areas are significant, for example, Woods Memorial Park provides an important stopover for migratory birds. Powell Butte also serves as stopover habitat as well as being a corridor between other habitat patches or areas.

URBAN (BUILT ENVIRONMENT) AREAS

Urban areas are characterized by built structures and paved surfaces, providing minimal, yet important, habitat value – often for more adaptive resident wildlife species. Street trees help restore the natural hydrologic cycle, reduce the volume and negative effect of stormwater runoff, and provide some habitat. Residential neighborhoods often have bird feeders, bird baths, and bird and/or bat houses that support some backyard wildlife during parts of the year. Urban parks, environmentally-sensitive golf courses (several Portland area golf courses are Certified Audubon Cooperative Sanctuaries) also can be used by certain species. The following paragraphs provide additional information about specific urban habitat types:

URBAN FOREST

Trees, shrubs, and grasses provide important habitat for many wildlife species. According to an inventory by Portland Parks & Recreation, tree canopy coverage also varies broadly across the city but generally covers 26% of the Portland boundaries. The city contains more than 236,000 street trees and approximately 1.2 million trees in parks and natural areas. Approximately half of the urban forest canopy is on private property. The age of the trees

4/20/2011 Page 63 of 88

varies depending on with tree species and area of town. More than 90% of street and park trees are in fair to good condition. (COP PP&R 2007)

Broadleaf deciduous trees (specifically maples) dominate the landscape accounting for 85% of street trees and 77% of park trees. Norway maple is the most abundant tree type in north, northeast and southeast neighborhoods. Big-leaf maple is most abundant in the Northwest. Arborvitae is most abundant in southwest Portland (COP PP&R 2007).

Tree size is a function of height, diameter, canopy spread and leaf area. 33% of the street trees are considered to be small compared to 25% of the trees found in parks. The majority of trees found in parks (64%) are considered to be large compared to 37% of the street trees (COP PP&R 2007).

Forested upland areas also provide important functions for hydrology, water quality and air quality. Mature tree canopy intercepts up to 30 percent of the rain that falls on it and provides onsite infiltration. This helps decrease the amount of rainwater that enters the stormwater sewer system, intercept pollutants, and provide some level of groundwater recharge. Upland forests also cool stormwater runoff, provide shade that reduces the urban heat island effect, reduce noise and sequester carbon. (For more information, see Portland Plan Urban Forestry Background Report.)

LANDSCAPED AREAS

This urban habitat type includes open space that is maintained for specific purposes, including golf courses, agricultural lands, athletic fields, cemeteries, and maintained parks. Typically, most of the understory vegetative cover is non-native grass species. However, edges and roughs in golf courses, some ornamental plants and landscapes with native plants can provide islands of wildlife habitat. Wildlife species may also use the edges of landscaped areas as corridors to move between other habitat types.

URBAN FEATURES

Bridges, chimneys, utility poles/towers and channel markers are also used by a variety of wildlife species. Peregrine Falcons and bats use bridges crossing the Willamette River. Raptors, including osprey and bald eagles, use channel markers and utility poles in the Willamette and Columbia Rivers. And Vaux's Swifts nest in the chimneys at Chapman School.

Additional urban features include ecoroofs, street-side planters, rain gardens, backyard habitat, and nesting boxes. Because natural habitat has been fragmented, these islands within the urban environment have become critical patches where wildlife can nest, roost, feed or rest.

Ecoroofs provide unique urban habitat for a variety of species. They can help mitigate habitat loss due to development by providing habitat for birds and beneficial insects. This can be especially important in dense urban areas where very little habitat exists. Ecoroofs can also provide corridors

to connect isolated parks and provide wildlife with a safe haven from humans and domestic animals.

Research on the habitat benefits of ecoroofs shows that the greatest habitat benefits are found on ecoroofs with both sunny and shady areas, roofs with varying soil depth and associated vegetation, and materials, such as small rocks or logs. Killdeer and Canada goose have been observed nested on Portland ecoroofs. In a Portland study, researchers captured 562 insects, including valuable pollinators.

SPECIAL STATUS HABITAT TYPES

Special status habitats are particular types of habitat that were identified by the TEESAG as being especially important, due to their rarity or because they are declining rapidly, locally and regionally. Maintaining diversity in habitat types is critical to ensuring ecosystem vitality. Metro's Title 13 has established targets to preserve 95% of the areas identified in their 2004 inventory. These habitats provide important areas for a variety of species including migrating and breeding waterfowl, shorebirds, water birds, songbirds, mammals, amphibians and/or reptiles. The following lists special status habitats from the 2007 TEES Summary and draft NRI:

- Herbaceous wetlands: Almost all of the wetlands that remain in Portland have been
 degraded to some degree by altered hydrology, pollution and invasive plants and
 animals. In the Willamette Valley, between 40 and 70% of documented wetlands have
 been lost with continuing losses of more than 500 acres per year.
- **Upland prairie, grasslands, and oak savannas:** In the Willamette Valley, over 99% of the historic grasslands have been lost or converted. Remaining patches are fragmented and isolated, leaving them extremely vulnerable.
- Interior forest; late-successional conifer forests: In the West Cascades, 23% of the late-successional Douglas-fir mixed conifer forests remain (of which less than 10% of low- and mid- elevation late-successional forests remain).
- Oak woodland: In the Willamette Valley, an estimated 400,000 acres historically consisted of oak woodlands. Very few isolated pockets remain, (less than 1% of historic levels) most of which are in private ownership requiring incentive-based approaches to conservation.
- Bottomland hardwood forest, riparian habitats: In the Willamette Valley, riparian
 forests have declined significantly with over 70% lost. Many streams only have a thin
 strip of riparian vegetation or none at all.

The City has begun giving special consideration to enhancing these habitat types. In addition, backyard habitat education calls attention to the variety of habitat types found in Portland. These efforts will enhance Portland's habitat diversity and resiliency in the face of climate change and other ecological challenges.

4/20/2011 Page 65 of 88

CRITICAL HABITAT FOR SALMON

Portland's watersheds contain several "critical habitat areas" – those areas that are essential for the conservation of a target species. Critical habitat areas are legally defined as:

- "(1) specific areas within the geographical area occupied by the species at the time of listing, if they contain physical or biological features essential to conservation, and those features may require special management considerations or protection; and
- (2) specific areas outside the geographical area occupied by the species if the agency determines that the area itself is essential for conservation" (NOAA NMFS 2009).

These areas may require special management practices. With a critical habitat designation, federal agencies must ensure that any activity that they fund, carry out or authorize is not likely to destroy or adversely modify a protected species critical habitat.

In Portland, critical habitat areas for ESA listed salmon and steelhead include Johnson Creek (and its tributaries Kelley Creek and Crystal Springs), Tryon Creek, the north part of the Columbia Slough (and Smith and Bybee Lakes) and the mainstem of the Willamette River.

NATURAL AREA OWNERSHIP

The ability to preserve key habitats that support biological communities and improve water quality is influenced by ownership, funding for maintenance and land management protocols. Portland has one of the largest urban forest reserves in the country – Forest Park covering 5,100 acres – and an additional 4,900 acres of City of Portland parks (COP P&R 2009).

There is also considerable amount of privately-owned land with significant natural resources. Activity on some of this land is regulated by environmental overlay zones (see Chapter 2 for more information). These overlay zones provide some level of protection for important natural resources, however, they are not intended to protect all areas with habitat value. In addition, the draft NRI identified 10 percent (more than 20 miles) of Portland waterways and more than 100 acres of wetland that are outside environmental or other resource overlay zones. Overall, the NRI identified about one-third of the total natural resources outside of the major river channels as having no regulatory protections (most of which are lower-quality resources).

Even where overlay zones apply, they provide limited protections. For example, within 100 foot stream buffer (i.e. riparian habitat) along the Columbia Slough, 79% is in an environmental overlay zone: 39% is covered by an environmental protection zone, 40% is environmental conservation zone, which allows some impacts to resources.

INVASIVE PLANT SPECIES

Invasive plants are those species that spread at such a rate that they cause harm to human health, the environment, and/or the economy. They pose a significant threat to wildlife habitat because they reduce biodiversity, alter habitat quality, reduce tree cover, change soil characteristics, increase risk of fire and degrade water quality. They often thrive in urban areas where habitats are fragmented

and their presence makes it difficult for native species to survive and flourish. According to the City of Portland's "Invasive Plants Strategy Report," invasive plants cover about 4,200 – 12,900 acres within Portland (COP BES 2008).

The City of Portland maintains several plant lists for native, nuisance or prohibited plants and for plants required for eradication. Examples of some common invasive plant species include:

- <u>Invasive terrestrial plant species</u>: Himalayan blackberry, English ivy, clematis, knotweeds, reed canary grass, tree of heaven, garlic mustard and false brome.
- Invasive aquatic plant species: Parrot feather, purple loosestrife, and yellow-flag iris.

In 2005, the City adopted a resolution to integrate invasive plant management into existing programs. The strategy is developing a citywide inventory of key invasive plants, implementing the City's invasives control strategy and executing an early detection/rapid response approach for specific species. According to the strategy, Portland wildlife habitat can be strengthened by focusing on the eradication of non-native invasive plants and the establishment of native plant communities (COP BES 2008). In ten years, full implementation of the strategy is expected to the improve 4000 acres or 40% of City-owned land.

CLIMATE CHANGE AND HABITAT

In 2009, the City of Portland adopted the Climate Action Plan, which sets out targets, policies and strategies aimed at reducing carbon emissions by 80 percent by the year 2050. While much of the plan focuses on energy and resource use, it also acknowledges the role of the urban forest and natural system in addressing climate change – by sequestering carbon, cooling and shading buildings in the summer, and lessening heat loss in the winter. The plan calls for increasing tree canopy coverage from over one-quarter of the city to one-third. It also calls for reducing stream temperatures as an indicator of overall watershed health.

This year the Climate Change Initiative at University of Oregon brought together local scientific experts to examine how climate change is likely to impact local habitats and species. Their analysis concluded that the local Willamette River watershed can expect an increase of invasive species, loss of existing habitat and species diversity, change in migration patterns and habitat range, and loss of culturally-important species and landscapes. Their analysis included the following recommendations related to Portland area habitats:

- Protect existing high-quality habitats and floodplains
- Increase the complexity of streams
- Reconsider species management, including threatened and invasive species, understanding that species' territories with shift
- Identify low impact development principles and policies

4/20/2011 Page 67 of 88

PHYSICAL HABITATS & VEGETATION TYPES BY WATERSHED

Portland's five watersheds each have distinct vegetation characteristics. Table 9 below uses NRI data to gives a sense of the nature and extent of habitats found within each watershed. The data is also represented in pie charts for each watershed.

Watershed	Size (w/in	Wetlands	Forest/	Woodland	Shrubland	Herbaceous
	the city)		Trees			
Columbia	27,216	2,050 (7.5%)	980	950	670	4,740
Slough			(4%)	(3%)	(2%)	(17%)
Fanno	5,135	7	1,350 (26%)	500	140	330
Creek		(0.1%)		(10%)	(3%)	(6%)
Tryon Creek	3,290	0	1,210 (37%)	260	60	250
		(0%)		(8%)	(2%)	(8%)
Johnson	13,660	70	1,850 (14%)	870	280	2,210
Creek		(0.5%)		(6%)	(2%)	(16%)
Willamette	39,159	300	8,410 (21%)	1,220	570	1,220
River		(0.8%)		(3%)	(1%)	(3%)

Columbia Slough – Within Portland, the Columbia Slough contains the majority of the city's remaining wetland acreage (2,050 acres) and a large portion of the active floodplains (1,800 acres of vegetated floodplains and 700 acres of non-vegetated floodplains). Most of the larger vegetated areas in the slough are classified as herbaceous vegetation. The watershed contains more than 15 special habitat areas³¹ including Smith and Bybee Wetlands, Big Four Corners, Rocky Butte and the Grotto, and the Wilkes Creek headwaters. These areas make up more than 3,000 acres or about 11% of the watershed area (COP BOP 2007).

Fanno Creek – The dominant habitat feature of Portland's portion of the Fanno Creek watershed is forest/tree canopy, comprising 26% of area. The watershed contains about 30 acres of special habitat areas, primarily in Woods Memorial Park, providing important connectivity between larger habitat areas including Forest Park (COP BOP 2007).

Tryon Creek – Within the City of Portland, the Tryon Creek watershed has the highest proportion of tree cover,

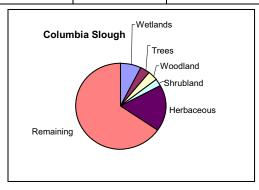


Figure 8: Columbia Slough watershed vegetation feature distribution

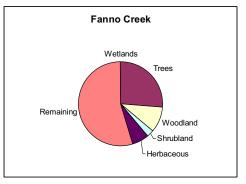


Figure 9: Fanno Creek watershed vegetation feature

³¹ Special habitat areas are areas that have been documented to provide especially important fish and wildlife habitat values and function.

about 45% of the area. Tryon Creek State Park is the largest of the special habitat areas in this watershed. Along with several smaller areas, special habitat areas comprise 480 acres or about 15% of the watershed (COP BOP 2007).

Johnson Creek – In Portland's portion of the Johnson Creek watershed about 16% of the area is classified as herbaceous vegetation (i.e. without trees or woody vegetation). Trees cover about 14% of the watershed. The watershed contains a significant portion of active floodplain in the city; two-thirds of it is vegetated (460 acres) and one-third is developed (260 acres). The 13 special habitat areas total approximately 1,045 acres (about 8% of the watershed area), including Powell Butte, Tideman Johnson Park, the Springwater Wetlands Complex, the Kelley Creek Refuge, and Johnson Creek

itself (COP BOP 2007).

Willamette River – The Willamette watershed is Portland's largest watershed. Portland's portion of the watershed includes substantial floodplains, nearly two-thirds of these floodplain areas are developed (680 acres) with the remaining 480 acres classified as vegetated. Trees cover about 21% of the watershed, mostly within Forest Park. About 9,600 acres of special habitat areas are located in 23 locations including the Willamette River mainstem, Oaks Bottom Wildlife Refuge, Riverview Cemetery, Forest Park, the oak woodlands on both sides of the river, the Ross Island complex, and areas of bottomland hardwood forest and mudflats along the river (COP BOP 2007).

PHYSICAL HABITAT – SUMMARY AND A LOOK AHEAD

Portland's physical habitats are diverse and critical to supporting a variety of wildlife; however, they face continued risk due to invasive species, degradation and loss, fragmentation, human disturbance and pollution (COP BES 2007). Most in-stream habitat is severely degraded and is rated as marginal to poor. Riparian areas continue to be heavily impacted by streamside development and loss of vegetation. Upland habitats in the region are also extremely

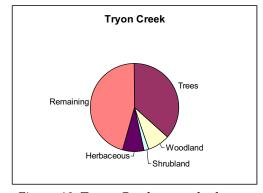


Figure 10: Tryon Creek watershed vegetation feature distribution

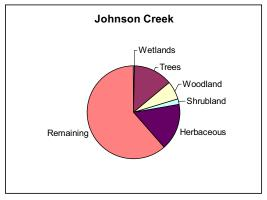


Figure 11: Johnson Creek watershed vegetation feature distribution

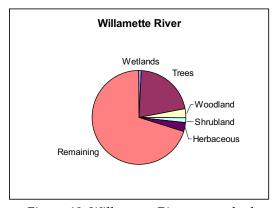


Figure 12: Willamette River watershed vegetation feature distribution

fragmented and lack wildlife corridors connecting them to other uplands, riparian areas, or wetlands. Invasive plants continue to threaten watershed function and habitat. And climate change is expected to significantly alter habitats in the future.

4/20/2011 Page 69 of 88

However, a significant increase in the base knowledge of habitat conditions now guides decision making. Restoration projects have enhanced stream banks and upland habitat. And consideration of habitat diversity is being used for restoration projects. New information calls attention to the special habitat areas that have been nearly eliminated from Portland. For example, grasslands and oak woodlands have now been identified as focal habitat types for restoration.

Previously, City efforts to protect and enhance habitat focused on aquatic and riparian areas. The draft NRI provides more accurate and complete information about the location of significant natural resources. The TEESAG helped identify areas that might be restored to provide connectivity between habitats. Because of this effort, essential terrestrial information can be considered and valuable terrestrial components can be added to projects.

Portland is situated in a unique location on the Pacific Flyway of migratory birds. With bird populations declining regionally and globally, the City has an opportunity to address bird-related issues including protection and enhancement of natural habitat as well as reducing the risks associated with the built environment (i.e. building design, lighting, communication towers, etc.).

Efforts by the City of Portland and community organizations like Friends of Trees have expanded the urban forest. These efforts will become even more critical to reduce the effects of climate change.

CHAPTER 9: STEWARDSHIP, EDUCATION, AND PUBLIC INVOLVEMENT

Achieving watershed health goals requires the shared efforts of community groups, individual Portlanders, public agencies and nonprofits. Portland's rate of volunteerism is second in the nation³². This ethic yields real benefits for watershed health. Volunteers for the Bureau of Parks and Recreation log 450,000 hours annually, equivalent to more than 215 full-time employees. Watershed councils and stewardship organizations also contribute to efforts to improve watershed health by engaging a broad range of stakeholders in public education campaigns and on-the-ground restoration projects.

The Portland Watershed Management Plan (PWMP) identifies the following actions to help reach related to stewardship and education:

- Provide pollution prevention education to City staff, the business community, organizations, and general public.
- Provide technical assistance and incentives to City staff, the business community, organizations, and general public on pollution prevention.
- Promote watershed awareness with City staff, schools, the business community, organizations, and general public.

The bureaus of Environmental Services, Parks and Recreation, Planning and Sustainability, Water and Transportation promote education, involvement and stewardship to raise awareness of the importance of healthy watersheds and engage community members in improving environmental conditions. Numerous City programs provide technical support, public events, workshops, incentives or grants to:

- Assist City employees in understanding how their projects affect watershed conditions
- Demonstrate to Portland residents and businesses how their individual behavior and actions can improve environmental conditions and promote healthy watersheds



Volunteer applying "Drains to River" curb marker

- Increase stewardship of natural areas
- Provide incentives to plant trees, replace paving with vegetation, and construct ecoroofs
- Increase community interest in pursuing stewardship grants and volunteer opportunities

Green streets and other vegetated stormwater systems are one of the City's most visible reminders about the importance of environmental stewardship and the link between watershed health and the

4/20/2011 Page 71 of 88

_

³² Corporation for National and Community Service, using data collected from Metropolitan Statistical Areas, as designated by the Federal Office of Management and Budget.

health of our rivers and streams. They are working examples of the natural systems that are part of the green infrastructure that Portlanders rely upon. And they are increasingly sought by community members as neighborhood enhancement projects.

Restoration projects also provide an opportunity for community members to make a difference, whether it's school children planting trees, volunteers pulling ivy or a group of coworkers engaging in a long-term project to improve a local wetland.

CITY PROGRAMS

The following list highlights a few City programs aimed at stewardship and education and summarizes their successes for the 2007-2008 fiscal year:

Bureau of Environmental Services

- Clean Rivers Education Program (CREP) Through the CREP program, educators work
 in classrooms to provide hands-on interactive science education on stormwater, support
 assembly programs, and provide curriculum. Educators also facilitate field trips to teach
 students how to assess the health of watersheds and restore natural areas. In addition, they
 provide teacher and volunteer trainings to support these activities.
 - → 26,371 students reached
- **Clean Rivers Rewards Workshops** These workshops teach community members how to manage stormwater on their property.
 - → 3,600 people attended the program's 40 events
- Portland Ecoroof Seminar Series A free training series increases the technical knowledge and skills of stormwater professionals and do-it-yourselfers.
 - → 500 people attended
- Community Watershed Stewardship Program (CWSP) This partnership between BES and Portland State University (PSU) that provides funds to neighbors, schools, and organizations to develop and implement their own projects. In 2008 CWSP was awarded the first U.S. National Jimmy and Rosalynn Carter Partnership Award for Campus Community Collaboration.
 - → 13 stewardship grants awarded totaling \$60,200
 - → 20 mini grants awarded totaling \$7,800
 - → 2,300 participants were involved in project implementation

Portland Parks and Recreation

- Portland Parks Natural Areas Volunteer Program Activities include invasive plant species
 removal, native plan installation, trail building, fencing sensitive aquatic resource, education
 for dog owners and litter pickup.
 - → Over 450,000 volunteer hours annually

Watershed Health

• **Neighborhood Tree Liaison Program** – Educates neighborhood representatives, through a 10-session course, about general tree care, biology, planting, preservation and identification so they can serve as resources to their neighborhood.

Bureau of Planning and Sustainability

- Green Investment Fund (GIF) A competitive grant program that supports innovative
 green building projects in Portland. The primary intent is to support early building and siterelated project activities that examine the potential and identify the means to realize an
 exemplary, comprehensive green building project.
 - \rightarrow \$425.000 was available for 2008

Portland Water Bureau

- **Groundwater Education and Outreach** In 2008, 828 people participated in the following activities aimed at educating the public about groundwater and groundwater issues.
 - ightharpoonup 402 took part in **Aquifer Adventure**, a pirate-themed groundwater festival geared toward families with children, includes fun and educational hands-on activities about groundwater, live music and treasure hunt
 - → 30 people rode in *Cycle the Well Field*, a 16-mile bike ride with groundwater experts through the Columbia South Shore Well Field
 - ightharpoonup 42 people attended *Groundwater 101*, a half-day class focusing on the basics of groundwater, local hydrogeology, groundwater's importance to the region and how to protect it
 - ightarrow 219 learned from the **Slough School Groundwater Curriculum**, developed as part of the Columbia Slough Watershed Council's Slough School, which includes a groundwater model
 - → 135 attended the *Clean Water Festival*, a set of classes about groundwater and groundwater protection using a hands-on groundwater model

Bureau of Transportation

- **Stormwater Bicycle Tours** BES and PBoT partner to lead bicycle rides educating groups of stormwater facilities throughout the city.
 - → 90 attendees participating in four tours

4/20/2011 Page 73 of 88

WATERSHED COUNCILS & COMMUNITY ORGANIZATIONS

Watershed councils play a fundamental role in engaging a wide variety of community stakeholders in working to achieve watershed health goals. These are locally organized, voluntary, non-regulatory groups established to improve watershed conditions. Councils are made up of



community members, local jurisdictions, business people and representatives of nonprofit organizations. A key benefit of councils is their ability to work across jurisdictional boundaries and beyond agency mandates to address issues throughout a watershed. Three active councils work in Portland watersheds to improve water quality, enhance riparian and upland habitats, inform community members and foster stewardship (OWEB 2009):

- Johnson Creek Watershed Council
- Columbia Slough Watershed Council
- Tryon Creek Watershed Council

In addition, nonprofit organizations, "friends" organizations and volunteer groups also provide essential education, stewardship, volunteer and advocacy opportunities around watershed health issues. Table 10 provides a sampling of organizations actively focusing on stewardship and restoration activities within Portland watershed.

TABLE 10. STEWARDSHIP AND RESTORATION ORGANIZATIONS BY WATERSHED³³

All Watersheds

- Friends of Trees
- SOLV

Fanno and Tryon Creeks

- Bridlemile Creek Stewards
- Dickinson Park Stewards
- Fans of Fanno Creek
- Friends of April Hill Park
- Friends of Marshall Park
- Friends of Tryon Creek State Park
- Friends of Vermont Creek
- Friends of Woods Park
- North Ash Creek Neighbors
- Three Rivers Land Conservancy
- Tryon Creek Watershed Council
- Tryon Life Community Farm
- Tualatin Riverkeepers

Columbia Slough

- Columbia Slough Watershed Council
- Friends of Smith and Bybee

Johnson Creek

- Friends of Tideman Johnson Park
- Friends of Errol Wetlands
- Friends of Powell Butte
- Johnson Creek Watershed Council
- Zenger Farm

Willamette River

- No Ivy League
- Forest Park Conservancy
- · Friends of Baltimore Woods
- Friends of Marguam Nature Park
- Friends of Mount Tabor
- Friends of Oaks Bottom
- Friends of Ross Island
- Friends of Terwilliger
- South Portland Riverbank Planning Team
- Stewards of Stephens Creek
- Willamette Riverkeeper

COMMUNITY ATTITUDES

The ability to continue to improve watershed health depends upon an informed, concerned and engaged community. Community attitudes shape policy choices and help prioritize public investments. Over the past several years, community members have shared their thoughts about environmental issues through several public processes including visionPDX, Portland Plan workshops and summits, and Metro's Regional Attitudes toward Population Growth and Land Use Issues report. While these efforts were initiated for different reasons, various themes emerge that can inform and encourage strategies for improving watershed health.

Portland residents are knowledgeable and concerned about urban hydrology. They want more sustainable stormwater projects, such as green streets, ecoroofs and rain gardens, integrated more within the urban fabric. Most people support restoration projects that enhance habitat, improve recreation opportunities and improve watershed health. However, they are concerned with the costs associated with these projects.

4/20/2011 Page 75 of 88

³³ This sampling is subset of the organizations that provide valuable stewardship efforts in Portland watersheds.

Residents also support habitat conservation, land acquisition and habitat restoration projects. In *visionPDX: Voices from the Community*, one resident stated that "We should boast to other cities how we have wild trout and salmon in our urban streams." People want to reduce development in or around natural areas and would like more programs that support conservation before restoration. Another resident quoted in the *River Renaissance 2004 Strategy Report* declares: "We want our rivers and streams to be clean enough to provide habitat for native fish and wildlife, and to be places of natural beauty for all to enjoy."

Portland residents also want more opportunities for volunteerism. A resident quoted in the *River Renaissance 2004 Strategy Report* states: "We want to be involved in reclaiming our rivers and streams, and to know we are making a difference at home, at work, and in the community." The public feels that in order to increase stewardship from all citizens, there could be increased training and incentive opportunities.

In spring 2010, Portland Plan participants ranked watershed health as in the top five priority issues, of over 20 identified. Participants emphasized the importance of having clear information about the impacts of individual actions on the natural environment. They placed a high priority on clean up of the Willamette River and called for ensuring that all Portland residents have access to nature.

STEWARDSHIP, EDUCATION & PUBLIC INVOLVEMENT – SUMMARY AND A LOOK AHEAD

Improving the health of Portland's watersheds is only possible with the work of the numerous organizations and partnerships. Portlanders are taking action: School children learn about clean rivers and plant native trees. Developers, architects and property managers attend ecoroof seminars. Neighbors join together to restore a segment of a creek or to find out how to transform their block with a green street.

Sustainable stormwater projects installed at schools, churches and parking lots lead to a greater understanding of urban hydrology and an acceptance of green infrastructure. Restoration projects serve as catalysts for increased community stewardship in natural areas. The newly formed "Stewards of Stephens Creek" came together through public involvement for the Stephens Creek restoration project and community members are now galvanizing around restoration efforts on Crystal Springs.

Through surveys and outreach events, Portlanders continue to express their support of a healthy environment. They consistently call for increased habitat, improved recreation opportunities and improved watershed health. In order to achieve the goals of the PWMP, stewardship, education and public involvement efforts should continue.

CHAPTER 10: IMPLICATIONS

According to Metro projections, Portland will grow by 105,000 to 136,000 households by the year 2035³⁴. Accommodating that growth will intensify many of the challenges of protecting and improving watershed health. In order to address these challenges, the City will need to adopt new approaches for allocating growth, constructing buildings, designing streets and stormwater systems, and providing open space.

Although Portland has come a long way since the days when sewage and industrial waste were regularly dumped into the Willamette River, ecological processes continue to weaken under the pressures of increasing impervious areas, spreading invasive species, loss of vegetation, hardening of riverbanks and a myriad of other problems. Without thoughtful interventions, threatened fish and wildlife species will continue to decline and Portlanders will experience an increasingly polluted environment.

The previous sections of this report provided a view of current conditions in the Portland area from a watershed health perspective. The days have passed when floodplains, wetlands and riverfronts were indiscriminately filled or when rivers were visibly polluted from industrial waste. These days, it is the combined result of individual actions that pose the greatest threat: each hardened stream bank, pavement project, gallon of pesticide, or vegetation removed that gradually degrades the environment. Individual actions can yield positive benefits as well in each foot of streambank revegetated, culvert removed, or property that is Naturescaped. With the adoption of the Portland Watershed Management Plan (PWMP), a more holistic approach to protect and restore natural conditions is being implemented to improve natural conditions.

DEVELOPMENT-RELATED CHALLENGES

Despite the variety of laws, regulations, plans, strategies and actions aimed at protecting or improving the natural environment, a number of issues continue to be stumbling blocks to further progress. Watershed managers at BES identified a number of development-related challenges they encounter on a regular basis. Their responses are grouped in the following categories:

Environmental Overlay Zones

- Many ecologically important sites are not covered by environmental overlay zones. An analysis of the draft Natural Resource Inventory (NRI) determined that approximately 33% of recently ranked resources are outside of existing overlay zones. Approximately 15% of those not currently protected by environmental overlay zones are classified as high-ranked resources.
- Because the environmental conversation zone allows development, it can lead to further resource degradation. An alternative approach would be to consider these sites to be most appropriate for restoration sites.

4/20/2011 Page 77 of 88

_

³⁴ City of Portland. *Portland Plan Housing Demand and Supply Projections*. Fall 2009. http://www.portlandonline.com/portlandplan/index.cfm?c=51427&a=283476

- Consider applying a restoration provision to the environmental overlay zone requirements that is tied to development of the remaining parts of the site. For example, when Costco proposed additional development on its site, the provisions in the Columbia Slough South Shore Plan District prompted Costco to remove part of a parking lot that was located within the environmental protection zone. By applying this provision citywide, some of the riparian habitat that has degraded could be restored.
- Revisions are needed to expand the consideration for "native plants" to "native plant habitat types." For example, if a Douglas fir is encroaching on oak habitat, it is difficult to obtain a permit to remove the fir, even if the oak is part of the desired and rarer native habitat type.
- The code is written to handle the impacts of development. The processes should be simplified for restoration projects in or adjacent to water bodies.

Other Zoning Code Provisions

- Zoning provisions should limit or prohibit commercial development on industrially-zoned sites in order to safeguard land for industrial uses and reduce the demand to convert open space and environmentally-sensitive land into industrial sites.
- The code provisions for trails, such as the Columbia Corridor Trail, need to be further clarified to ensure that dedicated trail easements are secured through the development process.
- The floodplain is inaccurately mapped, which continues to allow development to occur in areas that are known to flood on a recurrent basis.
- Floodplain provisions should consider the potential expansion of floodplains due to changed weather patterns and sea level due to climate change.³⁵
- National NOAA Fisheries released a biological opinion regarding Federal Emergency Management Agency's (FEMA) administration of the National Flood Insurance Program ("NFIP") in the Puget Sound region, the opinion stated that the program jeopardizes several threatened species and their critical habitat, which could have implications for local floodplain regulations and development (NOAA 2008).

Habitat

- The City of Portland and Metro have robust natural area acquisition programs. However, these programs, even when paired with environmental overlay zones, are not sufficient to protect or enhance all significant natural resources.
- Maintenance of natural areas can be costly and difficult. New management and/or funding approaches are needed to preserve the quality of natural resources.
- Invasives pose a significant threat to habitat quality. For both public and private property owners, the magnitude of the problems posed by invasive species like ivy, blackberry and clematis is overwhelming. At the same time, new invasive species are being introduced to the region, threatening to exacerbate habitat management issues. While the Grey to Green

-

 $^{^{35}}$ The Willamette River is influenced by tidal changes, so changes in sea level could change its floodplain.

- Program provides near-term funding to address this issue, long-term funding is needed to hold the line or make progress toward controlling the spread of invasive species.
- The need for habitat preservation and enhancement sometimes conflicts with the need to provide land for industrial development. Focused efforts are needed to explore how to support watershed health goals and jobs goals, especially in the Columbia Slough and the Portland Harbor.

Urban Forestry

- Tree removal has implications for stormwater management, erosion control and mitigating the impacts of climate change. Other jurisdictions, like Lake Oswego, have much more effective tree protection ordinances.
- The street tree list doesn't allow enough native or large-canopy trees.
- Tree mitigation sites should be identified where the urban canopy can be expanded if it
 is not possible to accommodate sufficient trees on a newly developed site.
- Greater recognition is needed of the threats posed by invasive species and the benefits of their early detection and rapid removal.
- Maintenance costs can deter people from planting and caring for street trees. New methods of funding street tree planting and maintenance could recognize street trees as essential public infrastructure.

Stormwater Management

- Meeting Stormwater Management Manual requirements for infiltration is particularly challenging in areas with high groundwater. New standards should be developed to address stormwater requirements in these areas, especially those adjacent to sensitive natural resources and drinking water wells.
- Incentives and education are needed to encourage private parties to do more than the minimal amount required in the Stormwater Management Manual. These could be especially targeted to areas where stormwater problems exist (e.g. Tabor to the River).
- High density or "zero lot line" development, especially along transportation corridors, does not allocate space for stormwater planters, rain gardens or other landscaped stormwater facilities. Areas where high density is a priority should be delineated and appropriate strategies for these areas, such as ecoroofs, should be developed to address stormwater requirements.
- More thorough training is needed for professionals involved in the design, plan review, construction, inspection and maintenance of stormwater facilities.
- Consider limiting impervious area coverage for residential areas and/or setting an overall impervious area targets for the city.
- In addition to streets, multiple bureaus have interests in what happens within rights of way including Parks (urban forestry), Water, Transportation (parking, sidewalks, bike facilities), and Environmental Services (sanitary and stormwater). New approaches are needed to manage these public needs within limited rights of way widths.

4/20/2011 Page 79 of 88

Development Review and Enforcement

- At times, a development plan is approved that complies with the Stormwater
 Management Manual and then the facilities then are not built. More attention needs to be paid to enforcement to ensure that stormwater management outcomes are achieved.
- Encroachment into environmental overlay zones (e.g. parking, paving, tree cutting, clearing) can occur due to insufficient enforcement. There are concerns that environmental protection overlay zoning may be removed from degraded sites, which could prompt further degradation.
- In some cases, development is allowed to occur next to the stream bank. Stricter riparian area buffers are needed, such as those found in other jurisdictions.
- It would be helpful to document and track when sensitive sites are developed or removed from environmental zone protection to provide an understanding of the net losses over time.
- Land use reviews focus on the site-by-site issues and don't sufficiently account for the cumulative impacts of development on the natural systems.

Policy

- Consider setting a "no-net loss" policy for environmental resources so that all environmental impacts of development are mitigated through corresponding environmental enhancements.
- City projects need to consistently adhere to the green building policy.
- Policy choices need to be informed by current scientific data.

Planning

- City sewers/drainage service plans should be considered when establishing long-range planning for development. Currently, parts of the city do not have sufficient infrastructure and are not planned to have extensions in the future.
- Greater attention is needed on to increase natural area parks in parks-deficient neighborhoods.
- Long-range planning should develop strategies to protect and improve the connectivity of streams and upland habitat.
- Planning processes need to more thoughtfully consider the impacts of upstream and upland activities on downstream properties, floodplains and overall watershed health conditions.

Communication/Education

- Community members need more information about the economic and other values of natural systems – their ecosystem services. These values should be translated into the City's asset management approaches.
- Further education assistance is needed to help individuals recognize how their actions and choices can influence watershed health.

 Property owners need technical assistance to aid them in caring for privately-owned habitat.

CRITICAL QUESTIONS

Currently the Comprehensive Plan lacks sufficient policies to address many contemporary natural resource issues including the ones described above. The information provided in this report highlighted natural resource conditions and management practices that has evolved since the original Comprehensive Plan was developed. As the Portland Plan sets priorities for the city's future, some critical questions should be considered:

Citywide

- How can watershed health be maximized, while accommodating population growth, promoting job and economic growth, and creating compact urban communities?
- How can land use and transportation planning be informed and guided by the characteristics of natural systems, including slopes, streams, groundwater, habitat areas, and floodplains?
- How can natural functions be considered and incorporated into planning for highly urban areas like the central city?
- How could a contemporary understanding of "nature in the city" enhance the urban form and urban design of Portland communities?
- What would it mean to consider natural resources (including tree canopy, aquifers, open spaces, streams and wetlands) as part of the city's infrastructure?
- How can the City maximize infrastructure investments to most effectively meet goals for stormwater management, transportation, environmental health and community livability?
- How can cumulative environmental losses and/or gains be considered in transportation and land use decision making?
- How do we increase awareness of the connections between human quality of life and watershed health?
- How do we mitigate for and adapt to climate change to ensure ecological resiliency and the ongoing health and safety of Portlanders?
- How can the City ensure protections for significant natural resources given limited funding for property acquisition and management, and public attitudes toward land use regulations?

Hydrology and Water Quality

- How should the relationship between increased impervious area and decreased water quality be addressed in areas targeted for growth?
- How can the City develop an integrated strategy to expand the urban forest and improve its health in order to maximize benefits for hydrology, water quality, etc.?
- How can planning and development review processes prevent the cumulative impacts of development?
- How should the City support efforts to clean up brownfield sites and remove legacy pollutants from the water cycle?

4/20/2011 Page 81 of 88

Biological Communities and Habitats

- How should degraded habitats be improved and connections between habitat areas reestablished?
- How should threats from existing, establishing and emerging invasive species be handled?
- How can decisions about urban form protect and enhance habitat and reduce risk from hazards such as landslides and floods?
- What would it take to achieve and sustain a healthy, connected and diverse array of habitat types within Portland?
- How can planning processes accommodate differing environmental management needs? For example, old trees are cut down because of concerns for human safety but often provide important habitat for bird or bat species. Vegetation is cleared for wildfire protection that may provide critical habitat for some species.
- How can we design buildings, bridges, lighting, communication towers, transmission lines, landscaped areas, etc. in a way that provides habitat and/or minimizes risks to birds and other wildlife?
- How should Portland's habitat preservation and enhancement efforts link to those of neighboring jurisdictions and Metro's regional efforts?

Stewardship and Education

- How can the City work more effectively with stewardship groups, nonprofit organizations and community members to maintain and enhance Portland's natural resources and green infrastructure?
- How can the City increase awareness about non-point source pollution and reduce the impacts of landscaping practices and "Priority Persistent Pollutants"?
- How can the City ensure that all Portland youth have access to nature and achieve a basic environmental literacy, given limited school and local government funding?

REFERENCES

Audubon Society of Portland. *Cats and Wildlife*. Accessed online April 2009. http://www.audubonportland.org/backyardwildlife/brochures/cats

Audubon Society of Portland. *Portland Christmas Bird Count.* Accessed online April 2009. http://www.audubonportland.org/local-birding/christmas count

Batker, David, et. al., Earth Economics. *A New View of the Puget Sound Economy: The Economic Value of Nature's Services in the Puget Sound Basin.* 2008. http://www.eartheconomics.org/FileLibrary/file/Reports/A New View of the Puget Sound Economy.pdf

Birds and Buildings Forum. Birds and Buildings website. http://www.birdsandbuildings.org/index.html. Visited September 2010.

City of Portland. Terrestrial Ecology Enhancement Strategy: Summary and Update. June 2010.

City of Portland Bureau of Environmental Services – *Clean River Plan.* March 2000. http://www.portlandonline.com/bes/index.cfm?c=34834

City of Portland Bureau of Environmental Services – *Draft Portland Plan Comprehensive Plan Evaluation. Environment Technical Working Group.* March 2008. http://www.portlandonline.com/portlandplan/index.cfm?c=47108&a=191223

City of Portland Bureau of Environmental Services – *Draft Watershed Characterization Summary*. March 2004. http://www.portlandonline.com/bes/index.cfm?c=38965&a=107828

City of Portland Bureau of Environmental Services - *Framework for Integrated Management of Watershed Health.* December 2005a. http://www.portlandonline.com/bes/fish/index.cfm?c=33528&a=108300

City of Portland Bureau of Environmental Services – *Invasive Plants Strategy Report*. October 30, 2008. http://www.portlandonline.com/bes/index.cfm?c=47815&a=217069

City of Portland Bureau of Environmental Services – *Portland Watershed Management Plan. Actions for Watershed Health.* 2005b. http://www.portlandonline.com/bes/index.cfm?c=38965

City of Portland Bureau of Environmental Services – *Portland Watershed Management Plan.* – *Annual Reports* (2006-2007 and most recent) http://www.portlandonline.com/bes/index.cfm?c=46479

City of Portland Bureau of Environmental Services – Portland Watershed Characterizations.

4/20/2011 Page 83 of 88

- Columbia Slough http://www.portlandonline.com/bes/index.cfm?c=33221&
- o Johnson Creek http://www.portlandonline.com/bes/index.cfm?c=33212
- Fanno Creek http://www.portlandonline.com/bes/index.cfm?c=33006&
- o Tryon Creek http://www.portlandonline.com/bes/index.cfm?c=32995&
- Willamette River http://www.portlandonline.com/bes/index.cfm?c=31806

City of Portland Bureau of Environmental Services. *Stormwater Permit Year 13 Annual Compliance Report (FY 2007 -2008)*. http://www.portlandonline.com/bes/index.cfm?c=48933&

City of Portland Bureau of Environmental Services. *Terrestrial Ecology Enhancement Strategy*. Review Draft. August 22, 2007.

City of Portland Bureau of Environmental Services. *TMDL Implementation Plan.* March 31, 2008. http://www.portlandonline.com/bes/index.cfm?c=50333&a=247238

City of Portland – Bureau of Environmental Services. *Watershed Assessment Summary. October* 2004.

http://www.portlandonline.com/bes/index.cfm?&a=65171

City of Portland – Bureau of Environmental Services. *Wildlife of Portland.* (poster). June 2010. http://www.portlandonline.com/bes/fish/index.cfm?c=31006&a=307484

City of Portland – Bureau of Planning. *Natural Resource Inventory Update – Riparian Corridors and Wildlife Habitat*. Discussion Draft. August 2007.

http://www.portlandonline.com/planning/index.cfm?c=40439

City of Portland – Bureau of Planning. *Comprehensive Plan Goals and Policies*. Adopted October 1980.

http://www.portlandonline.com/planning/index.cfm?c=34249

City of Portland – Bureau of Planning and Sustainability. *Climate Action Plan 2009*. October 2009. http://www.portlandonline.com/bps/index.cfm?c=49989&a=268612

City of Portland – Bureau of Planning and Sustainability. *Portland Plan Housing Demand and Supply Projections*. Fall 2009.

http://www.portlandonline.com/portlandplan/index.cfm?c=51427&a=283476

City of Portland – Bureau of Planning and Sustainability. *Portland Plan Infrastructure Capacity and Condition Background Report*. Fall 2009.

http://www.portlandonline.com/portlandplan/index.cfm?c=51427&a=270882

City of Portland – Bureau of Planning and Sustainability. *Portland Plan Natural Resource Inventory Background Report*. Fall 2009.

http://www.portlandonline.com/portlandplan/index.cfm?c=51427&a=270883

Page 84 of 88 REFERENCES

Watershed Health

City of Portland – Bureau of Planning and Sustainability. *Portland Plan Urban Forestry Background Report*. Fall 2009. http://www.portlandonline.com/portlandplan/index.cfm?c=51427&a=270889

City of Portland – Parks and Recreation. *Portland's Urban Forest Canopy. Assessment and Public Tree Evaluation*. October 2007.

http://www.portlandonline.com/parks/index.cfm?a=171829&c=38306

City of Portland – River Renaissance. *2005 State of the River Report.* January 2006. http://www.portlandonline.com/river/index.cfm?c=43324&a=105003

City of Portland – River Renaissance. *2004 Strategy Report*. December 2004. http://www.portlandonline.com/river/index.cfm?c=38433&a=78885

City of Portland – River Renaissance. *Willamette River Conditions Report.* October 2004. http://www.portlandonline.com/river/index.cfm?c=38342&a=78882

City of Portland – visionPDX. http://www.visionpdx.com/

City of Portland – Water Bureau. *Discover Your Drinking Water*. Fact sheet. No date.

Climate Leadership Initiative, Institute for a Sustainable Environment, University of Oregon. *Lower Willamette Subbasin: Natural Systems Workshop Summary Report.* April 2010.

Corporation for National and Community Service. *Volunteering in America Research Highlights*. July 2009.

http://www.volunteeringinamerica.gov/assets/resources/VolunteeringInAmericaResearchHighlights.pdf

David Evans and Associates, Inc. and ECONorthwest. *Comparative Valuation of Ecosystem Services: Lents Project Case Study.* June 2004.

http://yosemite.epa.gov/SAB/sabcvpess.nsf/b3172537ac8bc12b85256dbf0056c462/7d3938054039aeee85256ed70050b52f/\$FILE/Lents%20Project%20Final%20Submittal%20June.pdf

ECONorthwest. Economic Arguments for Protecting the Natural Resources of the East Buttes Area in Southeast Portland. May, 2009. http://www.econw.com/

Johnson, D. and O'Neil, T., eds. 2001. *Wildlife-Habitat Relationships in Oregon and Washington*. Oregon State University Press. http://oregonstate.edu/dept/press/u-w/WildlifeHabitat.html

Metro. *State of the Watersheds Monitoring Report.* December 2006. http://www.oregonmetro.gov/index.cfm/go/by.web/id=27579

4/20/2011 Page 85 of 88

NOAA. National Marine Fisheries Service. http://www.nwr.noaa.gov/ESA-Salmon-Listings/Salmon-Populations/Index.cfm 2009.

NOAA. National Marine Fisheries Service. *Endangered Species Act – Section 7 Consultation Final Biological Opinion: Implementation of the National Flood Insurance Program in the State of Washington Phase One Document – Puget Sound Region.* September 22, 2008. https://pcts.nmfs.noaa.gov/pls/pcts-pub/sxn7.pcts upload.download?p file=F3181/200600472 fema nfip 09-22-2008.pdf

Netusil N.R. and S. Chattopadhyay. 2005. *Economic Benefits of Large Patches of Tree Canopy: A Second-Stage Hedonic Price Analysis Conference Proceedings*. W-1133 2005 Annual Conference, Salt Lake City, Utah http://ideas.repec.org/a/uwp/landec/v86y2010i2p281-293.html

New York City Audubon. Bird-safe Building Guidelines. http://www.nycaudubon.org/home/BirdSafeBuildingGuidelines.pdf No date.

Oregon Department of Environmental Quality. Total Maximum Daily Load's Program. http://www.deq.state.or.us/wg/tmdls/tmdls.htm

Oregon Department of Environmental Quality. *Willamette Basin TMDL*. June 2004. http://www.deq.state.or.us/WQ/willamette/willamette.htm

Oregon Department of Environmental Quality. Website accessed April 2009. http://www.oregon.gov/DEQ/

Oregon Department of Fish and Wildlife, Ocean Salmon and Columbia River Program. – Abundance and Distribution of Fish Species in City of Portland Streams: Completion Report 2009. http://www.portlandonline.com/bes/fish/index.cfm?c=51048&a=280352

Oregon Department of Fish and Wildlife, Ocean Salmon and Columbia River Program. – Seasonal Composition and Distribution of Fish Species in the Lower Columbia Slough: Completion Report 2009. http://www.portlandonline.com/bes/fish/index.cfm?c=51048&a=291276

Oregon Department of Human Services. *Fish Advisories and Consumption Guidelines*. Accessed online 2009. http://www.oregon.gov/DHS/ph/envtox/fishconsumption.shtml#Columbia

Oregon Watershed Enhancement Board. Website accessed April 2009. http://www.oregon.gov/OWEB/WSHEDS/wsheds councils overview.shtml

Poracsky, Joseph & Michael Lackner. Portland State University – Geography Department. *Urban Forest Canopy Cover in Portland, Oregon, 1972 – 2002. Final Report.* April 2004. http://web.pdx.edu/~poracskj/Cart%20Center/psucc200404-047.pdf

Page 86 of 88 REFERENCES

Watershed Health

Schueler, T. and H. Holland, eds. *The Practice of Watershed Protection*. 2000. Center for Watershed Protection. Ellicott City, MD. http://www.stormwatercenter.net/Library/Practice Articles.htm

Snyder, Daniel T. Estimated Depth to Ground Water and Configuration of the Water Table in the Portland, Oregon Area. U.S. DOI and USGS. Scientific Investigations Report 2008-5059.

Tinus, Eric S., James A. Koloszar, David L. Ward. Oregon Department of Fish and Wildlife. "Abundance and Distribution of Fish in City of Portland Streams." Final Report 2001-03. Volume 1 – Final Report of Research. December 2003. http://www.portlandonline.com/bes/fish/index.cfm?c=34287

U.S. Army Corps of Engineers. 1987. *Corps of Engineers Wetland Delineation Manual*. Department of the Army, Waterways Experiment Station. http://www.wetlands.com/regs/tlpge02e.htm

U.S. Environmental Protection Agency. "Protecting Water Resources with Higher-Density Development." No date. http://www.epa.gov/piedpage/pdf/protect_water_higher_density.pdf

U.S. Fish and Wildlife Service – Columbia River Fisheries Program Office. *Tryon Creek Restoration Monitoring Project: FY2008 Progress Report.* February 2009.

http://tcwc.tryonfriends.org/pics/Tryon%20Creek%20Restoration%20Monitoring%20Project%202008%20Progress%20Report%20Final.pdf

4/20/2011 Page 87 of 88

Acknowledgements

Bureau of Planning and Sustainability (BPS)

Mayor Sam Adams, *Commissioner-in-charge*Susan Anderson, *Director*Joe Zehnder, *Chief Planner*Steve Dotterrer, *Principal Planner*Eric Engstrom, *Principal Planner*Gil Kelley, *Former Director, Bureau of Planning*

Primary Authors

Marie Johnson, *Program Coordinator, BES*Marlies Wierenga, *Program Coordinator, Bureau of Environmental Services (BES)*Ryan Orth, *Envirolssues (consultant)*

Contributors

Hannah Dondy-Kaplan, *Intern, BES* Sandi Hansen, *BES*

Technical Advisors

Kristen Acock, BES Mary Bushman, BES

Amy Chomowicz, BES

Sara Culp, *BES*

Steve Dotterrer, BPS

Ivy Dunlap, BES

Jennifer Goodridge, BES

Dawn Hottenroth, BES

Roberta Jortner, BPS

Jennifer Karps, BES

Colleen Mitchell, BES Anne Nelson, BES

Marc Peters, *BES*

Claire Puchy, BES

Maggie Skenderian, BES

Henry Stevens, \emph{BES}

Naomi Tsurumi, BES

Dawn Uchiyama, BES

Page 88 of 88 REFERENCES