





PLANNING PROCESS

- · River Plan Committee
- · Stakeholder interviews
- Task Groups
- Design Charette
- Public meetings
- Individual meetings
- Site Visits













BENEFITS

The River Plan / North Reach provides benefits for:

- the environment
- industry
- neighborhoods
- the public
- state and federal agencies
- the City of Portland







BACKGROUND

What is the River Plan / North Reach?

A comprehensive multi objective plan that will:


- Update and replace the existing 1987 Willamette Greenway Plan and zoning code Respond to new environmental information and challenges
- Respond to Dolan vs. City of Tigard
- Integrate economic development into river planning
- Achieve clearer regulations
- Recommend implementation actions

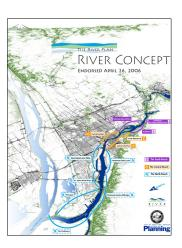




COMPREHENSIVE PLAN POLICIES

Comprehensive Plan Policies (River Renaissance Vision, 2001) Comprehensive Plan Objectives (River Concept, 2006)





The River Plan North Reach

- Economic Prosperity
- Watershed Health
- Access
- Riverfront Communities
- Working with our Partners

FOCUS AREAS





ECONOMIC PROSPERITY

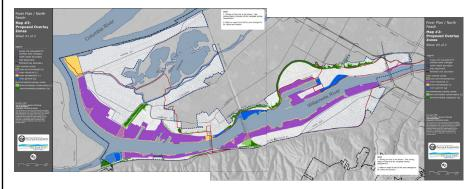
KEY RECOMMENDATIONS

- 1. Strengthen protection of industrial sanctuaries
- 2. Continue to reserve the riverfront for river-dependent or river-related uses
- 3. Increase regulatory certainty and flexibility
- 4. Invest in or advocate for public infrastructure improvements to fuel industrial reinvestment and create jobs



The River Plan North reach

PROPOSED OVERLAY ZONING



Purple: River Industrial (i) Blue: River General (g) Orange: River Recreation (r) Yellow cross hatch: River Environmental (e) Dark Green: Environmental Protection (p) Light Green: Environmental Conservation (c)

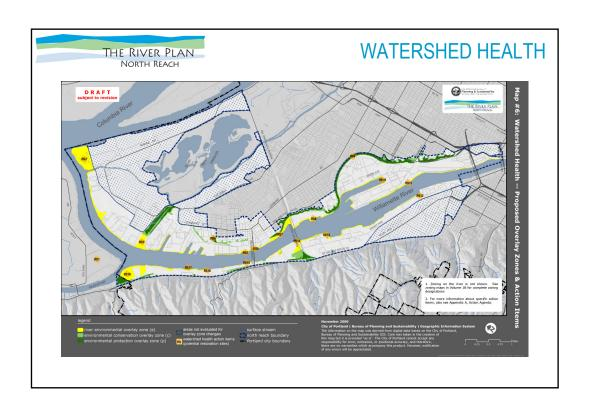


WATERSHED HEALTH

KEY RECOMMENDATIONS

- 1. Adopt an updated Willamette River Natural Resources Inventory for the North Reach.
- 2. Adopt a new river environmental overlay zone applied to natural resource areas along the river.
- 3. Update the environmental conservation and protection overlay zones on upland natural resource areas.
- 4. Develop a River Restoration Program for the North Reach.





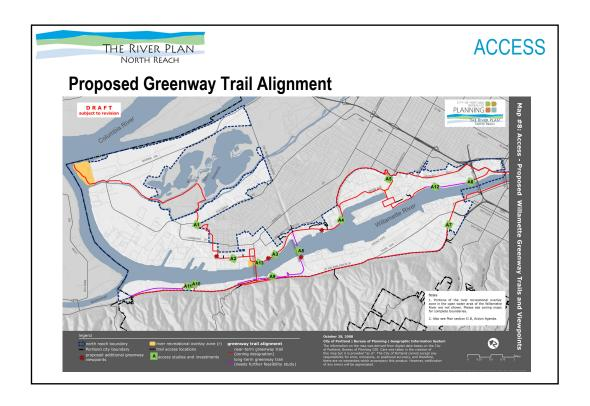


ACCESS

KEY RECOMMENDATION

Update the Willamette Greenway Trail alignment (short term and long term)







RIVERFRONT COMMUNITIES

KEY RECOMMENDATIONS

- St. Johns / Cathedral Park community
- Linnton community
- University of Portland





WORKING WITH OUR PARTNERS

KEY RECOMMENDATIONS

- 1. Improve regulatory efficiency for activities below OHWM
- 2. Provide clear guidance for contaminated site cleanup





MAYOR'S PROPOSED AMENDMENTS

Mayor Adams' Proposed Amendments include:

- Revised vegetation standard
- Support for continued review below ordinary high water
- Clarification of when on-site or off site mitigation is preferred
- A temporary fee in lieu of mitigation
- Clarification of the City's role in mitigation banking
- Revised trail alignment in Linnton
- Revised environmental zoning near the University of Portland
- Clarified contamination related code
- New development standards for City parks
- Establishment of a North Reach Advisory Committee (NoRAC)







PRIOR TO IMPLEMENTATION ON 1/1/11

Mitigation Calculation Method

- Independent science panel review
- Stakeholder meetings
- · City Council hearing

Develop and adopt administrative rules



