

2035 Comprehensive Plan Code Reconciliation Project

PSC Work Session January 9, 2018



Bureau of Planning and Sustainability Innovation. Collaboration. Practical Solutions.



Agenda

Discuss:

Topic 7 – Self-Service Storage uses

Action Requested:

- Approve the <u>Code Reconciliation Project Proposed Draft</u>, as amended by the additional code amendments in the January 4 memo, and the amendments that implement the preferred approach on Self-Service Storage facilities and active use requirements and standards.
- Direct staff to update the effective dates for new codes throughout Title 33, where appropriate, from January 1, 2108 to May 24, 2018.



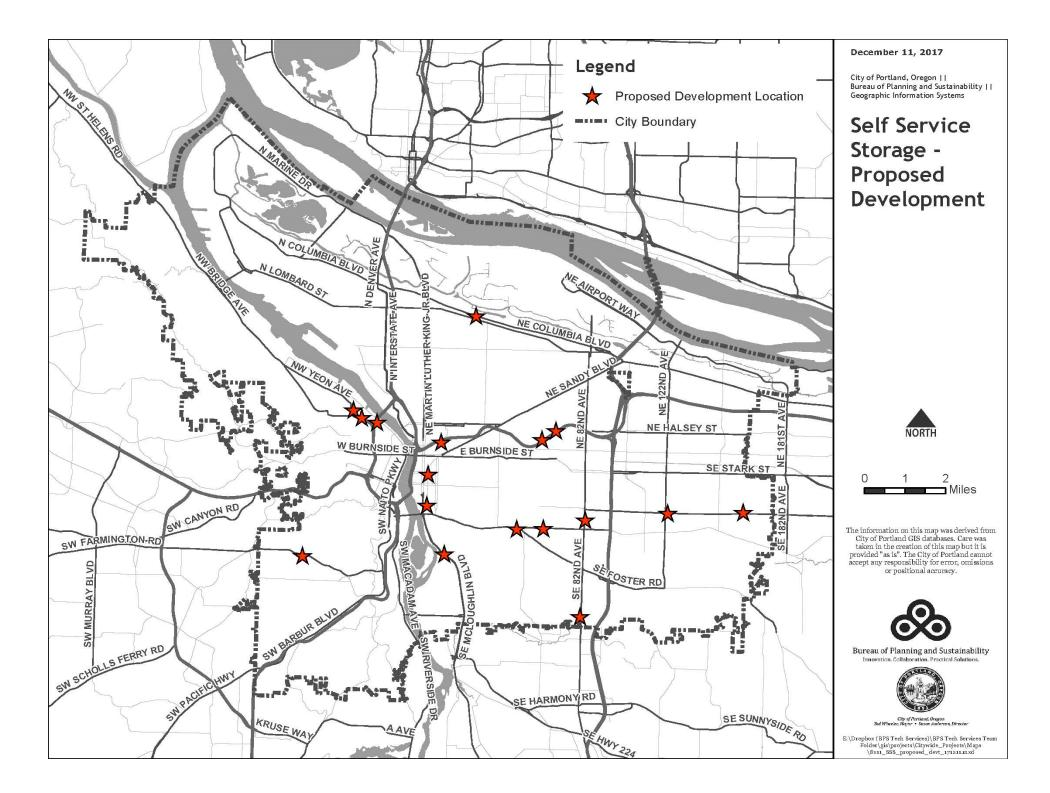


- PSC received testimony from stakeholders requesting that the city:
 - prohibit Self-Service Storage uses in the CM3 and CE zones, or
 - prohibit Self-Service Storage uses in the CM3 and CE zones on frequent service transit streets, or
 - limit the size of self-service storage uses and/or apply additional development standards similar to Centers Main Street overlay zone.



- Strong demand due to increase in apartments and limited SSS development during recession.
- At least 17 projects proposed/built in past 4 years.
- Over 1,500,000 square feet of total space.
- Buildings from 74,000 SF to over 150,000 SF.
- Variety of zones; many on transit streets.





Currently Allowed Zones	Future Allowed Zones
CG, CX	CE, CM3, CX
EX, EG1, EG2	EX, EG1, EG2
IH, IG1, IG2	IH, IG1, IG2

Currently Limited Places	Future Limited Places
Selected Plan Districts	Selected Plan Districts
	Main Street Overlay
	Prime Industrial Overlay

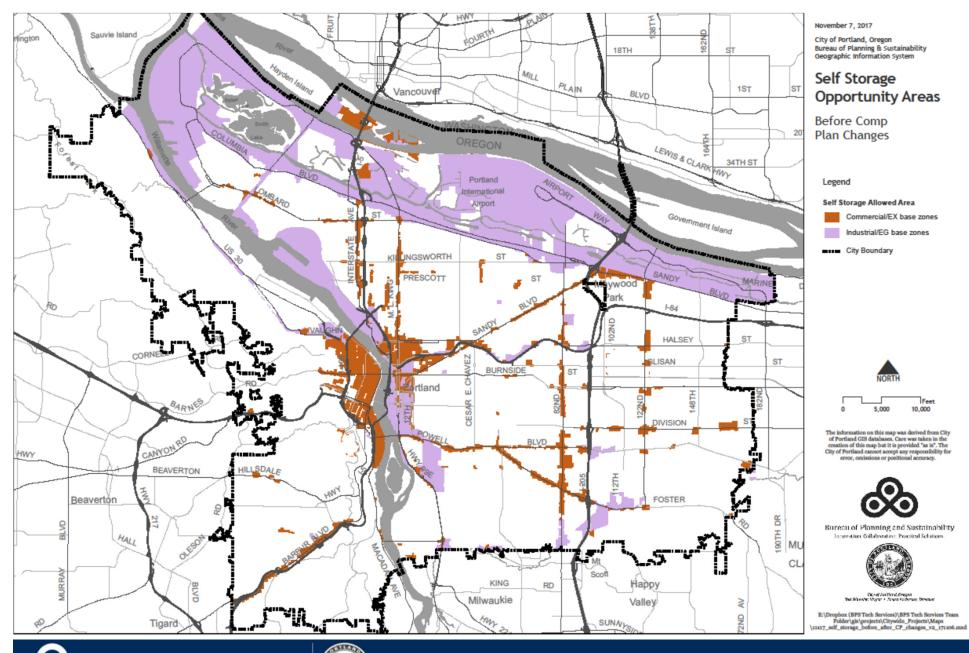




Zones	Allowed Acres Before CP Changes	Allowed Acres After CP Changes	Change
EG, IG, IH	13,616	1,619	-11,997
C and EX	2,989	2,398	-591
Total	16,605	4,017	-12,587



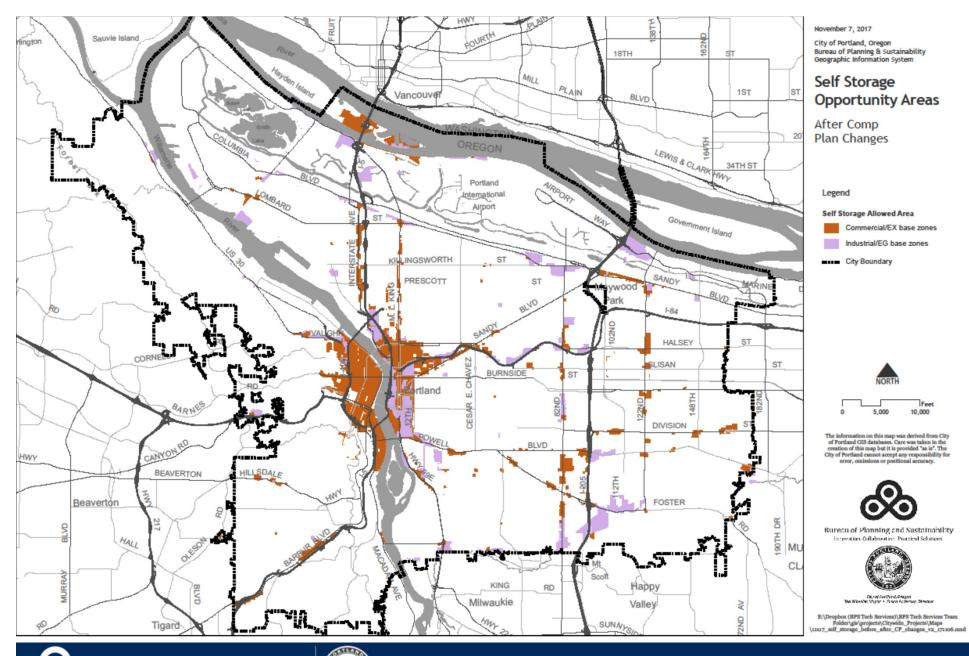




Bureau of Planning and Sustainability Innovation. Collaboration. Practical Solutions.

sh.

PSC Work Session 01-09-18 | 8





Bureau of Planning and Sustainability Innovation. Collaboration. Practical Solutions.

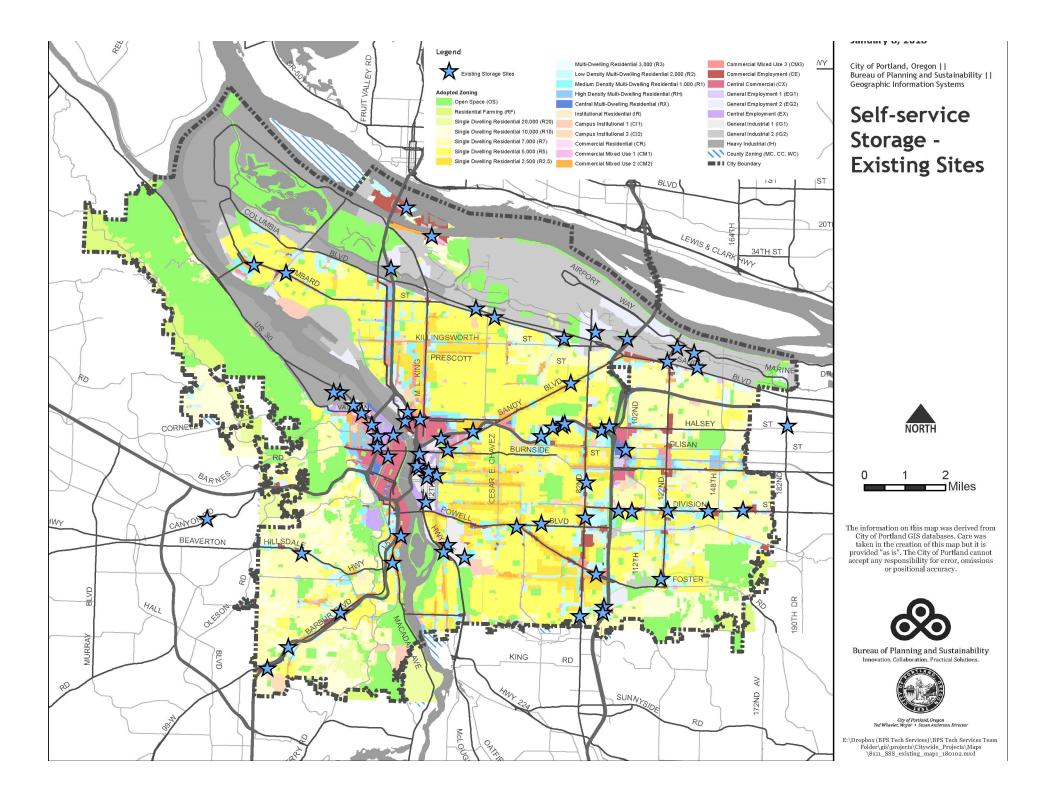


PSC Direction from 12/12/17:

- Include language to require that active uses face the transit corridor.
- Include language that specifies a required depth for the active use.
- Expand use requirements to streetcar lines, BRT lines, and light-rail transit stations.
- Consider whether Self-Service Storage uses are appropriate in the CM3 zone in high amenity/public investment areas.







Proposal:

- In the CM3, CE, CX, EX and EG zones require 25% of the ground floor area within 100 feet of a Civic Corridor, Neighborhood Corridor, and Streetcar Line, and on long site frontages within 500 feet of a Transit Station to be in an "active" use;
- require a minimum 12-foot height and 25-foot depth for the space for the use, and
- require that the use face and have an entrance on a transit street.

Active uses: Household Living; Retail Sales and Service; Office; Vehicle Repair; Industrial Service; Manufacturing and Production; Wholesale Sales; Daycare; Community Service; or Religious Institutions.



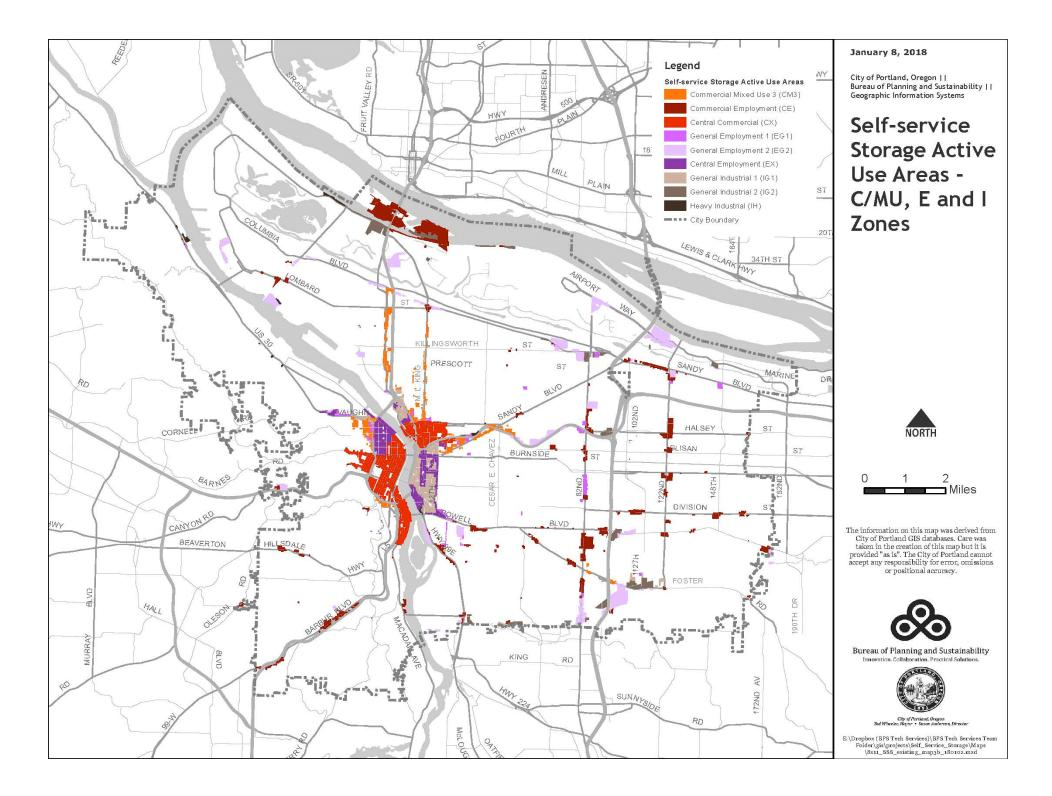


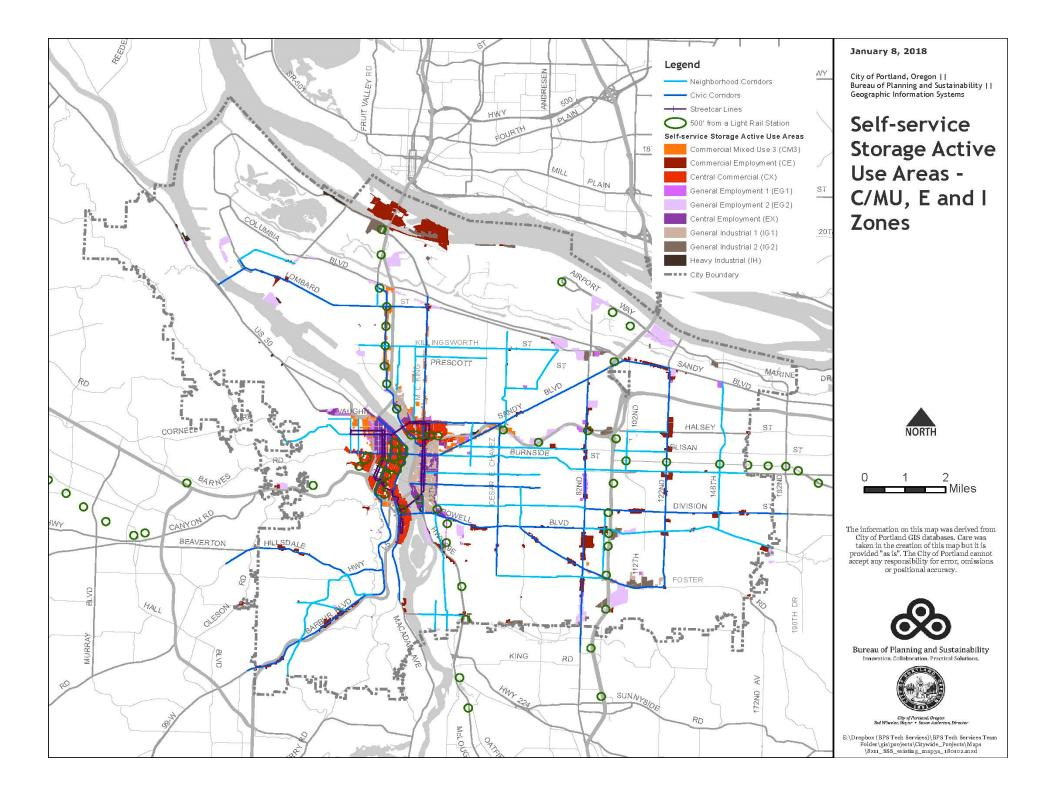
Options:

- Option 1: Limit the total floor area of Self-Storage uses to 50% in the CM3 zone in these locations.
- Option 2: <u>Prohibit Self-Storage</u> in the CM3 zone in these locations.
- **Option 3:** <u>No change</u> to the use allowance in CM3.









Zones	Total Acres	Total Acres less limited area
CE	983	588
CM3	282	152
СХ	754	197
EG1	137	80
EG2	829	687
EX	346	156
IG1	340	340
IG2	359	359
IH	37	37
Total	4067	2596





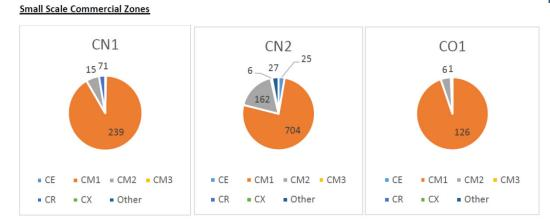
Resource Slides

PSC Work Session

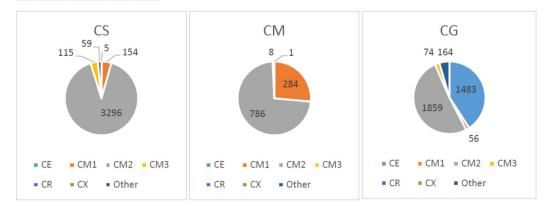


Bureau of Planning and Sustainability Innovation. Collaboration. Practical Solutions.



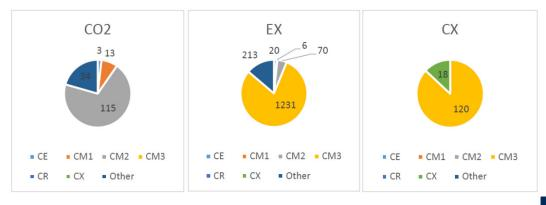


Medium Scale Commercial Zones



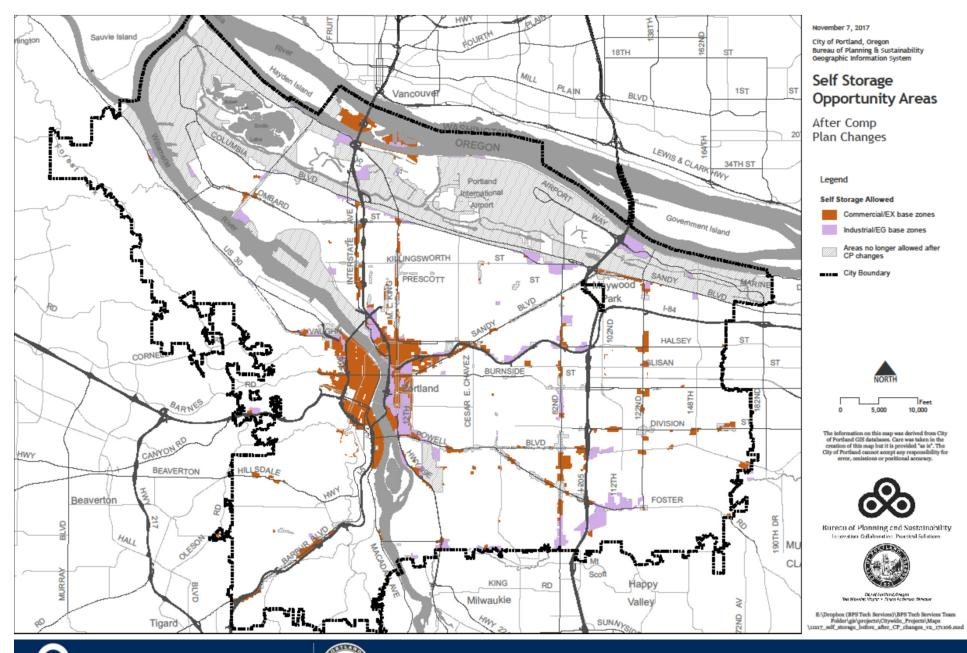
Topic 7 – Self Service Storage

Medium and Large Scale Commerical Zones



Zones	Total Acres	Total Acres less limited area w/ I zones
CE	983	588
CM3	282	152
CX	754	197
EG1	137	80
EG2	829	687
EX	346	156
IG1	340	264
IG2	359	233
IH	37	32
Total	4067	2389

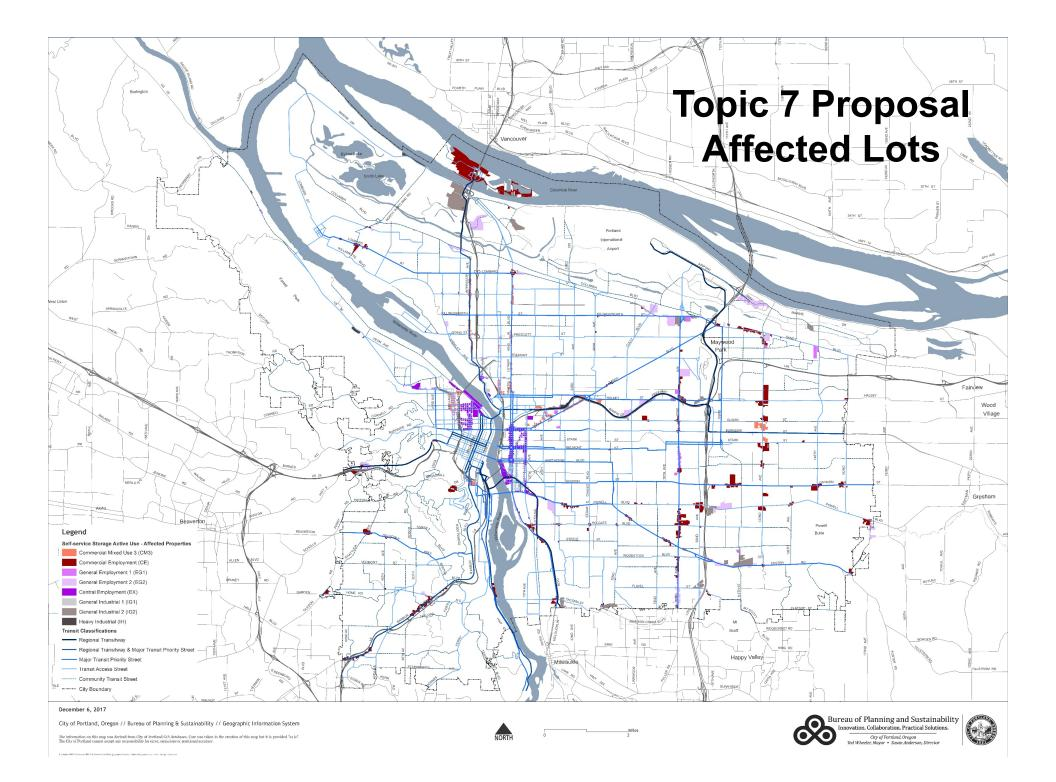






Bureau of Planning and Sustainability Innovation. Collaboration. Practical Solutions.

PSC Work Session 01-09-18 | 20



Topic 1 – Apply CR Zone

- Larger policy issue needs further study
- Coordinate with BDS to consider fees for Comprehensive Plan map and Zoning map amendments.





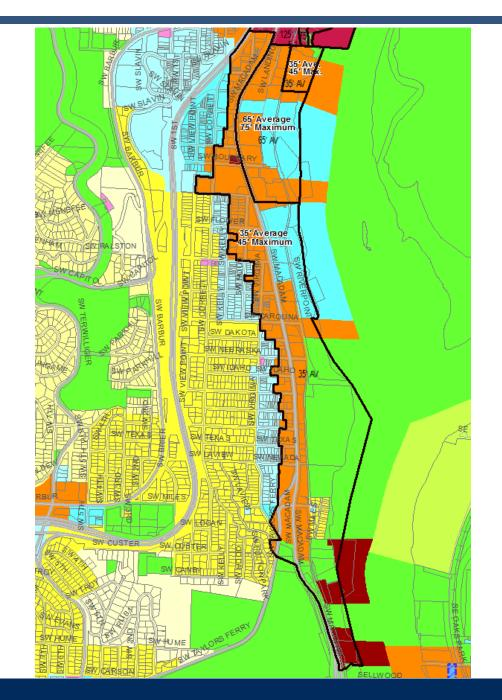
Topic 2 – Plan District FAR

Plan District	FAR	IH Bonus
Macadam	2:1	0.5:1
Hayden Island (JB)	0.75:1	0.75:1
Hollywood (CS/75')	4:1	1:1





Topic 2 – Plan District FAR



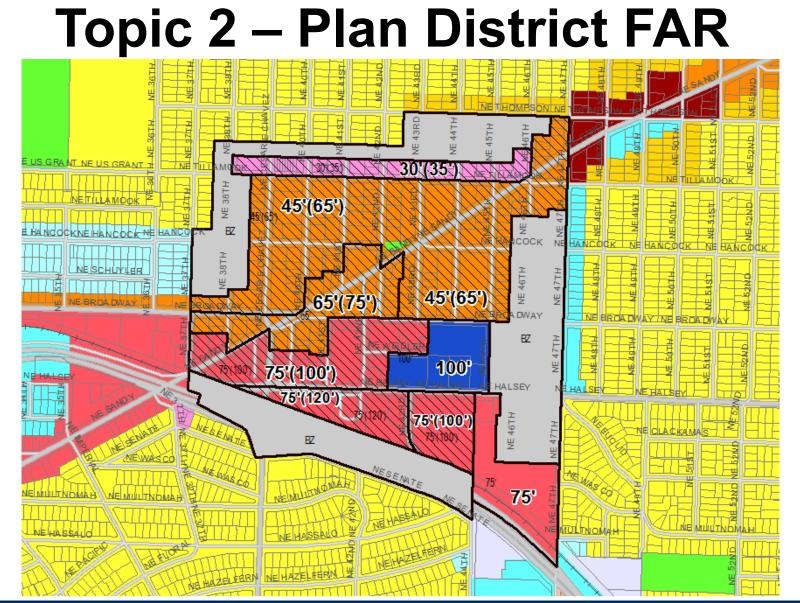




Topic 2 – Plan District FAR











Topic 5 - Title 11, Trees

- Exempts several zones outright that allow 100 % lot coverage with no required landscaping: CX, EX, CS, CM, IG1, IH zones.
- 11.50.040 Tree Preservation Standards: applies to all sites 5,000 SF or larger and with 85% or less existing or proposed building coverage.
- 11.50.050 Tree Density Standards: required tree area is based on use (Option A), or sliding scale in Option B.





Building Coverage and Landscaping

Summary of Development Standards in Commercial/Mixed Use Zones

	CR	CM1	CM2	CM3	CE	сх
Max. Building Coverage: Inner Pattern Area	85%	85%	100%	100%	85%	100%
Max. Building Coverage: Eastern, Western, and River Pattern Areas	75%	75%	85%	85%	75%	100%
Min. Landscaped Area	15%	15%	15%*	15%*	15%	None
* Allows urban green options as alternative to traditional landscaping						





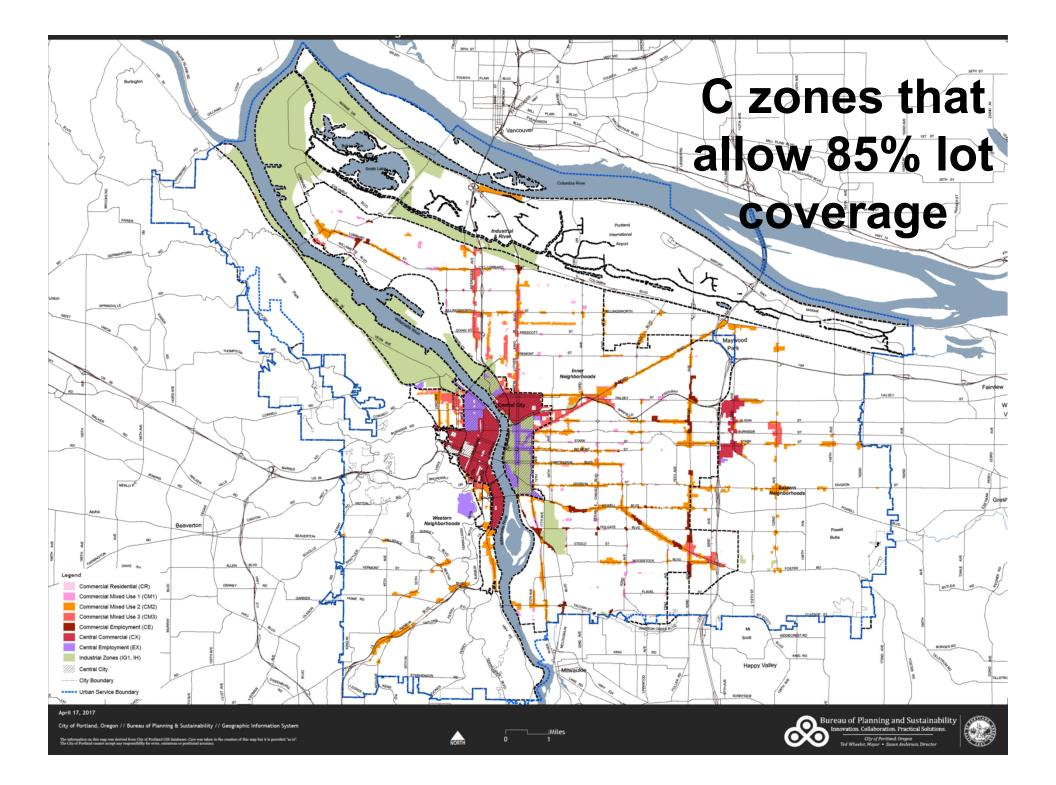
Lot Coverage and Landscaping

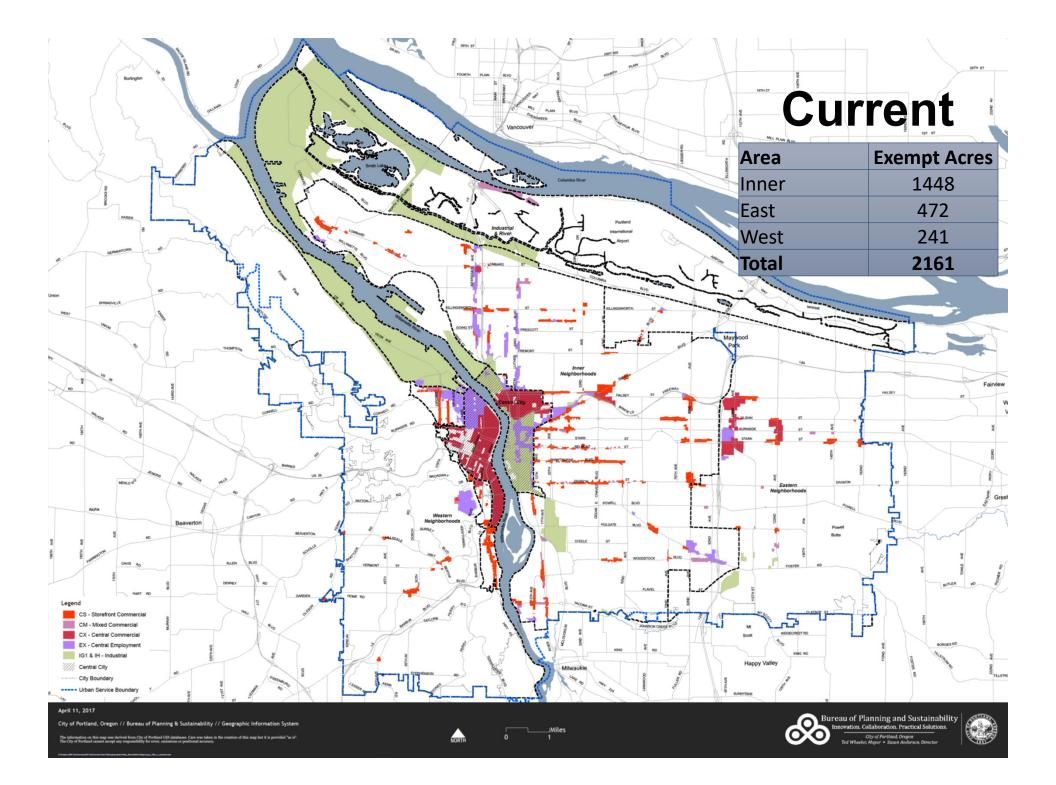


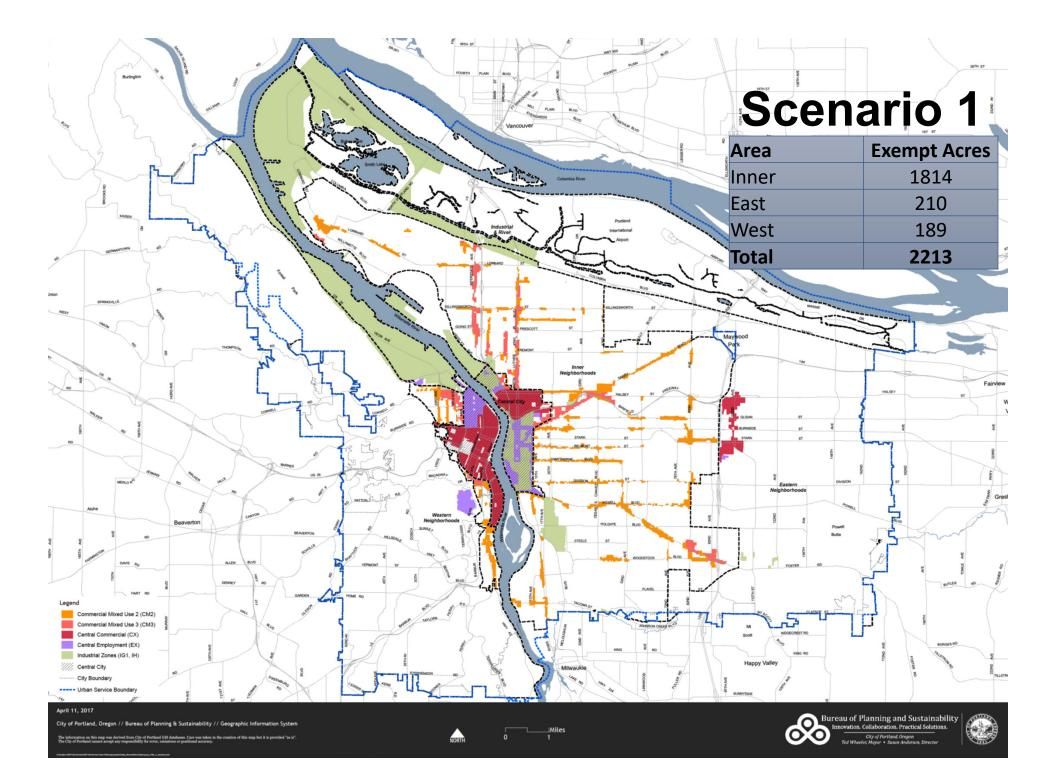
Relate development standards to pattern areas

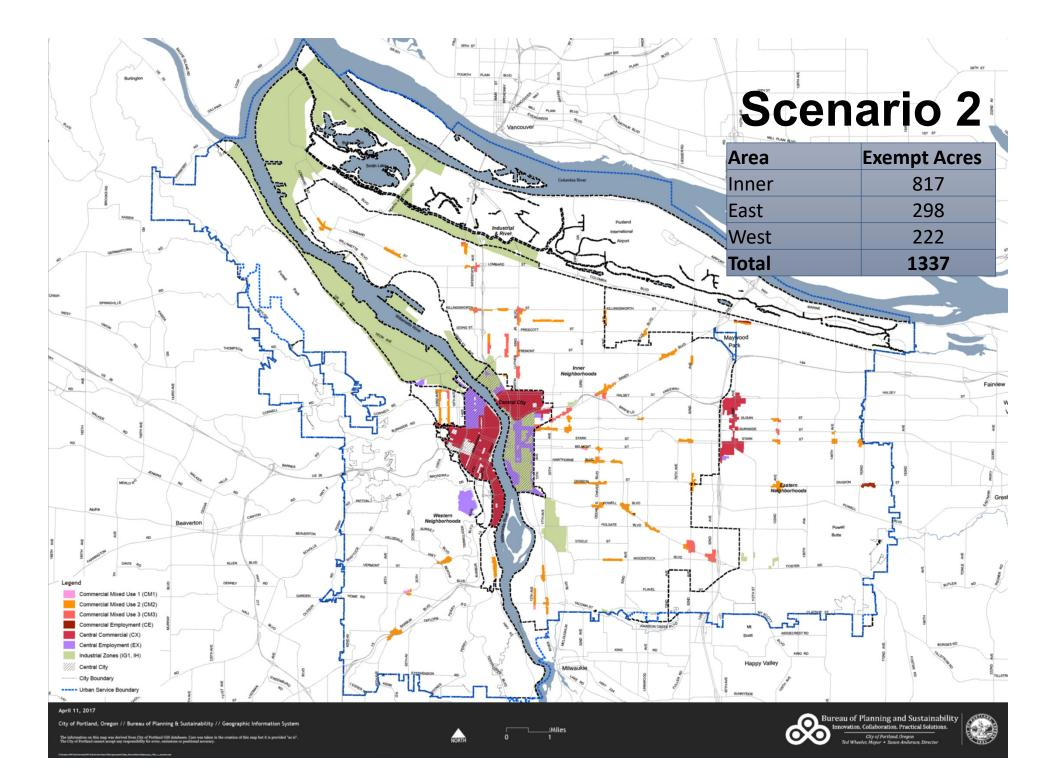


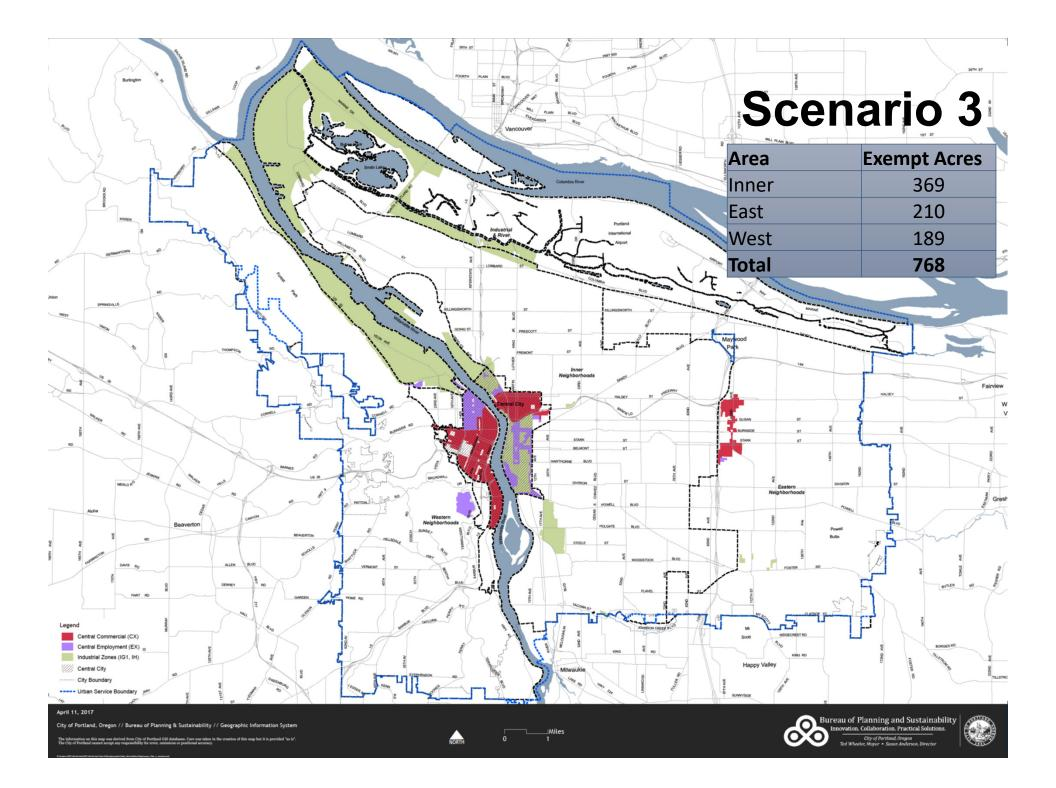












Acreage Changes

Exempt Zone Acreage by Scenario				
	Existing	1	2	3
Inner	1448	1814	817	369
East	472	210	298	210
West	241	189	222	189
Total	2161	2213	1337	768





Title 11 and Title 33

11.50.050.C.2 Required Tree Density.

The required tree area shall be planted with some combination of large, medium or small canopy trees at the following rates:

Table 50-3 Number of Required Trees and Minimum Planting Area

Canopy size category (at maturity)	Number of trees required per size of tree area	Min. required planting area per tree (min. dimension)
Large	1 per 1,000 s.f.	150 s.f. (10' x 10')
Medium	1 per 500 s.f.	75 s.f. (5' x 5')
Small	1 per 300 s.f.	50 s.f. (3' x 3')

33.248.020.A.2 L1, general landscaping.

- 2. Required materials. The L1 standard has two different requirements for trees and shrubs. Ground cover plants must fully cover the remainder of the landscaped area.
 - a. Where the area to be landscaped is less than 30 feet deep, the standard is <u>one large tree</u> <u>per 30 linear feet, one medium tree per 22</u> <u>linear feet, or one small tree per 15 linear</u> <u>feet</u>. Trees of different sizes may be combined to meet the standard. Trees may be grouped.
 - b. Where the area is 30 feet deep or greater, the requirement is either two high shrubs or three low shrubs per 400 square feet of landscaped area in addition to the trees required in 2.a, above. The shrubs and trees may be grouped.





Title 11 and Title 33

	Title 11	Title 33 (L1)
Site size	10,000	10,000
Bldg. Coverage	85% (8,500)	85% (8,500)
Tree Area/LS Area	15% (1,500)	15% (1,500)
Dimension	100 x 15	100 x 15
Large Tree Std.	1/1000 sf	1/30 lf
# Required	1.5	3.3
Med Tree Std.	1/500 sf	1/22 lf
# Required	3	4.5
Small Tree Std.	1/300 sf	1/15 lf
# Required	5	6.6

Title 11 Tree Planting & Establishment, Fee in Lieu (per tree): \$487.50





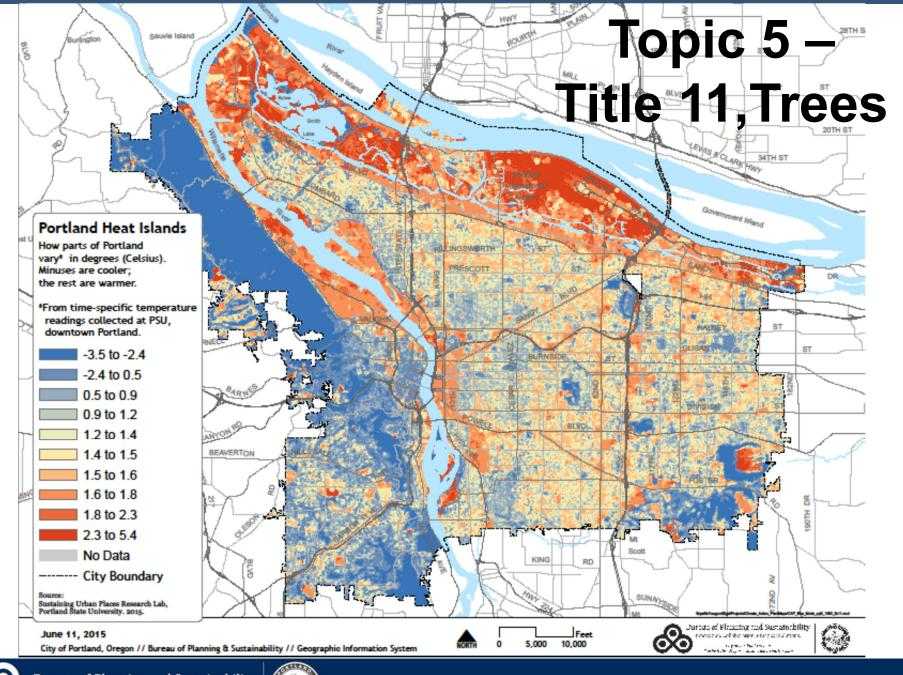
Title 11 and Title 33

	Title 11	Title 33 (L1)
Site size	10,000	10,000
Bldg. Coverage	85% (8,500)	85% (8,500)
Tree Area/LS Area	15% (1,500)	15% (1,500)
Dimension	50 x 30	50 x 30
Large Tree Std.	1/1000 sf	1/30 lf
# Required	1.5	1.6
Med Tree Std.	1/500 sf	1/22 lf
# Required	3	2.3
Small Tree Std.	1/300 sf	1/15 lf
# Required	5	3.1

Title 11 Tree Planting & Establishment, Fee in Lieu (per tree): \$487.50











Topic 6 – Signs, Title 32

- Assigns CM1 zone to the "smaller" allowances indicated in Table 2 and Table 3.
- Assigns CM2 and CI2 zones to the "medium" allowances indicated in Table 2 and Table 3.
- Assigns CM3 zone to the "larger" allowances indicated in Table 2 and Table 3.
- Assigns CR and CI1 zones to the standards of Table 1, which include residential zones.





Topic 6 - Title 32, Signs

Table 1					
Standards for Permanent Signs in <u>CI1, CR,</u> IR, OS and RF Through RH Zones [1]					
Use Category/Structure Type[2]	Number of Signs	Max. Sign Face Area	Types of Signs Allowed	Maximum Sign Height	Additional Signs Allowed [3]
Household Living/ Houses, Duplexes, Attached Houses.	1 per site	1 sq. ft.	Fascia, Painted Wall	Top of wall, or 10 ft. whichever is less.	lawn signs, directional signs
			Freestanding	6 ft.	
Household Living/ Townhouse, Multi-dwelling Group Living, Day Care, Nonresidential category uses not listed below.	1 per building	10 sq. ft.	Fascia, Awning, Painted Wall Freestanding	Top of wall	lawn signs, directional signs
			Treestanding	10 ft.	
Subdivisions, PUDs, Houseboat Moorages, Mobile Home Parks, Agricultural Uses. [4]	1 per entrance	32 sq. ft.	Monument	10 ft.	lawn signs, directional signs
Parks and Open Areas [5]	1 per street frontage	10 sq. ft.	Monument	10 ft.	lawn signs, directional signs
Colleges, Community Service, Medical Centers, Religious Institutions, Schools, Commercial Outdoor Recreation, Major Event Entertainment, and nonconforming uses in Commercial and Industrial use categories.	The sig	n standards of t	he CN <u>RX</u> zone s appl <u>ie</u>	<u>s</u> y. See Section 32.32	· · · · · ·





Standard	Table 2 ds for Permanent Signs in Nonresidential Zones and RX	Zone [1]		
(Amended by Ordinance No. 176469, effective July 1, 2002.)				
	<u>CE, CM3CO2, CG</u> , EG1&2,			
	EX, IG1&2, IH	<u>CI2, CM2, CS, CX</u>	CM1, RX	
Signs Attached to Buildings				
Size Allocation	 1 sq. ft. per 1 ft. of primary bldg. wall if a freestanding sign is also on the same street frontage 1-1/2 sq. ft. per 1 ft. of primary bldg. wall if there is no freestanding sign on the same street frontage 	Same	Same	
Maximum Number	No limit within size allocation	Same	Same	
Maximum Area Per Sign	200 sq. ft.	100 sq. ft.	50 sq. ft.	
Min. Guaranteed Sign Area For A Ground Floor Tenant Space	32 sq. ft.	Same	Same	
Types Allowed				
Fascia, Awning, Marquee, Pitched Roof, Painted Wall	Yes	Yes	Yes	
Projecting	Yes, but no projecting signs if a freestanding sign is also on the same street frontage	Same	Same	
Rooftop	No	No	No	
Freestanding Signs				
Maximum Number	1 per site or 1 per 300 ft. of arterial street frontage and 1 for each additional 300 ft. or fraction thereof [2].	1 per arterial street frontage [3]	1 per arterial stree frontage [3]	
When Not Allowed	Not allowed if there is already a projecting sign on the same site frontage, or if existing signs attached to buildings exceed the limit of 1 sq. ft. to 1 ft. of primary building wall	Same	Same	
Size Allocation For All Freestanding Signs	1 sq. ft. per 1 ft. of arterial street frontage. Local street frontage can be used if there are not arterial site frontages.	Same	Same	
Size Limit	200 sq. ft <u>.</u>	100 sq. ft.	50 sq. ft.	
Maximum Height	25 ft. [4]	20 ft. [4]	15 ft. [4]	
Additional Signs Allowed [5]				
Directional Signs, Portable Signs, Lawn Signs	e Signs, Lawn See Subsections 32.32.030 G-J			

Topic 6 Title 32 Signs

Bureau of Planning and Sustainability te winnovation: Collaboration. Practical Solutions, first 3 charding sign. Regional Trutheways that are not also Major City Traffic



used on the second sign. For example, a 350 foot street frontage may have a 200 sq. ft. and a 50 sq. ft. idered arterial streets for purposes of this Title.

Topic 6 - Title 32, Signs

Table 3 Sign Features for All Signs In Table 2					
CO2, CS, CG <u>CE, CI2, CM2, CM3</u> , CX, EG1&2, EX, IG&2, IH CN1&2, CO1, CM1, RX					
Changing Image Sign Features (see 32.32.030.D)	Yes [1]	No[2]			
Lighting	Direct, Indirect, or Internal	Same			
Maximum Distance Extending Into R-O-W (see 32.32.030.C)	6-1/2 ft. or 2/3 of distance to roadway, whichever is less	Same			
Maximum Area Extending into R-O-W (see 32.32.030.C)	30 sq. ft.	Same			

Yes = Allowed Notes: No = Prohibited

 Changing image sign features are allowed in the CO2, CS, CGCE, CI2, CM2, CM3, CX, EG1 &2, EX, IG1 &2, and IH zones if they meet the standards of 32.32.030 D., Changing image sign features.

[2] Changing image sign features are prohibited in the RX, CN, COI, CII and CM1 zones; except, changing image sign features are allowed in these zones if the sign is in, or adjacent to and facing, a sports field and meets the standards of 32.32.030 C, Changing image sign features.



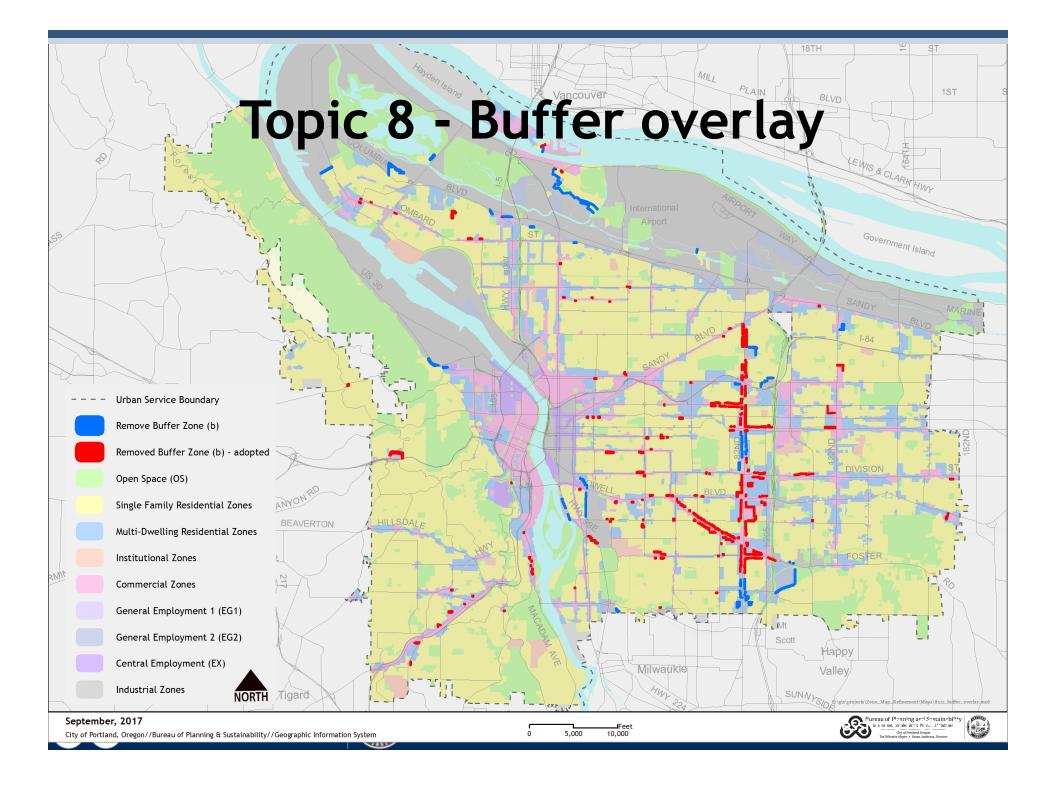


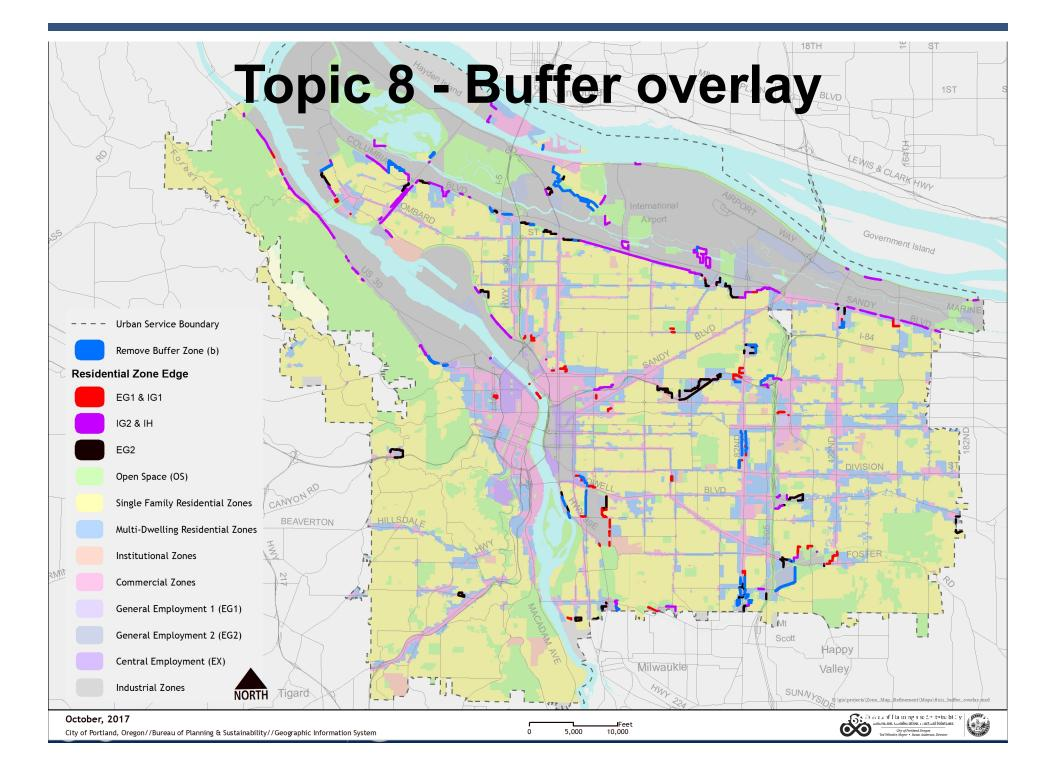
Topic 8 – Buffer Overlay

- Extend updated residential buffering approach in C zones to EG and I zones.
- Proposed citywide update of setbacks, landscaping, and exterior activity limits in EG and I zones adjacent to R zones, sized to match or exceed standards in C zones.
- Proposed removal of Buffer overlay from map and code.







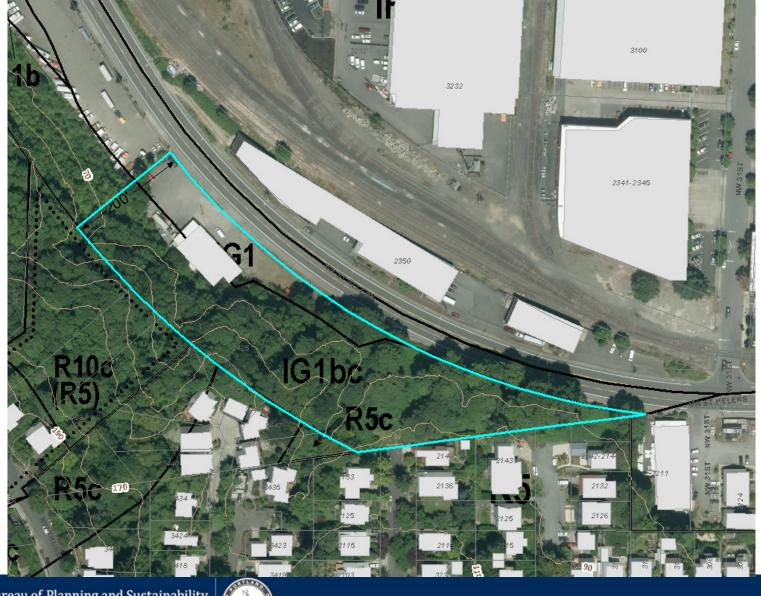


Topic 8 – Buffer Overlay

- In the EG1 and IG1 zones, building setback changes from 8 to 14 feet for buildings higher than 16 feet to 10 feet.
- In the IG2 and IH zones, require a 25-foot setback and L3 landscaping (vertical screen) for exterior work activities. Delete the current 10' + L4 landscaping option.



Topic 8 – Willamette Heights testimony

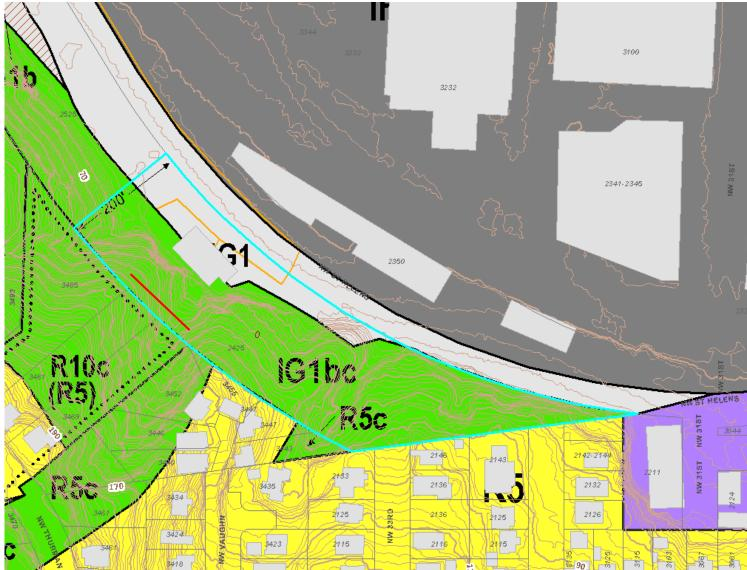




Bureau of Planning and Sustainability Innovation. Collaboration. Practical Solutions.



Topic 8 – Willamette Heights b-overlay



Bureau of Planning and Sustainability Innovation. Collaboration. Practical Solutions.



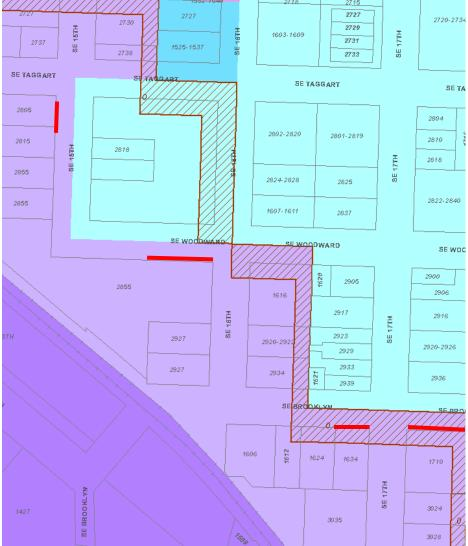
Topic 8 – Driveway access limit inconsistencies







Topic 8 – Driveway access limit – nonconforming sites









Topic 8 – Driveway access limit – Columbia East





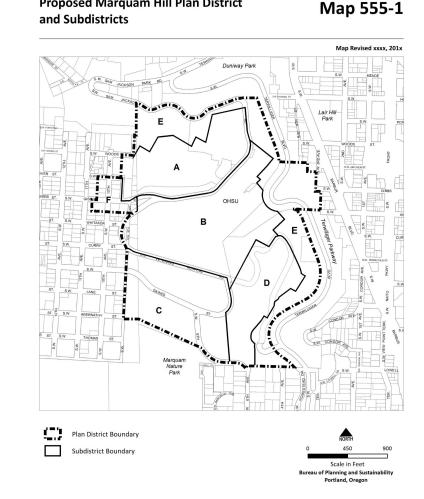
Bureau of Planning and Sustainability Innovation. Collaboration. Practical Solutions.



Topic 9 – Marquam Hill

Proposed Marguam Hill Plan District

- Extend PD to include proposed CM2 areas.
- Extend PD limits on Commercial Parking to CM2 uses.







Topics 10 -13

	Торіс	Issue/Comment	PSC Direction
	10	Request to amend selected sections of code regarding retaining walls (33.110.257); landscaping (33.248.020) and fences (33.248.020) to address livability concerns.	PSC Direction: No change to staff proposal.
	11	Objection to proposed application of transitional sites zoning standards for Residential properties adjacent to Campus Institutional zones (33.110.240.H).	PSC Direction: Reject staff amendment; retail original proposal to include CI zones.
12		Do not downzone anything.	PSC Direction: No change to staff proposal.
	13	Concerns about zoning changes at NE Sandy and NE 47 th that reduce development entitlements.	PSC Direction: No change to staff proposal; topic addressed in Map Refinement Project.

