

Scenic Resources Topics

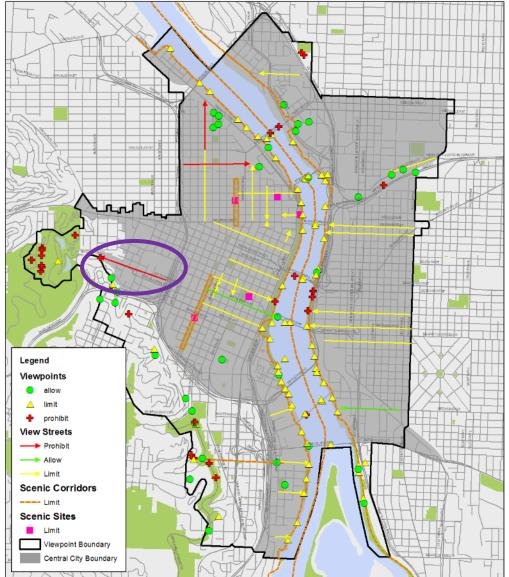
- 1. Memo items
 - Mapping Scenic Resources
 - Edits to 33.480, Scenic Resources
 - Edits to 33.430, Environmental Overlay Zones
- Discussion View of Vista Bridge from Jefferson Street



Overview



Background





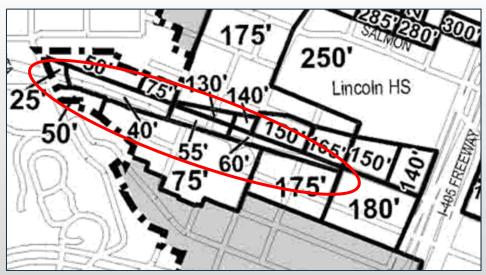


Proposed Draft

Existing Heights

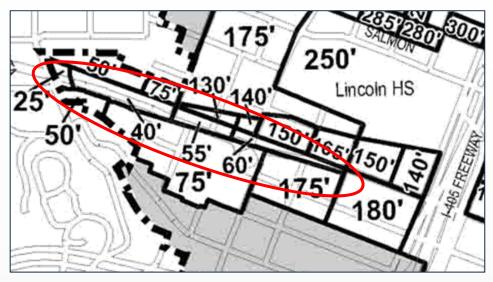


Proposed Draft Heights

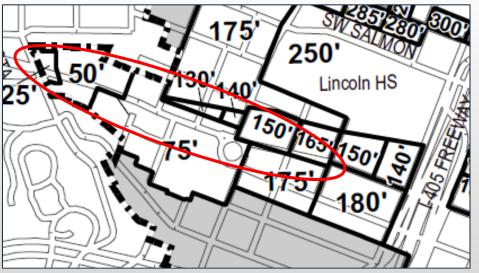


PSC Amendment

Proposed Draft Heights



PSC Amended Proposed Draft Heights



PSC Amendment





Existing: 45' - 30'

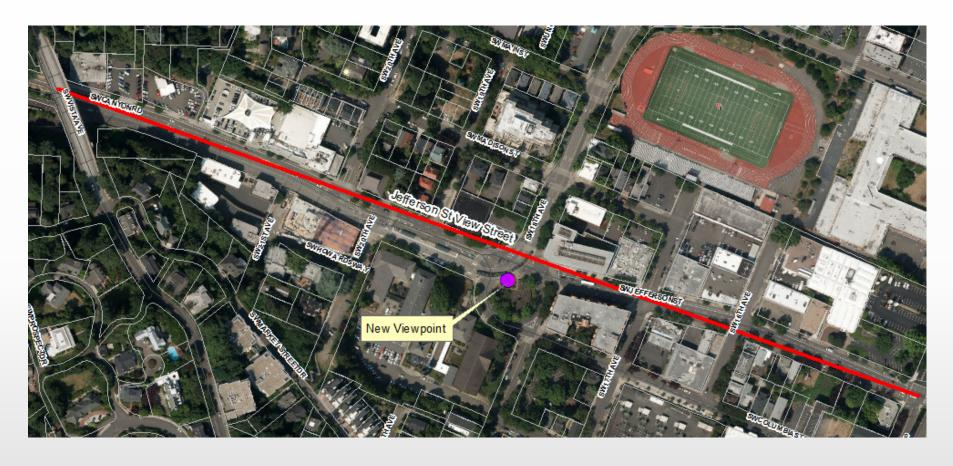


Proposed: 60' - 25'

Amended: 75' – 25' (as amended by PSC 9/27)



Collins Circle Viewpoint



Collins Circle Viewpoint

















































































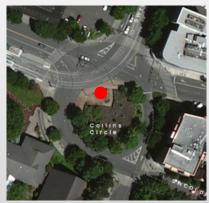




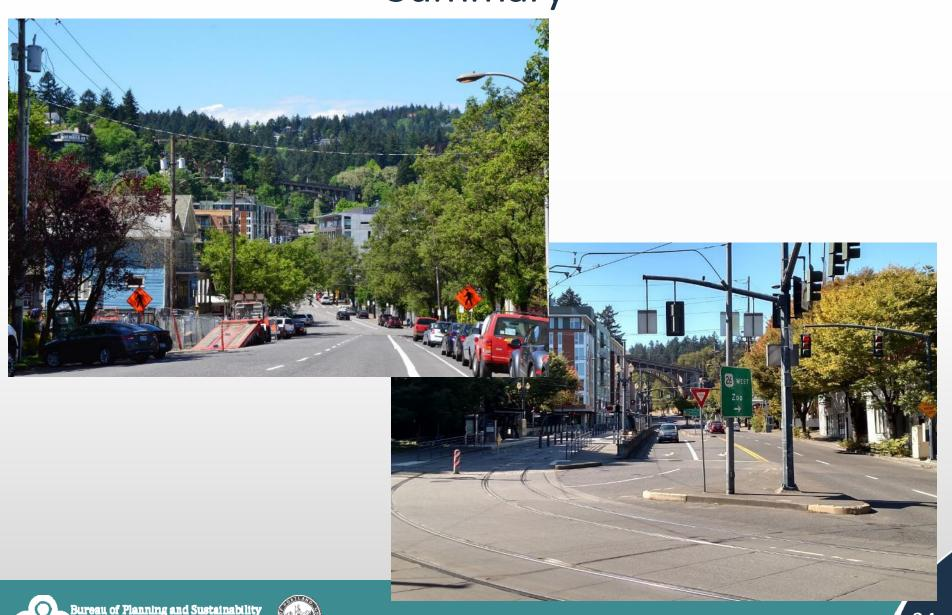








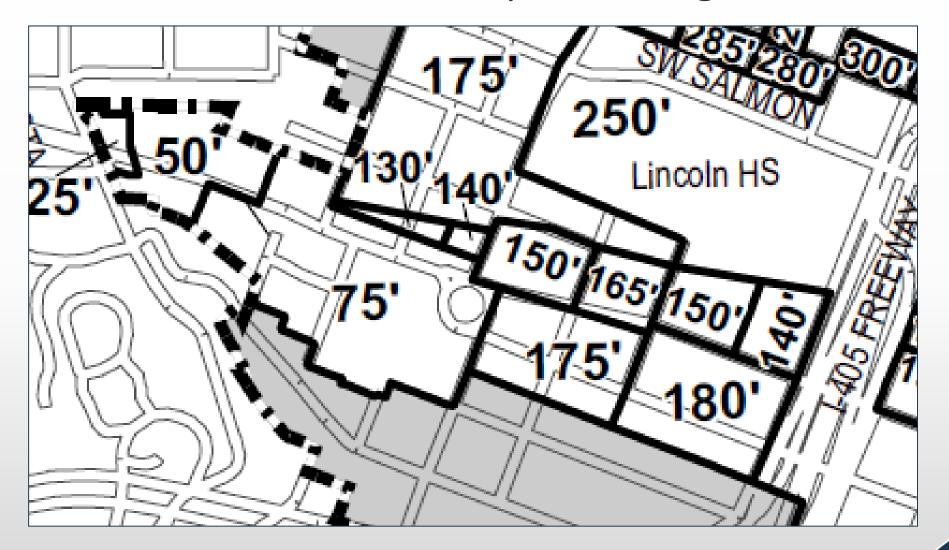
Summary



Buildable Lands Inventory



PSC Amended Proposed Heights



Existing Heights





Existing Heights



Existing: 45' - 30'





Proposed Draft Heights



Proposed: 60' – 25'

PSC Amended Proposed Draft



Amended: 75' - 25' (as amended by PSC 9/27)



Background

